CHAP 16 LAWS ( )12

# OFFICIAL COPY

### STATE OF NEW YORK

S. 6696

A. 9525

## SENATE - ASSEMBLY

March 11, 2012

		*		
			5 æ	
	ä.			er
		E 45		
547				
		.d D	455	
	ä			

s. 6696

3

7

9

10

11 12

13

14

17

A. 9525

## SENATE - ASSEMBLY

March 11, 2012

IN SENATE -- Introduced by Sen. NOZZOLIO -- read twice and ordered printed, and when printed to be committed to the Committee on Rules

IN ASSEMBLY -- Introduced by M. of A. McENENY -- read once and referred to the Committee on Governmental Operations

AN ACT to amend the state law, in relation to establishing assembly and senate districts; and to repeal article 8 of such law relating thereto

The People of the State of New York, represented in Senate and Assembly, do enact as follows:

Section 1. Article 8 of the state law is REPEALED and a new article 8 is added to read as follows:

#### ARTICLE 8

ASSEMBLY AND SENATE DISTRICTS OF THE STATE

TITLE I Assembly districts (§§ 120-122)

TITLE II Senate districts (§§ 123-125)

TITLE III Miscellaneous (§§ 126-128)

#### TITLE I

### ASSEMBLY DISTRICTS

Section 120. Number of members of the assembly.

121. Assembly districts.

122. Separability of assembly districts.

- § 120. Number of members of the assembly. The assembly shall consist of one hundred fifty members chosen from the districts described within and apportioned among the counties on the basis of the number of inhabitants of the state based on the Federal Census of two thousand ten, as adjusted pursuant to the provisions of part XX of chapter fifty-seven of the laws of two thousand ten.
- 19 § 121. Assembly districts. The assembly districts shall consist as 20 follows:
- 1. First district. In the county of Suffolk, that part of the town of Brookhaven bounded by a line described as follows: Beginning at the intersection of Edwards Avenue South and the Brookhaven/South Hampton town line, thence southwesterly along said line to a line extended easterly from the East Moriches census designated place to the

EXPLANATION--Matter in <u>italics</u> (underscored) is new; matter in brackets [ ] is old law to be omitted.

LBD15025-01-2



Brookhaven/South Hampton town line, thence westerly along said line extended to the line of East Moriches census designated place, thence southwesterly along said line to the East Moriches Center Moriches 3 census designated place line, thence southwesterly along the Center Moriches census designated place line to the shoreline of the Moriches Bay, thence southwesterly along said shoreline to the creek westerly of Fire Island National Sea Shore, thence northerly along said creek to 7 Mastic/Shirley census designated place line, thence northerly along said 8 line to the western line of the Fire Island National Seashore, thence 9 northwesterly along said line to a line extended northeasterly from 10 Aspen Road, thence southwesterly along said line to Old Church Road, 11 thence northwesterly along said road to Washington Avenue, thence south-12 westerly along said avenue to Laurel Street, thence southerly along said 13 street to Wilson Avenue, thence southwesterly along said avenue to the 14 Shirley census designated place line, thence southwesterly along said 15 line to President Road, thence westerly along said road to Channel Drive 16 East, thence southwesterly along said drive to Margin Drive, thence 17 southwesterly along said drive to Robinwood Drive, thence westerly along 18 said drive to Smith Road, thence northerly along said road to a line 19 extended southerly from Smith Road to the terminus of Smith Road, thence 20 northerly along said line extended to Smith Road, thence northerly along 21 Smith Road to the Long Island Railroad Tracks, thence northeasterly 22 along said railroad tracks to the Mastic census designated place line, 23 thence northeasterly along said line to Wood Avenue, thence northeaster-24 ly along said avenue to Madison Street, thence northerly along said 25 street to Bedford Avenue, thence northeasterly along said avenue to 26 Cumberland Street, thence southerly along said street to Wood Avenue, 27 thence northeasterly along said street to Robert Street, thence norther-28 along said street to Classon Avenue, thence easterly along said 29 avenue to Pershing Street, thence northerly along said street to the 30 Montauk Highway, thence easterly along said highway to Vernon Avenue, 31 thence northerly along said avenue to Athol Street, thence westerly 32 along said street to Midland Avenue, thence southerly along said avenue 33 to Montauk Highway, thence westerly along said highway to Fulton Avenue, 34 thence northerly along said avenue to a line extended southerly from the 35 Sunrise Highway to the terminus of Fulton Avenue, thence northerly along 36 said line extended to the Sunrise Highway, thence northeasterly along 37 said highway to a line extended southerly from North Bernstein Boule-38 vard, thence northerly along said line extended to North Bernstein 39 Boulevard, thence northerly along said boulevard to Papermill Road, 40 thence northwesterly along said road to a line extended easterly from 41 Russell Street, thence westerly along said line extended to Russell 42 Street, thence westerly along said street to a line extended northerly 43 from North Clinton Street, thence northerly along said line extended to 44 a l'ine extended westerly from Strawberry Patch Court, thence easterly 45 along said line extended to a point between Palace Court and Village 46 Circle West, thence along a line extended southerly from Jerusalem 47 Hollow Road to Jerusalem Hollow Road, thence northerly along said line 48 to Jerusalem Hollow Road, thence northeasterly along said road to Chap-49 man Boulevard, thence northerly along said boulevard to Hot Water 50 Street, thence northeasterly along said street to Captain Daniel Roe Highway, thence southeasterly along said highway to Hot Water Street, 52 thence easterly along said street to the Calverton/Manorville census 53 designated place line, thence northerly along said line to Topping Path 54 and a line extended southerly from the Long Island Expressway, thence 55 northerly along said line extended to the Long Island Expressway, thence 56



northeasterly along said expressway to South River Road, thence easterly along said road, thence southwesterly along said road to Edwards Avenue South, thence easterly along said avenue to the Brookhaven/Southampton town line, the point of beginning; Furthermore, in the county of Suffolk, the towns of East Hampton, the Poospatuck Reservation, Shelter Island, and South Hampton.

3

5 6

Second district. In the county of Suffolk, the towns of Southold, 7 8 Riverhead, and that part of the town of Brookhaven bounded by a line described as follows: Beginning at a point where the Long Island Sound 9 shoreline intersects the Brookhaven/Riverhead town line, thence south-10 easterly along said line to the Brookhaven/Southampton town line, thence 11 southerly along said line to Edwards Avenue South, thence westerly along 12 said avenue to South River Road, thence northerly along said road to 13 abandoned portion of South River Road, thence northwesterly along said 14 road to the Long Island Expressway Exit, thence southerly along said 15 exit to a line extended northerly from Toppings Path, thence southerly 16 17 along said line extended to Toppings Path, thence southerly along said path to Calverton/Manorville CDP line, thence southerly along said line 18 to Hot Water Street, thence westerly along said street to Captain Daniel 19 20 Roe Highway, thence northwesterly along said highway to Hot Water Street, thence southwesterly along said street to Chapman Boulevard, 21 22 thence southerly along said boulevard to Jerusalem Hollow Road, thence southwesterly along said road to a line extended northeasterly from 23 Jerusalem Hollow Road to Jerusalem Hollow Road, thence southwesterly 24 25 along said line extended to Jerusalem Hollow Road, thence southwesterly along said road to a line extended northerly to Jerusalem Hollow Road 26 between Palace Court and Village Circle West from a line extended 27 28 westerly from Strawberry Patch Circle, thence southerly along said line 29 extended to said line extended westerly from Strawberry Patch Court, thence westerly along said line extended to a line extended northerly 30 31 from North Clinton Street, thence southerly along said line extended to Russell Street, thence easterly along said street to a line extended 32 westerly from Papermill Road to the end of Russell Street, thence easterly along said line extended to Papermill Road, thence southerly along 34 35 said road to North Burnstein Boulevard, thence southerly along said 36 boulevard to a point on a line extended northerly from the Sunrise High-37 way to the end of North Burnstein Boulevard, thence southerly along said line extended to the Sunrise Highway, thence westerly along said highway 38 39 to Masic/Manorville CDP line, thence northwesterly along said line to 40 North Titmus Drive, thence southerly along said drive to Campbell Drive, thence westerly along said drive to Aberdeen Drive, thence southerly 41 42 along said drive to the end of the Brookhaven Airport northeast border, thence northwesterly along said border to a line extending southerly 43 44 from Girad Drive, thence northerly along said line extended to Girad Drive, thence northerly along said drive to Campbell Drive, thence 45 46 westerly along said drive, thence northerly along said drive to 47 Yaphank-Middle Island Road, thence westerly along said road to a line extended southerly from Sleepy Hollow Drive, thence northerly along said 48 49 line extended to Vita Drive, thence easterly along said drive to Manorville/Shirley CDP line, thence northerly along said line to Carlton 50 51 Drive East, thence southwesterly along said drive to a line extended 52 northeasterly from the unnamed local road, thence northeasterly along 53 said road to the Ramsey Road traffic circle, thence northeasterly along 54 said circle to Upton Road, thence northeasterly along said road to a 55 line extended southwesterly from Upton Road, thence northeasterly along said line extended to Long Island Expressway Ramp, thence easterly along



48

49

51

52

53

54

said ramp to Ridge/Shirley CDP line, thence southwesterly along said line to Upton Road, thence northerly along said road to Princeton Avenue, thence westerly along said avenue to Longwood Road, thence westerly along said road to Smith Road, thence northerly along said road to Eagle Drive, thence easterly along said drive to Peconic Road, thence 5 northerly along said road to Wildwood Road, thence southeasterly along said road to Giant Oak Road, thence northerly along said road to Medford 7 Road, thence northeasterly along said road to Ruth Lane, thence northeasterly along said lane to Middle Country Road, thence southwes-9 terly along said road to Ridge Road, thence northerly along said road to 10 Whiskey Road, thence southwesterly along said road to Rocky Point-Ya-11 phank Road, thence southerly along said road to Andrews Drive, thence 12 westerly along said drive to Miller Place-Yaphank Road, thence southerly 13 along said road to Rocky Point Road, thence southerly along said road to 14 Middle Island Road, thence southwesterly along said road to Middle Coun-15 try Road, thence westerly along said road to Sweezy Lane, thence north-16 erly along said lane to Devon Lane, thence southwesterly along said lane 17 to Wellington Avenue, thence northerly along said avenue to Northfield 18 Road, thence westerly along said road to a line extending easterly from 19 Forest Lane, thence westerly along said line extended to Forest Lane, 20 thence northerly along said lane to Thomas Street, thence westerly along 21 said street to Alaska Court, thence westerly along said court to America 22 Avenue, thence northerly along said avenue to Mel Drive, thence westerly 23 along said drive to Mt Sinai-Coram Road, thence northerly along said 24 road to Canal Road, thence northwesterly along said road to Salisbury 25 Run, thence northerly along Salisbury Run to Sevilla Walk, thence north-26 erly along said walk to Granada Circle, thence westerly along said 27 circle to York Drive, thence northerly along said drive to Chelsea Drive, thence westerly along said drive to Gardenia Road, thence 29 northwesterly along said road to Falmouth Drive, thence northeasterly 30 along said drive to Ivy Covered Way, thence northeasterly along said way 31 to Chelsea Drive, thence northwesterly along said drive to Plymouth Avenue, thence northeasterly along said avenue to Mount Sinai-Coram 33 Road, thence northwesterly along said road to Patchogue-Mt. Sinai Road, 34 thence northwesterly along said road to Nesconset Highway, thence south-35 westerly along said highway to Hallock Avenue, thence westerly along 36 said avenue to Crystal Brook Hollow Road, thence northerly along said 37 road to North Country Road, thence easterly along said road to Crystal 38 Brook Hollow Road, thence northerly along said road to Old Post Road 39 East, thence westerly along said road to Cliff Road, thence northerly 40 along said road to Crooked Oak Road, thence northerly along said road to 41 Cliff Road, thence northerly along said road to a line extending south-42 erly from the Long Island Sound shoreline, thence northerly along said 43 line extended to the Long Island Sound shoreline, thence easterly along 44 said shoreline to the Brookhaven/Riverhead town line, the point of 45 46 beginning. 47

3. Third district. In the county of Suffolk, the part of the town of Brookhaven bounded by a line described as follows: Beginning at a point where Whiskey Road and Ridge Road intersect, thence southeasterly along Ridge Road to Middle Country Road, thence northeasterly along said road to Ruth Lane, thence southeasterly along said lane to Medford Road, thence southwesterly along said road to Giants Oak Road, thence southwesterly along said road to Millwood Road, thence northwesterly along said road to Peconic Road, thence southerly along said road to Eagle Drive, thence westerly along said drive to Smith Road, thence southwesterly along said road to Longwood Road, thence southeasterly along said



1 road to Upton Road, thence southeasterly along said road to the Shirley Census Designated Place line, thence northeasterly along said line to a line extended northerly from Roned Road, thence southerly along said 3 line extended to the Long Island Expressway, thence southwesterly along 4 said expressway to Upton Road, thence southerly along said road to Ramsey Road, thence southeasterly along said road to William Floyd Park-6 way, thence southwesterly along said parkway to Upton Road, thence 7 southerly along said road to a line extended southwesterly from the end of Carlton Drive East, thence northeasterly along said line extended to 9 Carlton Drive East, thence northeasterly along said 10 11 Manorville/Shirley Census Designated Place line, thence southerly along said line to Vita Drive, thence westerly along said drive to a line 12 extended southerly from Sleepy Hollow Drive to Broadway, thence souther-13 ly along said line extended to Broadway, thence southeasterly along 14 15 Broadway to Campbell Drive, thence southeasterly along said drive to Girard Drive, thence southerly along said drive to a line extended 17 northwesterly from Aberdeen Drive, thence easterly along said line 18 extended to a line extended southerly from Campbell Drive, thence northerly along said line extended to Campbell Drive, thence easterly along 19 20 said drive to North Titmus Drive, thence northerly along said drive to Manorville/Mastic Census Designated Place line, thence easterly along 21 said line to Sunrise Highway, thence southwesterly along said highway to 22 23 a line extended northerly from Fulton Avenue, thence southerly along 24 said line extended to Fulton Avenue, thence southerly along said avenue 25 to County Road 80, thence northeasterly along said road to Midland Avenue, thence northwesterly along said avenue to Athol Street, thence 26 27 northeasterly along said street to Vernon Avenue, thence southeasterly 28 along said avenue to County Road 80, thence southwesterly along said 29 road to Pershing Street, thence southerly along said street to Classon 30 Avenue, thence southwesterly along said avenue to Roberts Street, thence southerly along said street to Wood Avenue, thence southwesterly along said avenue to Cumberland Street, thence northwesterly along said street 32 33 to Bedford Avenue, thence southwesterly along said avenue to Madison Avenue, thence southeasterly along said avenue to Wood Avenue, thence 34 35 southwesterly along said avenue to Garden Place, thence southeasterly along said place to a line extended northerly from the Long Island Rail-36 road tracks, thence southerly along said line extended to the tracks, 37 38 thence southwesterly along said tracks to Smith Road, thence southwesterly along said road to Robinwood Drive, thence northeasterly along 39 40 said drive to Margin Drive East, thence northeasterly along said drive 41 to Chanel Drive East, thence easterly along said drive to Floyd Road 42 South, thence northwesterly along said road to President Road, thence 43 easterly along said road to Mastic Road, thence northeasterly along said 44 road to Wilson Avenue, thence northeasterly along said avenue to Laurel 45 Street, thence northerly along said street to Washington Avenue, thence northeasterly along said avenue to Mastic Beach Road, thence northwes-46 47 terly along said road to Washington Avenue, thence northeasterly along 48 said avenue to Old Church Drive, thence southeasterly along said drive 49 to a line extended southwesterly from Odell's Creek, thence northeasterly along said line extended to Odell's Creek, thence southeasterly along 50 51 said creek to a line extended northwesterly from the mid point of Narrow 52 Bay, thence southeasterly along said line extended to a point on a line 53 extended southerly paralleling the shoreline, thence easterly along said 54 line extended to the southernmost intersection of the Mastic Beach 55 Census Designated Place line and the Center Moriches Census Designated Place line, thence northeasterly along the Center Moriches Census Desig-



nated Place line to East Moriches Census Designated Place line, thence northeasterly along said line to a line extended westerly from the Brookhaven/Southampton town line, thence easterly along said line 3 extended to the Brookhaven/Southampton town line, thence southerly along said line to the Suffolk County line, thence southwesterly along said line to a line extended southeasterly from the southern most inter-6 section of the Shirley Census Designated Place line and Brookhaven 7 Census Designated Place line, thence northwesterly along said line extended to Brookhaven Census Designated Place line, thence southwester-9 ly along said line to Bellport Census Designated Place line, thence 10 southwesterly along said line to East Patchogue Census Designated Place line, thence northwesterly along said line to Roe Avenue, thence north-12 erly along said avenue to Skyhaven Drive, thence westerly along said 13 drive to Moor Lane, thence northwesterly along said lane to Pine Neck 14 Avenue, thence northeasterly along said avenue to Elm Street, thence westerly along said street to Chapel Avenue, thence northeasterly along 16 said avenue to a line extended southwesterly from Chapel Avenue, thence 17 northeasterly along said line extended to Chapel Avenue, thence northeasterly along said avenue to South Country Road, thence northwesterly along said road to Montauk Highway, thence westerly along said 20 highway to Phyllis Drive, thence northerly along said drive to Swan Lake 21 Drive, thence northeasterly along said drive to Lillian Place, thence westerly along said place to Schoenfield Boulevard, thence northerly 23 along said boulevard to Washington Place, thence westerly along said 24 place to Phyllis Drive, thence northerly along said drive to Franklin 25 Street, thence westerly along said street to Harris Avenue, thence northerly along said avenue to a line extended southerly from Sunrise 27 Highway Service Road, thence northerly along said line extended to Sunrise Highway Service Road, thence easterly along said road to a line 29 extended southerly from Phyllis Drive, thence northerly along said line extended to Phyllis Drive, thence northerly along said drive to a line 31 extended northeasterly from Clark Street, thence southwesterly along said line extended to Clark Street, thence southwesterly along said 33 street to Medford Avenue, thence southerly along said avenue to Lincoln 34 Road, thence southwesterly along said road to a line extended easterly 35 from County Road 83, thence westerly along said line extended to County 36 Road 83, thence southerly along said road to a line extended easterly from Access Road, thence westerly along said line extended to Access 38 Road, thence westerly along said road to Old North Ocean Avenue, thence 39 northwesterly along said avenue to Glendale Street, thence westerly 40 along said street to a line extended southwesterly from Old North Ocean Avenue, thence northeasterly along said line extended to Old North Ocean 42 Avenue, thence northeasterly along said avenue to Newman Street, thence 43 southwesterly along said street to Walter Avenue, thence northerly along 44 said avenue to Ohls Street, thence southwesterly along said street to a 45 line extended southeasterly from County Road 99, thence northwesterly 46 along said line extended to County Road 99, thence westerly along said 47 road to West Woodside Avenue, thence southwesterly along said avenue to 48 Mill Street, thence northerly along said street to a line extended 49 southerly from 9th Avenue, thence northerly along said line extended to 50 9th Avenue, thence northerly along said avenue to Fairview Avenue, thence easterly along said avenue to 8th Avenue, thence northerly along said avenue to a line extended southerly from Masonic Avenue, thence 53 northerly along said line extended to Masonic Avenue, thence westerly 54 along said avenue to a line extended southeasterly from 10th Avenue, thence northwesterly along said line extended to 10th Avenue, thence



northerly along said avenue to Ridgewood Avenue, thence southwesterly along said avenue to a line extended northerly from 12th Avenue, thence northerly along said line extended to a line extended southeasterly from 3 Summerfield Drive, thence northwesterly along said line extended to Summerfield Drive, thence southwesterly along said drive to Blue Point 5 Road, thence northerly along said road to Express Drive North, thence 6 northeasterly along said drive to Woodycrest Drive, thence northwesterly 7 along said drive to Pineaire Avenue, thence southwesterly along said 8 avenue to Woodmont Place, thence northwesterly along said place to Coun-9 ty Road 16, thence northwesterly along said road to Blue Point Road, 10 thence northeasterly along said road to Ridgewood Avenue, thence 11 northeasterly along said avenue to Fox Hill Place, thence northerly 12 along said place to Roosevelt Avenue, thence northerly along said avenue 13 to Hall Street, thence easterly along said street to Cleveland Avenue, 14 thence northerly along said avenue to Mooney Pond Road, thence 15 northeasterly along said road to Daisy Place, thence northwesterly along 16 said place to Sunset Avenue, thence southwesterly along said avenue to 17 Blue Point Road, thence northwesterly along said road to Middle Country 18 Road, thence northeasterly along said road to unnamed street, thence 19 northerly along said street to a line extended westerly from Buchanan 20 Avenue, thence easterly along said line extended to Buchanan Avenue, 21 thence easterly along said avenue to Cleveland Avenue, thence southerly 22 along said avenue to a line extended northerly from Middle Country Road, 23 thence southerly along said line extended to Middle Country Road, thence 24 easterly along said road to a line extended northwesterly from a point 25 between Middle Country Road and Mooney Pond Road, thence southwesterly 26 along said line extended to a line extended westerly from Pauls Path 27 Mooney Pond Road, thence easterly along said line extended to Pauls Path 28 Mooney Pond Road, thence northerly along said road to Middle Country 29 Road, thence easterly along said road to Route 112, thence southerly 30 along said route to Medford Avenue, thence southerly along said avenue 31 32 to Coram/Medford Census Designated Place line, thence northeasterly along said line to the Gordon Heights Census Designated Place line, 33 thence easterly along said line to the Middle Island Census Designated 34 Place line, thence northerly along said line to Barbara Lane, thence 35 southwesterly along said lane to Hawkins Avenue, thence northerly along 36 said avenue to Seymour Lane, thence southwesterly along said lane to 37 Gray Avenue, thence northwesterly along said avenue to Adams Lane, 38 thence westerly along said lane to Sweezey Lane, thence northerly along 39 said lane to Daniel Lane, thence northeasterly along said lane to a line 40 extended southwesterly from Sweezey Drive, thence northeasterly along 41 said line extended to Sweezey Drive, thence northwesterly along said 42 43 drive to Middle Country Road, thence northeasterly along said road to Middle Island Road, thence northeasterly along said road to County Road 44 21, thence northerly along said road to Middle Island Census Designated 45 Place line, thence easterly along said line to Whiskey Road, thence 46 northeasterly along said road to Ridge Road, the point of beginning. 47 4. Fourth district. In the county of Suffolk, that part of the town of 48 Brookhaven bounded by a line described as follows: Starting at the point 49 where Millbrook Drive meets the Smithtown/Brookhaven town lines, thence 50 easterly along said drive to Millstream Lane, thence northerly along 51 52 said lane to Malvern Lane, thence easterly along said lane to Middle Lane, thence easterly along said lane to Hallock Road, thence northerly 53 along said road to Orbit Drive, thence easterly along said drive to 54 Olympia Lane, thence southerly along said lane to Onyx Drive, thence 55



easterly along said drive to Orbit Drive, thence southerly along said

drive to Strathmore Gate Drive, thence southeasterly along said drive to 1 a line extended westerly from Stony Brook Road, thence easterly along 2 said line to Stony Brook Road, thence southeasterly along said road to Nesconset Highway, thence northeasterly along said highway to Nicolls 4 Road, thence easterly along said road to Province Road, thence northerly 5 along said road to Bette Ann Drive, thence easterly along said drive to 6 Fairway Drive, thence southerly along said drive to Nicolls Road, thence 7 southeasterly along said road to Middle Country Road, thence northeast-8 erly along said road to Smithtown Polk Boulevard, thence northerly along 9 said boulevard to Bellrose Avenue, thence easterly along said avenue to 10 Selden Boulevard, thence southerly along said boulevard to King Avenue, 11 thence easterly along said avenue to Imperial Drive, thence northerly 12 along said drive to Corvair Lane, thence northeasterly along said lane 13 to Boyle Road, thence northerly along said road to Alma Avenue, thence 14 easterly along said avenue to Magnolia Drive, thence southerly along 15 said drive to Pine Street, thence easterly along said street to Dare 16 Road, thence southerly along said road to Middle Country Road, thence 17 easterly along said road to Arthur Avenue, thence northerly to a line 18 extended westerly from Garfield Avenue, thence easterly along said line 19 to Garfield Avenue, thence southerly along said avenue to Middle Country 20 Road, thence easterly along said road to a line extended northerly from 21 a point midway between Theodore Drive and Pauls Path/Mooney Pond Road, 22 thence southerly along said line to a line extended westerly from 23 Path/Mooney Pond Road, thence easterly along said line to Pauls 24 Path/Mooney Pond Road, thence northerly along said road to Middle Coun-25 try Road, thence easterly along said road to a line extended northerly 26 from a point between Planters Avenue and Port Jefferson Patchogue Road, 27 thence southerly along said line to a line extended westerly from Port Jefferson Patchogue Road, thence easterly along said line to Port 29 Jefferson Patchogue Road, thence southeasterly along said road to Granny 30 Road, thence easterly along said road to West Bartlett Road, thence 31 northerly along said road to Barbara Lane, thence southwesterly along 32 said lane to Hawkins Avenue, thence northwesterly along said avenue to 33 Seymour Lane, thence northwesterly along said lane to Gray Avenue, 34 thence northwesterly along said avenue to Adams Lane, thence northwes-35 terly along said lane to Swezey Lane, thence northeasterly along said 36 lane to Daniel Lane, thence easterly along said lane to a line extended 37 easterly to Swezey Drive, thence northerly along said drive to Middle 38 Country Road, thence southwesterly along said road to Swezey Lane, 39 thence northerly along said lane to Devon Lane, thence southwesterly 40 along said lane to Wellington Road, thence northwesterly along said road 41 to Northfield Road, thence southwesterly along said road to Forest Lane, 42 thence northwesterly along said lane to Thomas Street, thence southwes-43 terly along said street to Alaska Court, thence westerly along said 44 court to American Avenue, thence northerly along said avenue to Mel 45 Drive, thence westerly along said drive to Mount Sinai Coram Road, 46 thence northerly along said road to Canal Road, thence northerly along 47 said road to Salisbury Run, thence northerly along said run to Sevila 48 Walk, thence northerly along said walk to Granada Circle, thence north-49 erly along said circle to York Drive, thence northerly along said drive 50 to Chelsea Drive, thence westerly along said drive to Gardenia Road, 51 thence northwesterly along said road to Falmouth Drive, thence 52 northeasterly along said drive to Ivy Covered Way, thence northeasterly 53 along said way to Chelsea Drive, thence northwesterly along said drive 54 to Plymouth Avenue, thence northeasterly along said avenue to Mount Sinai Coram Road, thence northwesterly along said road to Patchogue-



5

78

9

10

11

12

13

15

16 17

18

19

20

21

22

23

24 25

26 27

28

29

30

31 32

33

34

35

36

37 38

39

40

41 42

43

44

45

46

47

48 49

50

51

52

53

54 55

56

Mount Sinai Road, thence northerly along said road to Route 25-A, thence westerly along said highway to Hallock Avenue, thence northwesterly along said avenue to Crystal Brook Hollow Road, thence northerly along said road to North Country Road, thence easterly along said road to Crystal Brook Hollow Road, thence northerly along said road to Old Post Road East, thence westerly along said road to Lookout Ridge Drive, thence northerly along said drive to Laurel Crescent, thence easterly along said crescent to Rockledge Path, thence northerly along said path to Timberline Circle, thence westerly along said circle to Lookout Ridge Drive, thence northerly along said drive to Oakwood Road, thence easterly along said road to Crystal Brook Hollow Road, thence northeasterly along said road to Winston Drive, thence northwesterly along said drive to Leeward Drive, thence northerly along said drive to Village Beach Road, thence northerly along said road to the shoreline of the Long Island Sound, thence easterly along said shoreline to Brookhaven/Riverhead town line, thence northerly along said town line to the Suffolk county line, thence westerly along said county line to the Smithtown/Brookhaven town line, thence southerly along said line to Millbrook Drive the point of beginning.

5. Fifth district. In the county of Suffolk, that part of the town of Brookhaven bounded by a line described as follows: Beginning at a point where the Brookhaven/Islip town line intersects Lake Ronkonkoma, thence northerly along said town line to Millbrook Drive, thence easterly along said drive to Millstream Lane, thence northerly along said lane to Malvern Lane, thence easterly along said lane to Middle Lane, thence easterly along said lane to Hallock Road, thence northerly along said road to Orbit Drive, thence easterly along said drive to Olympia Lane, thence southerly along said lane to Onyx Drive, thence northeasterly along said drive to Orbit Drive, thence southerly along said drive to a line extended northerly from Strathmore Gate Drive, thence southerly along said line extended to Strathmore Gate Drive, thence northeasterly along said drive to a line extended northwesterly from Stony Brook Road to said drive, thence southeasterly along said line to Stony Brook Road, thence southeasterly along said road to Nesconset Highway, thence northeasterly along said highway to Nicolls Road, thence southeasterly along said road to Providence Drive, thence northwesterly along said drive to Bette Ann Drive; thence easterly along said drive to Fairway Drive, thence southerly along said drive to Nicolls Road, thence easterly along said road to Middle Country Road, thence northeasterly along said road to Smithtown Polk Boulevard, thence northerly along said boulevard to a line extended westerly from Bellrose Avenue, thence easterly along said line to Bellrose Avenue, thence easterly along said avenue to Selden Boulevard, thence southerly along said boulevard to King Avenue, thence easterly along said avenue to Imperial Drive, thence northerly along said drive to Corvair Lane, thence northeasterly along said lane to Boyle Road, thence northerly along said road to Alma Avenue, thence easterly along said avenue to Magnolia Drive, thence southerly along said drive to Pine Street, thence easterly along said street to Dare Road, thence southerly along said road to Middle Country Road, thence easterly along said road to Blue Point Road, thence southerly along said road to Sunset Avenue, thence easterly along said avenue to Daisy Place, thence southerly along said place to Mooney Pond Road, thence southwesterly along said road to Cleveland Avenue, thence southerly along said avenue to Hall Street, thence westerly along said street to Roosevelt Avenue, thence southerly along said avenue to Fox Hill Place, thence southerly along said place to Ridgewood Avenue, thence



westerly along said avenue to Blue Point Road, thence southwesterly along said road to Horseblock Road, thence southeasterly along said road 2 to Woodmont Place, thence southerly along said place to Pineaire Avenue, 3 thence easterly along said avenue to Woodycrest Drive, thence southerly along said drive to Expressway Drive North, thence westerly along said 5 drive to Blue Point Road, thence southerly along said road to Long 6 Island Avenue, thence southwesterly along said avenue to Blue Point 7 Road, thence southwesterly along said road to Forest Grove Drive, thence 8 easterly along said drive to the point where it intersects Hickory Hill 9 Drive, thence easterly from said point to a line extended northwesterly 10 from 12th Avenue to said point, thence southeasterly along said line 11 extended to 12th Avenue, thence southerly along said avenue to Ridgewood 12 Avenue, thence easterly along said avenue to 10th Avenue, thence south-13 14 erly along said avenue to a point where it meets an unknown stream, thence southeasterly along said stream to Masonic Avenue, thence easter-15 ly along said avenue to a line extended northerly from 8th Avenue, 16 thence southerly along said line extended to 8th Avenue, thence souther-17 ly along said avenue to Fairview Avenue, thence westerly along said 18 19 avenue to 9th Avenue, thence southerly to a line extended northerly from Mill Street, thence southerly along said line extended to Mill Street, 20 thence southerly along said street to West Woodside Avenue, thence east-21 erly along said avenue to the Patchogue River, thence southerly along 22 said river to Ohls Street, thence easterly along said street to Walter 23 24 Avenue, thence southerly along said avenue to Newman Street, thence easterly along said street to Old North Ocean Avenue, thence southwes-25 terly along said avenue to a line extended northeasterly from Canaan 26 Drive, thence southwesterly along said line extended to Canaan Drive, 27 thence southwesterly to Glendale Street, thence easterly along said 28 street to Old North Ocean Avenue, thence southerly along said avenue to 29 Sunrise Highway North Service Road, thence easterly along said road to 30 North Ocean Avenue, thence southerly along said avenue to Sunrise High-31 thence westerly along said highway to the town line of 32 Brookhaven/Islip, thence northwesterly along said town line to the point 33 of beginning; and that portion of the town of Islip bounded by a line 34 described as follows: beginning at the point where the Brookhaven/Islip 35 town line intersects Sunrise Highway, thence southwesterly along said 36 highway to Sequoia Way, - thence northerly along said line to a line 37 extended westerly from Church Street, thence easterly along said line to 38 39 Church Street, thence westerly along said street to Coates Avenue, 40 thence northerly along said avenue to Vicksburg Drive, thence westerly along said drive to Gettysburg Drive, thence southerly along said drive 41 to Church Street, thence westerly along said street to Lincoln Avenue, 42 thence northerly along said avenue to Veterans Highway, thence westerly 43 44 along said highway to Windsor Place, thence northwesterly along said place to a line extended southeasterly from Long Island Railroad Tracks, 45 46 thence northwesterly along said line to Long Island Railroad Tracks, thence northeasterly along said tracks to a line extended southerly from 47 Ehrhardt Way, thence northerly along said line to Ehrhardt Way, thence 48 northerly along said way to Old Nichols Road, thence northeasterly along 49 said road to Long Island Expressway Service Road, thence easterly along 50 said service road to the Islandia Village/Ronkonkoma Village line, 51 thence northwesterly along said village line to Wainwright Street, 52 53 thence easterly along said street to Terry Road, thence southeasterly along said road to Vanderbilt Avenue, thence northerly along said avenue to Shelter Road, thence easterly along said road to Edgewood Avenue, 55 thence northerly along said avenue to Long Island Motor Parkway, thence 56



1

2

5

7

8

9

10

11

12

13

14

15

16

17

18

19

20

21

22

23

24

25

26

27

28

29

30

31

32

33

34

35

36

37

38

39

40

41

42

43

44

45

46

47

48

49

50

51

52

53

54

55

easterly along said parkway to Parkway Boulevard, thence northerly along said boulevard to Cherokee Street, thence westerly along said street to Mohican Avenue, thence northerly along said avenue to North Ontario Street, thence easterly along said street to Canoe Place, thence northerly along said place to Richmond Boulevard, thence southwesterly along said boulevard to Mohican Avenue, thence southerly along said avenue to Pawnee Street, thence westerly along said street to Richmond Boulevard, thence westerly along said boulevard to Nichols Road, thence northeasterly along said road to a line extended southwesterly from the Smithtown/Islip town line, thence northeasterly along said line to said town line, thence easterly along said line to the Islip/Brookhaven town line, the point and place of beginning.

6. Sixth district. In the county of Suffolk, that part of the town of Islip bounded by a line described as follows: Beginning at a point where the Long Island Expressway meets Old Nichols Road, thence southwesterly along said road to Ehrhardt Way, thence southerly along said way to the Long Island Rail Road Tracks, thence southwesterly along said tracks to a line extended northwesterly from Windsor Place, thence southeasterly along said line to Windsor Place, thence southeasterly along said place to Connetquot Avenue, thence southwesterly along said avenue to a line extended southeasterly to the eastern boundary of Bohemia County Park, thence southerly along said boundary to a line extended easterly from Sportsmen Street to Connetquot Creek, thence easterly along said line to Connetquot Creek, thence southerly along said creek to a line extending easterly from Atlantic Street, thence westerly along said line to a line extending northeasterly from the intersection of Lowell Avenue and Sea Cliff Street, thence southwesterly along said line to Seacliff Street, thence westerly along said street to North Greenlawn Avenue, thence southerly along said avenue to a line extended northeasterly from the Touro College property line, thence southwesterly along said line to the Touro College property line, thence southerly along said line to the intersection of Valley Stream Street and Spur Drive North, thence northwesterly along said drive to Carleton Avenue, thence southerly along said avenue to Southern State Parkway, thence southwesterly along said parkway to a line extended northerly from Broadway, thence southerly along said line to Broadway, thence southerly along Broadway to a line extended northeasterly from Langdon Street to 42nd Street, thence southwesterly along said line to the intersection of Langdon Street and Commack Road, thence southeasterly along said road to Cumberland Street, thence westerly along said street to a line extended easterly from Orowoc Creek, thence westerly along said line to Orowoc Creek, thence southerly along said creek to Brook Street, thence westerly along said street to Saxon Avenue, thence southerly along said avenue to Sunrise Highway Service Road, thence southwesterly along said road to Saint Louis Avenue, thence northerly along said avenue to Oakwood Boulevard, thence southwesterly along said boulevard to Awixa Creek, thence southerly along said creek extended to Sunrise Highway North Service Road, thence southwesterly along said road to Brentwood Road, thence southerly along said road to Sunrise Highway, thence southwesterly along said highway to East Fifth Avenue, thence northwesterly along said avenue to Sunrise Highway Service Road, thence southwesterly along said road to a line extended southerly from Lombardy Boulevard, thence northerly along said line to Lombardy Boulevard, thence northwesterly along said boulevard to Garden Court, thence southwesterly along said court to Manatuck Boulevard, thence southeasterly along said boulevard to Montauk Drive, thence southwesterly along said drive to Pine Drive, thence northwester-



ly along said drive to Chenango Drive, thence northeasterly along said drive to Ackerson Boulevard, thence northwesterly along said boulevard 2 to Ontario Drive, thence northeasterly along said drive to Peters Boulevard, thence northwesterly along said boulevard to Chestnut Drive, 4 thence northeasterly along said drive to Potter Boulevard, thence northwesterly along said boulevard to Spur Drive South, thence southwesterly along said drive to a line extended southeasterly from Southern 7 State Parkway, thence northwesterly along said line to Southern State 8 Parkway, thence northeasterly along said parkway to Sagtikos Parkway, 9 thence westerly along said parkway to a line extended southwesterly from 10 Lincoln Boulevard, thence northeasterly along said line to Lincoln 11 Boulevard, thence northwesterly along said boulevard to Cedar Drive, 12 thence northeasterly along said drive to Baldwin Boulevard, thence 13 northwesterly along said boulevard to Hemlock Drive, thence northeaster-14 ly along said drive to Pine Acres Boulevard, thence northwesterly along 15 said boulevard to Elm Drive, thence northeasterly along said drive to 16 Central Boulevard, thence northwesterly along said boulevard to Benton 17 Place, then northeasterly along said place to Manatuck Boulevard, thence 18 northwesterly along said boulevard to Pine Aire Drive, thence southwes-19 terly along said drive to Sagtikos Parkway, thence northerly along said 20 parkway to Long Island Rail Road Tracks, thence northeasterly along said 21 tracks to a line extended southerly from Eisenhower Avenue, thence 22 northerly along said line to Emjay Boulevard, thence northwesterly along 23 said boulevard to a line extended southwesterly from McNair Street, 24 thence northeasterly along said line to Eisenhower Avenue, thence 25 northwesterly along said avenue to Saint Andrews Drive, thence easterly 26 along said drive to Crooked Hill Road, thence northwesterly along said 27 road to College Campus Road, thence northeasterly along said road to 28 Wicks Road, thence northwesterly along said road to Vanderbilt Motor 29 Parkway, thence easterly along said parkway to Old Willets Path, thence 30 southwesterly along said path to the Long Island Motor Parkway, thence 31 southeasterly along said parkway to Applegate Drive, thence northwester-32 ly along said drive to Bridge Road, thence easterly along said road to 33 Wheeler Road, thence northwesterly along said road to the Long Island 34 Expressway, thence easterly along said expressway to Lincoln Boulevard, 35 thence northerly along said boulevard to Long Island Expressway Service 36 Road North, thence easterly along said road to Gloria Boulevard, thence northerly along said boulevard to Betty Place, thence northeasterly 38 along said place to MacArthur Boulevard, thence northerly along said 39 boulevard to Veterans Memorial Highway, thence southeasterly along said 40 highway to Long Island Motor Parkway, thence southwesterly along said 41 parkway to Long Island Expressway, thence easterly along said expressway 42 to where the Long Island Expressway meets Old Nichols Road, the point of 43 44 beginning. 7. Seventh district. In the county of Suffolk, that part of the town 45 of Islip bounded by a line described as follows: Beginning at the point 46 where Robert Moses State Parkway intersects with the shoreline of the 47 Great South Bay, thence northeasterly along said shoreline to Thom 48 Canal, thence northwesterly along said canal to Commodore Drive, thence 49 westerly along said drive to Captains Way, thence northwesterly along 50. said way to West Montauk Highway, thence northeasterly along said high-51 way to Bradish Lane, thence northwesterly along said lane to Grace 52 Court, thence northeasterly along said court to Bayway Avenue, thence 53 northwesterly along said avenue to Woodland Drive, thence northeasterly 54 along said drive to West Lake Court, thence northwesterly along said 55 court to Orchard Drive, thence northeasterly along said drive to Lakview



A. 9525 13 S. 6696 Avenue West, thence northwesterly along said avenue to Lawerence Drive, thence northwesterly along said drive to North Windsor Avenue, thence northwesterly along said avenue to Penataquit Drive, thence easterly 3 along said drive to Pine Acres Boulevard, thence northerly along said boulevard to Mohawk Drive, thence easterly along said drive to Richland 5 Boulevard, thence northerly along said boulevard to Howells Road, thence 6 southeasterly along said road to Manatuck Boulevard, thence northerly 7 along said boulevard to Garden Court, thence easterly along said court 8 to Lombardy Boulevard, thence southerly along said boulevard to a line 9 extending northerly from Sunrise Highway North Service Road to said 10 boulevard, thence southerly along said line to said service road, thence 11 easterly along said service road to 5th Avenue, thence southerly along 12 said avenue to Sunrise Highway, thence northeasterly along said highway 13 to Brentwood Road, thence northerly along said road to the Sunrise High-14 way North Service Road, thence easterly along said service road to the 15 Bayshore CDP/Islip CDP line, thence northerly along said line to Oakwood 16 Boulevard, thence northeasterly along said boulevard to St. Louis 17 Avenue, thence southerly along said avenue to the Sunrise Highway North 18 Service Road, thence easterly along said service road to Saxon Avenue, 19 thence northerly along said avenue to Brook Street, thence easterly 20 along said street to a line extending southerly from the center of 21 Orowoc Creek, thence northerly along said line extended to said creek, 22 thence northerly along said creek to a line extending westerly from the 23 terminus of Cumberland Street to said creek, thence easterly along said 24 line extended to Cumberland Street, thence easterly along said street to 25 a line extended southwesterly from the intersection of 43rd Street and 26 Broadway, thence northeasterly along said line extended to Broadway, 27 thence northerly along Broadway to a line extended southerly from the 28 Southern State Parkway to Broadway, thence northerly along said line 29 extended to said parkway, thence easterly along said parkway to Carleton 30 Avenue, thence northerly along said avenue to Spur Drive North, thence 31 easterly along said drive to the Great North River/Central Islip CDP 32 border, thence northerly along said border to a line extending southwes-33 terly from Greenlawn Avenue midway between Sea Cliff Street and Rockaway Street, thence northeasterly along said line extended to Greenlawn 35 Avenue, thence northerly along said avenue to a line extending southwes-36 terly from the Bohemia/Central Islip CDP border, thence northeasterly 37 along said line extended to the Bohemia/Central Islip CDP border, thence northerly along said CDP border to a line extending easterly from the 39 intersection of Sportsman Street and Deer Path Road, thence westerly 40 along said line extended to Bohemia County Park border, thence northerly 41 along said border to Windsor Place, thence southeasterly along said 42 place to Veteran's Memorial Highway, thence southeasterly along said 43 highway to Lincoln Avenue, thence southerly along said avenue to Church 44 Street, thence easterly along said street to Gettysburg Drive, thence 45 northerly along said drive to Vicksburg Drive, thence northeasterly 46 along said drive to Coates Avenue, thence southerly along said avenue to 47 Church Street, thence easterly along said street to Barkley Drive, 48 thence southerly along said drive to Kings Road, thence southerly along 49 said road to the Sunrise Highway, thence easterly along said highway to 50 the Brookhaven/Islip Town border line, thence southwesterly along said 51 town line to the Suffolk county line, thence westerly along said county 52 line to the Babylon/Islip town border, thence northerly along said town 53



line to the Robert Moses State Parkway, thence northerly along said

parkway to the West Islip CDP border the point of beginning;

54

Furthermore, that part of the town of Brookhaven bounded by a line 1 described as follows: Beginning at a point where Sunrise Highway intersects the Brookhaven/Islip town line, thence easterly along said highway 3 to North Ocean Avenue, thence northerly along said avenue to a line extending westerly from the intersection of Jayne Avenue and Lincoln Road, thence easterly along said line to Lincoln Road, thence easterly 7 along said road to Medford Avenue, thence northerly along said avenue to Clark Street, thence easterly along said street to a line extended 8 southwesterly from the intersection of Swan View Drive and Phillis 9 Drive, thence northeasterly along said line extended to Phillis Drive, 10 thence southerly along said drive to Sunrise Highway South Service Road, 11 thence westerly along said service road to a line extended northerly 12 from Harrison Avenue, thence southerly along said line extended to 13 Harrison Avenue, thence southerly along said avenue to Franklin Street, 14 thence easterly along said street to Phyllis Drive, thence southerly 15 along said drive to Washington Place, thence easterly along said place 16 to Schoenfeld Boulevard, thence southerly along said boulevard to Lilli-17 an Place, thence easterly along said place to Swan Lake Drive, thence 18 southerly along said drive to Phyllis Drive, thence southerly along said 19 drive to Montauk Highway, thence easterly along said highway to South 20 Country Road, thence southeasterly along said road to Chapel Avenue, 21 thence southerly along said avenue to Elm Street, thence easterly along 22 23 said street to Pine Neck Avenue, thence southerly along said avenue to Moor Lane, thence southeasterly along said lane to Skyhaven Drive, 24 thence northeasterly along said drive to Roe Avenue, thence southerly 25 along said avenue to the Brookhaven/East Patchoque town/CDP line, thence 26 southwesterly along said line to the Bellport/Brookhaven village/town 27 line, thence northeasterly along said line to the Brookhaven/Brookhaven 28 town/CDP line, thence easterly along said line to a point where it 29 intersects with the Shirley CDP border and a line extending northerly 30 from the Suffolk County Line, thence southerly along said line extended 31 to said county line, thence westerly along said county line to a point 32 where it meets the Brookhaven/Islip town line, thence northeasterly 33 34 along said line to the intersection of Sunrise Highway, the point of 35 beginning.

8. Eighth district. In the county of Suffolk, the town of Smithtown 36 37 and that part of the town of Islip bounded by a line described as follows: Beginning at a point where the Smithtown/Islip town line inter-38 sects with Longhouse Lane and a line extended northeasterly from Mumford 39 Place, thence southwesterly along said line to a line extended 40 41 northeasterly from Nichols Road, thence southwesterly along said line to Nichols Road, thence southerly along said road to Richmond Boulevard, 42 43 thence easterly along said boulevard to Pawnee Street, thence easterly along said street to Mohican Avenue, thence northerly along said avenue 45 to Richmond Boulevard, thence easterly along said boulevard to Canoe Place, thence southerly along said place to a line extended northerly 46 from Seneca Street to Canoe Place, thence southerly along said line to 47 Seneca Street, thence westerly along said street to Mohican Avenue, 48 thence southerly along said avenue to North Ontario Street, thence 49 50 westerly along said street to a line extended northerly from Cherokee Street, thence southerly along said line to Cherokee Street, thence 51 easterly along said street to a line extending northerly from Motor 52 Parkway, thence southerly along said line to Motor Parkway, thence 53 westerly along said parkway to Edgewood Avenue, thence southerly along 54 said avenue to Shelter Road, thence westerly along said road to Vander-55 bilt Avenue, thence southerly along said avenue to Terry Road, thence



northwesterly along said road to Wainwright Street, thence westerly 1 along said street, to a line extended northerly from Express Drive North, thence southerly along said line to Express Drive North, thence 3 westerly along said drive to Old Nichols Road, thence southerly along said road to the Long Island Expressway, thence westerly along said 5 expressway to the Long Island Motor Parkway, thence northeasterly along said parkway to Veterans Memorial Highway, thence northwesterly along 7 said highway to McArthur Boulevard, thence southerly along said boule-8 vard to Betty Place, thence westerly along said place to Gloria Boule-9 vard, thence southerly along said boulevard to Express Drive North, 10 thence westerly along said drive to Lincoln Boulevard, thence southerly 11 along said boulevard to the Long Island Expressway, thence westerly 12 along said expressway to Wheeler Road, thence southerly along said road 13 to a line extended easterly from Bridge Road, thence westerly along said 14 line to Bridge Road, thence westerly along said road to Applegate Drive, 15 thence southerly along said drive to Motor Parkway, thence northwesterly 16 along said parkway to County Road 108/Old Willett's Path, thence 17 northeasterly along said path to the Islip/Smithtown town border, thence 18 easterly along said border to the point where the line intersects with 19 Power Drive, thence northeasterly along the Islip/Smithtown border to 20 21 Longhouse lane, the point of beginning. 22

23

24

25

26

27

29

30 31

33

34

35 36

37

38

39 40

41

42

44 45

46

47

48

49

51

52

53

54

9. Ninth district. In the county of Suffolk, that part of the town of Babylon bounded by a line described as follows: Beginning at the point where Straight Path meets Gordon Avenue, thence northeasterly along said avenue to Little East Neck Road North, thence northwesterly along said road to Phoenix Road, thence northeasterly along said road to Oregon Road, thence southeasterly along said road to Palm Place, thence northeasterly along said place to Nevada Road, thence southeasterly along said road to Westchester Avenue, thence northerly along said avenue to Fulton Street, thence easterly along said street to Lamont Place, thence southerly along said place to Lakeway Drive, thence easterly along said drive to Governor Avenue, thence southerly along said avenue to its end, thence from a line extended northerly from the Southern State Parkway, thence southerly along said line to the Southern State Parkway, thence northeasterly along said parkway to a line extended northerly from the western shore of Elda Lake, thence southerly along said line to a line extended northwesterly from Phelps Lane, thence southeasterly along said line to Phelps Lane, thence easterly along said lane to Pacific Street, thence southerly along said street to Peacock Lane, thence easterly along said lane to Deerpark Avenue, thence northeasterly along said avenue to Hunter Avenue, thence northeasterly along said avenue to Whittier Avenue, thence southeasterly along said avenue to Thoreau Road, thence northeasterly along said road to Emerson Avenue, thence northerly along said avenue to Hunter Avenue, thence easterly to the Babylon/West Islip town border, thence southerly along said town line to its intersection with the Robert Moses Causeway and a line extended northerly from the New York/New Jersey state border, thence southerly along said line extended to said border, thence westerly along said border to its intersection with the Suffolk/Nassau county border, thence northerly along said county line to the southern shoreline of Long Island, thence easterly along said shoreline to a line extended southerly from the intersection of Montauk Highway and Park Avenue, thence northerly along said line extended to the Lindenhurst Village / West Babylon CDP border, thence northerly along said border to the North Lindenhurst CDP / West Babylon CDP border, thence northwester1 ly along said border to Straight Path, thence northeasterly along said
2 path to Gordon Avenue, the point of beginning.

Furthermore, in the county of Suffolk, that part of the town of Islip 3 bounded by a line described as follows: Beginning at the intersection of 4 Hunter Avenue and the Islip / Babylon town border, thence southeasterly along said avenue to Higbie Lane, thence southwesterly along said lane 6 to Washington Avenue, thence southeasterly along said avenue to Dunwood-7 ie Avenue, thence southwesterly along said avenue to Jefferson Avenue, 8 thence southeasterly along said avenue to Udall Road, thence southwes-9 terly along said road to West 5th Street, thence easterly along said 10 street to Sunrise Highway North Service Road, thence northeasterly along 11 said road to a line extended southerly from Roosevelt Place, thence 12 southerly along said line to Sunrise Highway, thence northeasterly along 13 said highway to the Robert Moses Causeway interchange, thence southeast-14 erly along said interchange to the Robert Moses Causeway, thence 15 northeasterly along said causeway to Sunrise Highway, thence northeast-16 erly along said highway to a line extended northwesterly from Asharoken 17 Boulevard, thence southeasterly along said line extended to Sunrise 18 Highway South Service Road, thence northeasterly along said road to 19 Manatuck Boulevard, thence southeasterly along said boulevard to Howells 20 Road, thence northwesterly along said road to Richland Boulevard, thence 21 southeasterly along said boulevard to Mohawk Drive, thence westerly 22 along said drive to Pine Acres Boulevard, thence southeasterly along 23 said boulevard to Penataquit Drive, thence southwesterly along said 24 drive to Windsor Avenue, thence southeasterly along said avenue to 25 Lawrence Drive, thence southwesterly along said drive to Lakeview Avenue 26 West, thence southeasterly along said avenue to Orchard Drive, thence 27 southwesterly along said drive to West Lake Court, thence southeasterly 28 along said court to Woodland Drive, thence southwesterly along said 29 drive to Bayway Avenue, thence southeasterly along said avenue to Grace 30 Court, thence southwesterly along said court to Bradish Lane, thence 31 southeasterly along said lane to South Country Road/Montauk Highway, 32 thence southwesterly along said road to Captain's Way, thence southeast-33 erly along said way to Commodore Drive, thence northeasterly along said 34 drive to the western bank of the Thorn Canal, thence southeasterly along 35 said bank to a line extended southwesterly from the eastern bank of 36 Thorn Canal, thence northeasterly along said line to the eastern bank of 37 Thorn Canal, thence southeasterly along said bank to the shoreline, 38 thence southwesterly along said shoreline to the Robert Moses Causeway, 39 thence southeasterly along said causeway to its intersection with the 40 Islip / Babylon town line, thence northerly along said town line to its 41 intersection with Hunter Avenue, the point of beginning. 42

Furthermore, in the county of Nassau, that part of the town of Oyster Bay bounded by a line described as follows: Beginning at the intersection of Mill Road and the Nassau / Suffolk county border, thence southerly along said border to the New York / New Jersey State border, thence southeasterly along said border to the Hempstead / Oyster Bay town border, thence northerly along said town border to Merrick Road, thence easterly along said road to Lakeshore Boulevard, thence northeasterly along said boulevard to the Massapequa CDP / Massapequa Park Village border, thence westerly along said border to the northbound Sunrise Highway / Bethpage State Parkway interchange, thence from a line extended southwesterly from the end of 11th Avenue to the northbound Sunrise Highway / Bethpage State Parkway, thence northeasterly along said line to a line extended southwesterly from 10th Avenue to 11th Avenue, thence northeasterly along said line to 10th Avenue, thence

43

44

45

46

47

48

49 50

51

52

53

54

55



easterly along said avenue to Midwood Avenue, thence northeasterly along 1 2 said avenue to Orchard Street, thence southeasterly along said street to Intervale Avenue, thence southwesterly along said avenue to Matthew Street, thence southeasterly along said street to Crestwood Boulevard, 4 thence northeasterly along said boulevard to Orchard Street, thence 5 southeasterly along said street to Oakwood Avenue, thence southwesterly 6 along said avenue to Ludwig Place, thence southeasterly along said place 7 to a line extended northeasterly from the intersection of Copeland Place 8 9 and Oakwood Avenue, thence southwesterly along said line extended to a line extended northwesterly from the eastern treeline end of Copeland 10 Place, thence southeasterly along said line extended to Copeland Place, 11 thence easterly along said place to Lois Lane, thence southeasterly 12 along said lane to Carman Gate, thence easterly along said gate to 13 Carmans Road, thence northerly along said road to North Main Street, thence northwesterly along said street to Hazel Avenue, thence 15 northeasterly along said avenue to Arch Avenue, thence southeasterly 16 along said avenue to Nancy Drive, thence southeasterly along said drive 17 to Mill Road, thence easterly along said road to the Nassau / Suffolk 18 19 county line, the point of beginning. 20

21 22

23

24 25

26

27

28 29

30

31 32

33

34

35

37

38

39 40

41

42

43

44

45

46

47

48 49

50

51

52 53

55

10. Tenth district. In the county of Suffolk, that part of the town of Babylon bounded by a line described as follows: Beginning at a point Babylon/Huntington town border intersects with the Nassau/Suffolk county border, thence northeasterly along Babylon/Huntington town line to New Highway, thence southerly along said highway to railroad tracks, thence southwesterly along said tracks to Broad Hollow Road, thence southerly along said road to Great Neck Road, thence northwesterly along said road to the Nassau/Suffolk county border, thence northerly along said border to where Babylon/Huntington town line intersects with the Nassau/Suffolk county border, the point of beginning; and that portion of the town of Huntington bounded by a line described as follows: Beginning at the northernmost point where the Lloyd Harbor Village/ Huntington town borders intersect, thence southerly along said border to the intersection of the Lloyd Harbor Village /Huntington Bay Village borders, thence northeasterly along Huntington Bay Village border, thence southwesterly along said border to East Shore Road, thence southeasterly along said road to Anchorage Lane, thence Westerly thence southerly along said lane to New York Avenue, thence southerly along said avenue to County Road 35/ Park Avenue, thence southeasterly along said road to East Main Street, thence northeasterly along said street to Greenlawn Road, thence southeasterly along said road to Red Deer Lane, thence southwesterly along said lane to Briarfield Lane, thence southeasterly along said lane to Henhawk Lane, thence southerly along said lane to Dunlop Road, thence northeasterly along said road to Ashland Drive, thence southeasterly along said drive to a point on a line extended northwesterly from Longacre Drive to the terminus of Ashland Drive, thence southeasterly along said line to Longacre Drive, thence northeasterly along said drive to Lynridge Lane, thence easterly along said lane to Lake Road, thence southwesterly along said road to the rail road tracks, thence northeasterly along said tracks to Cuba Hill Road, thence southeasterly along said road to Poet Lane, thence northeasterly along said lane to Clay Pitts Road, thence northeasterly along said road to Northgate Road, thence northerly along said road to Pine Hollow Lane, thence southwesterly along said lane to Bartel Drive, thence northwesterly along said drive to Griffin Place, thence northeasterly along said place to Taylor Avenue, thence southerly along said avenue to Pulaski Road, thence northeasterly along said road



to Oswego Drive, thence northeasterly along said drive to Stratford 1 Avenue, thence southeasterly along said avenue to Francis Drive, thence 2 northeasterly along said drive to Stratford Avenue, thence southeasterly 3 along said avenue to Clay Pitts Road, thence easterly along said road to Elwood Road, thence southeasterly along said road to Jericho Turnpike, thence easterly along said turnpike to Daly Road, thence southeasterly along said road to a line extended northeasterly from where the power lines cross over the Northern State Parkway, thence southwesterly along 8 said line to Vanderbilt Parkway, thence southwesterly along said parkway 9 to Deforest Road, thence southerly along said road to Carlls Straight 10 Path, thence southerly along said path to Candlewood Path, thence northwesterly along said path to Millet Street, thence southerly along 12 said street to a line extend northerly from Millet Street, thence south-13 erly along said line extended to Millet Street, thence southwesterly 14 along said street to Oakfield Avenue, thence northwesterly along said avenue to Baldwin Path, thence southwesterly along said path to Kenmore 16 Street, thence southwesterly along said street to Deer Park Avenue, 17 thence southerly along said avenue to the Huntington/ Babylon town 18 border, thence southwesterly along said border to the Nassau/Suffolk 19 county border, thence northerly along said border to the intersection of 20 the Lloyd Harbor Village/ Huntington Bay Village borders, the point of 21 beginning. 22

11. Eleventh district. In the county of Suffolk, that part of the town 23 of Babylon bounded by a line described as follows: Beginning at a point 24 where Republic Road intersects the Babylon/Huntington town line, thence 25 northeasterly along said line to Burrs Lane, thence southeasterly along said lane to Straight Path, thence southwesterly along said path to Old 27 Country Road, thence southerly along said road to St Mark's Place, to a line extended northeasterly from Carlls River, thence southeasterly 29 along said line to Carlls River, thence southwesterly along said river to Grand Boulevard, thence southeasterly along said boulevard South 24th 31 Street, thence southeasterly along said street to Westview Avenue, to a 32 line extended easterly from the CDP line, thence westerly along said 33 line to the Deer Park/Wyandach CDP line, thence southeasterly along said 34 CDP line to a line extended southwesterly from West 18th Street, thence 35 northeasterly along said line to West 18th Street, thence northeasterly 36 along said street to Woods Road, thence northwesterly along said road to 37 Westview Avenue, thence northeasterly along said avenue to West 10th 38 Street, thence northeasterly along said street to Fairview Avenue, thence northeasterly along said avenue to Deer Park Avenue, thence 40 northwesterly along said avenue to County Road 57, thence southeasterly along said road to Franklin Avenue, thence northeasterly along said 42 avenue to Tell Avenue, thence easterly along said avenue to Commack 43 Road, thence northeasterly along said road to Crossway Drive, thence 44 southeasterly along said drive to Headline Road, thence easterly along 45 said road to Sunburst Drive, thence southeasterly along said drive to a 46 point where it meets a line extended northwesterly from the Babylon-Is-47 lip town line to said point, thence southeasterly along said line to the 48 Babylon CDP/Islip town line, thence southwesterly along said line to Bay 49 Shore Road, thence northwesterly along said road to Weeks Road, thence 50 southwesterly along said road to Ryder Avenue, thence westerly along 51 said avenue to Woods Road, thence northwesterly along said road to a 52 line extended northeasterly from the terminus of Thomas Drive, thence 53 southwesterly along said line extended to Thomas Drive, thence southwes-54 terly along said drive to Cheryl Lane, thence southwesterly along said lane to August Road, thence southeasterly along said road to a line 56



extended northerly from an unnamed creek, thence southeasterly along 1 said line to Southern State Parkway, thence northwesterly along said parkway to a line extended southerly from the intersection of Governour Avenue and Lakeway Drive, thence northerly along said line extended to Lakeway Drive, thence westerly along said drive to Lamont Place, thence northerly along said place to Fulton Street, thence westerly along said 6 street to Westchester Avenue, thence southerly along said avenue to 7 Lakeway Drive, thence westerly along said drive to North Parkway Drive, 8 9 thence southwesterly along said drive to Nevada Road, thence northwesterly along said road to Palm Place, thence southwesterly along said 10 place to Oregon Road North, thence northwesterly along said road to 11 Phoenix Road, thence southwesterly along said road to Little East Neck 12 Road North, thence southeasterly along said road to Gordon Avenue, 13 thence southwesterly along said avenue to County Road 2, thence south-14 westerly along said road to Babylon Farmingdale Road, thence southeast-15 erly along said road to the Lindenhurst Village/West Babylon CDP line, 16 thence southeasterly along said line to the point where Park Avenue 17 meets State Highway 27-A, thence from a line extended northerly from the 18 shore line to said point, thence southerly along said line to the shore-19 line, thence northwesterly along said shoreline to the Nassau/Suffolk 20 county line, thence northerly along said line to Main Street, thence 21 southeasterly along said street to Broadhollow Road, thence northeaster-22 ly along said road to the Long Island Railroad tracks, thence northeast-23 erly along said tracks to New Highway, thence northerly along said high-24 way to the Babylon/Huntington town line, the point of beginning. 25 26

27 28

29

30

31

32

33

34

35

36

37

39

40

41

42

43 44

45

46 47

48 49

50

51

52

53

54

55

56

12. Twelfth district. In the county of Suffolk, that part of the town of Babylon bounded by a line described as follows: Beginning at a point where the Babylon/Huntington Town Line intersects with Burrs Lane, thence northeasterly along said town line to the Babylon/Islip Town Line, thence southerly along said line to a line extended southeasterly from the intersection of Cricket Court and Sunburst Drive, thence northwesterly along said line to the intersection of Cricket Court and Sunburst Drive, thence northwesterly along said drive to Headline Road, thence northerly along said road to Crossway Drive, thence northwesterly along said drive to Commack Road, thence southerly along said road to Tell Avenue, thence westerly along said avenue to Franklin Avenue, thence southwesterly along said avenue to County Road 57, thence northwesterly along said road to Deer Park Avenue, thence southeasterly along said avenue to Fairview Avenue, thence southwesterly along said avenue to West 10th Street, thence southeasterly along said street to Westview Avenue, thence southwesterly along said avenue to West 16th Street, thence southeasterly along said street, to Woods Road, thence southeasterly along said road to West 18th Street, thence westerly along said street to a line extending northeasterly from the Deer Park CDP Line to the bend in West 18th Street, thence southwesterly along said line extended to the Deer Park CDP line, thence northwesterly along said CDP Line to a line extended southwesterly from the intersection of Westview Avenue and 24th Street, thence northeasterly along said line to the intersection of Westview Avenue and 24th Street, thence northwesterly along said street to Grand Boulevard, thence westerly along said Boulevard to the Wyandanch/Deer Park CDP line, thence northerly along said line to Wheatle heights/Deer Park CDP Border, thence northeasterly along said line to Burrs Lane, thence northwesterly along said lane to where the Babylon/Huntington Town Line intersects with Burrs Lane, the point of beginning. Furthermore in the county of Suffolk, that part of the town of Babylon bounded by a line described as follows: Beginning at a

point where August Road intersect Cheryl Lane, thence easterly along said lane to Thomas Drive, thence easterly along said drive to a line extended southwesterly from Woods Road, thence northeasterly along said line to Woods Road, thence southeasterly along said road to Ryder Avenue, thence northeasterly along said avenue to Weeks Road, thence 5 northeasterly along said road to the Deer Park/North Babylon CDP line, 6 thence southeasterly along said line to the Babylon/Islip Town Line, 7 thence southwesterly along said line to Hunter Avenue, thence westerly 8 along said avenue to Emerson Avenue, thence southerly along said avenue 9 to Thoreau Road, thence southwesterly along said road to Whittier .10 Avenue, thence northwesterly along said avenue to Hunter Avenue, thence 11 southwesterly along said avenue to Deer Park Avenue, thence southerly 12 along said avenue to Peacock Lane, thence westerly along said lane to Pacific Street, thence northerly along said street to Phelps Lane, 14 thence westerly along said lane to the western end of Elda Lake, thence from a line extended southerly from August Road to Phelps Lane, thence 16 northerly along said line extended to August Road, thence northwesterly 17 along said road to where August Road intersect Cheryl Lane, the point of 18 beginning. Furthermore, in the county of Suffolk, that part of the town 19 of Huntington bounded by a line described as follows: Beginning at a 20 point where the New York State/Connecticut State Line meets the 21 Huntington/Smithtown town line, thence southerly along said line to the Bablyon/Islip town line, thence southerly along said line to the 23 Babylon/Huntington town line, thence southwesterly along said line to 24 Deer Park Avenue, thence northerly along said avenue to Kenmore Street, 25 thence northeasterly along said street to Baldwin Path, thence 26 northeasterly along said path to Oakfield Avenue, thence southeasterly 27 along said avenue to Millet Street, thence northeasterly along said 28 street to Candlewood Path, thence southeasterly along said path to 29 Carlls Straight Path, thence northerly along said path to Vanderbilt Parkway, thence northeasterly along said parkway to a line extended 31 southwesterly from the intersection of Daly Road and Hauppage Road, 32 thence northeasterly along said line extended to Daly Road, thence 33 northwesterly along said road to Jericho Turnpike, thence westerly along 34 said turnpike to County Road 10, thence northerly along said road to 35 Clay Pitts Road, thence westerly along said road to Stratford Avenue, 36 thence northeasterly along said avenue to Francis Drive, thence south-37 westerly along said drive to Stratford Avenue, thence northwesterly 38 along said avenue to Oswego Drive, thence westerly along said drive to Pulaski Road, thence southwesterly along said road to Taylor Avenue, 40 thence northerly along said avenue to Griffin Place, thence southwester-41 ly along said place to Griggs Drive, thence southerly along said drive 42 to Bartel Drive, thence southerly along said drive to Pine Hollow Lane, 43 thence northeasterly along said lane to North Gate Drive, thence south-44 erly along said drive to Clay Pitts Road, thence southwesterly along 45 said road to Poet Lane, thence southwesterly along said lane to Cuba 46 Hill Road, thence northwesterly along said road to Railroad Tracks, 47 thence southwesterly along said tracks to Lake Road, thence northeaster-48 ly along said road to Lynridge Lane, thence westerly along said lane to 49 Long Acre Drive, thence southwesterly along said drive to a line 50 extended southeasterly from the end of Ashland Drive, thence northwes-51 terly along said line extended to Ashland Drive, thence northwesterly 52 along said drive to Dunlop Road, thence southwesterly along said road to Henhawk Lane, thence northerly along said lane to Briarfield Lane, 54 thence northeasterly along said lane to Red Deer Lane, thence northeasterly along said lane to Greenlawn Road, thence northwesterly along said



S. 6696 21 A. 9525

road to East Main Street, thence southwesterly along said street to Park Avenue, thence northwesterly along said avenue to New York Avenue, 2 thence northerly along said avenue to Anchorage Avenue, thence northerly 3 along said avenue, thence easterly along said avenue to East Shore Road, thence northerly along said road to the Huntington Bay village line, thence northeasterly along said line, thence westerly along said line to 6 the Lloyd Harbor village line, thence northerly along said line to the 7 Nassau/Suffolk county line, thence northerly along said line to the New York State/Connecticut State line, thence northeasterly along said line 9 to the Huntington/Smithtown town line, the point of beginning. Further-10 more, in the county of Suffolk, that part of the town of Islip bounded 11 line described as follows: Beginning at the 12 Huntington/Islip/Smithtown town line, thence easterly along said line to 13 Moreland Road, thence southerly along said road to Wicks Road, thence 14 southerly along said road to Campus Road, thence southwesterly along 15 said road to the boundary line of the Pilgrim Psychiatric Center, thence 16 southerly along said line, to a point where it meets a line extended 17 southwesterly from Crooked Hill Road, thence northwesterly along said 18 line to Crooked Hill Road, thence southerly on said road to St. Andrews 19 Drive, thence southwesterly along said drive to Eisenhower Avenue, 20 thence southerly along said avenue to McNair Street, thence westerly 21 along said street to a line extending easterly from Emjay Boulevard, 22 thence southwesterly along said line to Emjay Boulevard, thence south-23 easterly along said boulevard to a line extending northerly from Long 24 Island Railroad to the intersection of Emjay Boulevard and Eisenhower 25 Avenue, thence southerly along said line to Long Island Railroad, thence 26 westerly along said railroad to Sagtikos State Parkway, thence southerly 27 along said parkway to Pine Air Drive, thence northeasterly along said 28 drive to Manatuck Boulevard, thence southeasterly along said boulevard 29 to Benton Place, thence westerly along said place to Central Boulevard, 30 thence southerly along said boulevard to Elm Drive, thence westerly 31 along said drive to Pine Acres Boulevard, thence southerly along said 32 boulevard to Hemlock Drive, thence southwesterly along said drive to 33 Baldwin Boulevard, thence southeasterly along said boulevard to Cedar 34 Drive, thence southwesterly along said drive to Lincoln Boulevard, 35 thence southwesterly along said boulevard to a line extended northeast-36 erly from the ramp of the Sagtikos State Parkway, thence southwesterly 37 along said line to said ramp, thence northeasterly along said ramp to 38 the Southern State Parkway, thence southwesterly along said parkway to a 39 line extending northerly from Peters Boulevard, thence southerly along 40 said line to Spur Drive South, thence northeasterly along said drive to 41 Potter Boulevard, thence southeasterly along said boulevard to Chestnut 42 Drive, thence southwesterly along said drive to Peters Boulevard, thence 43 southeasterly along said boulevard to Ontario Drive, thence southwester-44 ly along said drive to Ackerson Boulevard, thence southeasterly along 45 said boulevard to Chenango Drive, thence southwesterly along said drive 46 to Pine Drive, thence southeasterly along said drive to Monatauk Drive, 47 thence, easterly along said drive to Manatuck Boulevard, thence souther-48 ly along said Boulevard to Sunrise Highway, thence southwesterly along 49 said Highway to Robert Moses Causeway, thence southerly along said 50 Causeway to a line extended southeasterly from Sunrise Highway to Robert 51 Moses Causeway, thence northwesterly along said line extended to Sunrise 52 Highway, thence southwesterly along said Highway to a line extended 53 southeasterly from the intersection of Sunrise Highway North Service 54 Road and West 5th Street to Sunrise Highway, thence northwesterly along 55 said line extended to the intersection of Sunrise Highway North Service 56



Road and West 5th Street, thence northwesterly along said Street to Udall Road, thence northeasterly along said road to Jefferson Avenue, 2 thence westerly along said Avenue to Dunwoodie Avenue, thence northerly along said Avenue to Washington Avenue, thence westerly along said Avenue to Higbie Lane, thence northerly along said lane to Hunter 5 Avenue, thence westerly along said Avenue, to the Babylon/Islip town 6 border, thence northeasterly along said town border to 7 Huntington/Islip town border, thence northerly along said border to the 8 Huntington/Islip/Smithtown town border, the point of beginning. 9 13. Thirteenth district. In the county of Nassau, that portion of the 10 town of North Hempstead bounded by a line described as follows: Begin-11 ning at the northernmost point of the boundary between Westbury Village 12 and Jericho CDP, thence southeasterly along said boundary to the Jericho 13 CDP / New Cassel CDP boundary, thence southeasterly along said boundary 14 to the New Cassel CDP / Hicksville CDP boundary, thence southeasterly 15 along said boundary to the railroad tracks, thence southwesterly along 16 said railroad to a line extended northwesterly from Garden Street, 17 thence southeasterly along said line extended to Garden Street, thence 18 southerly along said street to Grand Boulevard, thence southeasterly 19 along said boulevard to Old Country Road, thence southwesterly along 20 said road to School Street, thence northwesterly along said street to 21 Union Avenue, thence southwesterly along said avenue to Post Avenue, 22 thence northerly along said avenue to Orchard Street, thence southwes-23 terly along said street to Nassau Street, thence northwesterly along 24 said street to Butler Street, thence southwesterly along said street to Henry Street, thence northwesterly along said street to Maple Avenue, 26 thence northeasterly along said avenue to Grand Street, thence northerly 27 along said street to Castle Avenue, thence easterly along said avenue to 28 Fulton Street, thence northerly along said street to Asbury Avenue East, thence easterly along said avenue to Post Avenue, thence southwesterly 30 along said avenue to Rockland Street, thence easterly along said street 31 to School Street, thence southeasterly along said street to Jefferson 32 Street, thence northeasterly along said street to Cambridge Avenue, 33 thence northwesterly along said avenue to Franklin Street, thence 34 westerly along said street to Advent Street, thence northerly along said 35 street to the Old Westbury village line, thence northeasterly along said line, to the northernmost point of the boundary between Westbury Village 37 and Jericho CDP, the point of beginning; Furthermore, that portion of North Hempstead bounded by a line described as follows: Beginning where 39 the North Hempstead / Oyster Bay town border intersects Northern Boulevard, thence southeasterly along the North Hempstead / Oyster Bay town 41 border to the intersection of said border and the East Hills Village 42 line, thence southwesterly along said village line to a line extending 43 northeasterly from Glen Cove Road, thence southwesterly along said line extended to Glen Cove Road, thence northerly on said road to Round Hill 45 Road, thence westerly along said road to Woodbine Road, thence 46 northeasterly along said road to Thornwood Lane, thence westerly along 47 said lane to Deerpath Road, thence southerly along said road to Round 48 Hill Road, thence northwesterly along said road to Revere Road, thence 49 northerly along said road to Avon Lane, thence northwesterly along said 50 lane to Crescent Lane, thence northerly along said lane to Harbor Hill Road, thence westerly along said road to Rosalyn Road, thence northwes-52 terly along said road to the Roslyn Village Line, thence southwesterly 53 along said line to the Roslyn Estates Village Line, thence southerly along said line to Warner Avenue, thence westerly along said avenue to 55 The Intervale, thence westerly along Intervale to a line extending



northerly from the Roslyn Estates Village Line, thence southerly along said line extended to the Roslyn Estates Village Line, thence southerly along said line to a line extended northeasterly from the terminus of The Tulips, thence southwesterly along said line extending to The Tulips, thence southerly along The Tulips to the Roslyn Estates Village 5 Line, thence northwesterly along said line to The Spur, thence easterly along The Spur to The Oaks, thence easterly along The Oaks to The 7 Serpentine, thence easterly on The Serpentine to The Dogwoods, thence 8 northwesterly along The Dogwoods to The Intervale, thence northwesterly 9 along The Intervale to The Maples, thence easterly along The Maples to 10 the Roslyn Village Line, thence northerly along said line to Northern 11 Boulevard, thence northeasterly along said boulevard to Layton Street, 12 thence southerly along said street to Old Northern Boulevard, thence 13 northeasterly along said boulevard to Tatterson Street, thence northwes-14 terly along said street to a line extending southwesterly from Northern 15 Boulevard, thence northeasterly along said line extended to Northern 16 Boulevard, thence easterly along said boulevard to the Port Washington 17 Village Line, thence northeasterly along said line to the intersection 18 of Northern Boulevard and the North Hempstead / Oyster Bay town line, 19 the point of beginning; and that portion of the town of Oyster Bay 20 bounded by a line described as follows: Beginning at a point where the 21 Glen Cove city line meets the Nassau/Westchester county line, thence 22 easterly along said line to Nassau/Suffolk county line, thence southerly 23 along said line to a line extending northeasterly from the southeast 24 corner of the intersection of Round Swamp Road and Old County Road, 25 thence southwesterly along said line extending to Round Swamp Road, 26 thence southerly along said road to a creek, thence southwesterly along 27 said creek to a line extending northeasterly from Vegas Court, thence 28 southwesterly along said line extending to Vegas Court, thence southwes-29 terly along said court to Miriam Lane, thence westerly along said lane 30 to Fresno Drive, thence southwesterly along said drive to Old Bethpage 31 Road, thence southeasterly along said road to Bluebird Lane, thence 32 southwesterly along said lane to Parkway Drive, thence southerly along 33 said drive to Lent Drive, thence southwesterly along said drive to a 34 line extended southeasterly from Felice Lane, thence northwesterly along 35 said line extending to Felice Lane, thence westerly along said lane to 36 Crestwood Drive, thence southwesterly along said drive to Myron Road, 37 thence northwesterly along said road to Theodore Drive, thence southwes-38 terly along said drive to a line extending northwesterly from Sheridan 39 Street, thence southeasterly along said line extending to Lent Drive, 40 thence southwesterly along said drive to Sylvia Road, thence southwes-. 41 terly along said road to Haypath Road, thence northwesterly along said 42 road to Farmers Avenue, thence southwesterly along said avenue to Floral 43 Avenue, thence northwesterly along said avenue to Warwick Place, thence 44 southwesterly along said place to Essex Road, thence northwesterly along 45 said road to Durham Place, thence northwesterly along said place to 46 Eileen Avenue, thence northwesterly along said avenue to a line extended 47 westerly from the intersection of Lynn Court and Floral Avenue, thence 48 easterly along said line extending to Janet Drive, thence northwesterly 49 along said drive to Old Country Road, thence northwesterly along said 50 51 road to Manor Street, thence northerly along said street to Atwood Road, thence easterly along said road to Orchard Street, thence northerly 52 along said street to Jamaica Avenue, thence westerly along said avenue 53 to South Oyster Bay Road, thence northerly along said road to Garden Street, thence westerly along said street to East End Avenue, thence 55 northerly along said avenue to a line extending westerly from the Syos-



set Village Line, thence northeasterly along said line extending southerly from South Oyster Bay Road, thence northerly along said road to 2 Plaza Gate, thence westerly along said gate to Circle Drive, thence southwesterly along said drive to Pollok Place, thence southerly along said place to Evelyn Drive, thence southwesterly along said drive to 5 Ketchmans Road, thence northerly along said road to a line extending northeasterly from Ingram Drive, thence southwesterly along said line 7 extending to Miller Place, thence northerly along said place to the 8 Northern State Parkway, thence westerly along said parkway to the Long 9 Island Railroad, thence northeasterly along said railroad to the west-10 bound lane of the Long Island Expressway, thence southwesterly along 11 said expressway to a line extended northwesterly from the Broadway off-12 ramp, thence southeasterly along said line extended to the eastbound 13 lane of the Long Island Expressway, thence southwesterly along said 14 expressway to North Broadway, thence southeasterly along North Broadway 15 to the Northern State Parkway, thence southwesterly along said parkway 16 to Cantiague Rock Road, thence southerly along said road to the North 17 Hempstead/Oyster Bay town border, thence northwesterly along said border 18 to the Jericho village line, thence northerly along said line to Store 19 Hill Road, thence westerly along said road to the State University 20 College at Old Westbury Service Road, thence northeasterly along said 21 road to the Brookville Village Line, thence northeasterly along said 22 line to Brookville Lane/Knowledge Drive, thence northerly along said 23 lane to Wenwood Drive, thence northerly along said drive to Cowpath, 24 thence northerly on Cowpath to Cedar Swamp Road, thence southeasterly 25 along said road to westbound Cedar Swamp Road, thence southeasterly 26 along said road to Jericho-Oyster Bay Road, thence northerly along said 27 road to Frances Drive, thence easterly along said drive to Lynn Drive, 28 thence southeasterly along said drive to Howard Drive, thence southwes-29 terly along said drive to a line extending northerly from Kirby Lane, 30 thence southerly along said line extended to Kirby Lane, thence souther-31 ly along said lane to a line extended northwesterly from that point on 32 Ivy Hill Court at its elbow where said court changes directions from 33 northerly to easterly, then southeasterly along said line extended to 34 said point, thence southwesterly along said court to the Jericho Turn-35 pike, thence northeasterly along said turnpike to Jackson Avenue, thence northerly along said -avenue to Tiebrook Avenue, thence easterly along 37 said avenue to Roberts Circle, thence southeasterly along said circle to 38 Barry Lane, thence northeasterly along said lane to Convent Road, thence 39 easterly along said road to South Woods Road, thence northerly along 40 said road to Cold Spring Road, thence northeasterly along said road to 41 North Hempstead Turnpike, thence northeasterly along said turnpike to 42 Moores Hill Road, thence westerly along said road to a point just west 43 of the intersection of Laurel Hallow Road and Moores Hill Road where it 44 meets a line extended southerly from the Oyster Bay Cove village Line, 45 thence northerly along said line extended to a point on the Oyster Bay 46 village line where it intersects a line extended easterly from that 47 point on Cove Edge Road at the elbow where said road changes directions 48 from easterly to northerly, thence northerly along said village line to 49 a point where said village line intersects Laurel Hollow Road and a line 50 extended westerly from Trevor Court at its elbow where said road changes 51 from westerly to northerly and a line extended southeasterly from the 52 intersections of Weld Gilder Road and Sunset Road, thence northwesterly 53 along said line extended to said intersection, thence southwesterly along Weld Gilder Road, to a line extended northeasterly from the inter-55 section of Sunset Road and a local unnamed road, thence southwesterly 56



along said line extended to Tiffany Road, thence westerly along said 1 road to the Cove Neck Village Line, thence southwesterly along said line to Cove Road, thence westerly along said road to East Main Street, 3 thence westerly along said street to Audrey Avenue, thence northerly 4 along said avenue to a line extended southerly from the Long Island 5 6 Railroad, thence northerly along said line extended to the Long Island Railroad, thence westerly along said railroad to West Shore Road, thence 7 8 northerly along said road to Ludlam Avenue, thence northwesterly along 9 said avenue to West Harbor Drive, thence easterly along said drive to a 10 line extending southeasterly from August Avenue, thence northwesterly along said line extended to August Avenue, thence northwesterly along 11 12 said avenue to July Avenue, thence westerly along said avenue to Bay Beach Avenue, thence northwesterly along said avenue to Bayville Avenue, 13 14 thence northwesterly along said avenue to Perry Avenue, thence southerly 15 along said avenue to Library Lane, thence westerly along said lane to Emerson Drive, thence southerly along said drive to University Road, 16 thence westerly along said road to Bayville Park Boulevard, thence 17 18 northwesterly along said boulevard to Bayville Avenue, thence southwesterly along said avenue to Bayville Road, thence southerly along said 19 20 road to Fox Lane, thence westerly along said lane to Sheep Lane, thence 21 southerly along said lane to Horse Hollow Court, thence southwesterly 22 along said court to Lattingtown Road, thence northwesterly along said Winding Way, thence northerly along said way to Frost Creek road to 23 24 Drive, thence northerly along said drive to Meudon Drive, thence southwesterly along said drive to Lattingtown Road, thence southwesterly 25 26 along said road to the Glen Cove city line, thence northerly along said line to Nassau/Westchester County border, thence northeasterly along 27 28 said county border to the point of beginning; Furthermore, that portion 29 of Oyster Bay bounded by a line described as follows: Beginning where Glen Cove city line intersects Glen Cove Avenue, thence southerly along 30 31 said avenue to Glenwood Road, thence westerly along said road to Sunset 32 Avenue, thence southerly along said avenue to Woodland Avenue, thence westerly along said avenue to Larsen Avenue, thence southerly along said avenue to . Roslyn Harbor village line, thence southerly on said line to 34 35 Glen Cove Avenue, thence southerly along said avenue to Back Road, 36 thence westerly along said road to Greenvale-Glencove Road, thence 37 southerly on said road to Osborne Lane, thence easterly along said lane 38 to Marion Street, thence southerly along said street to Cedar Street, 39 thence westerly along said street to the North Hempstead/Oyster Bay Town 40 line, thence northerly on said line to Glen Cove City line, thence east-41 erly on said line to Glen Cove Avenue, the point of beginning; and the city of Glen Cove. 42 43

14. Fourteenth district. In the county of Nassau, that part of the town of Hempstead bounded by a line described as follows: Beginning at the point where the Southern State Parkway meets the Hempstead Town line, thence southerly along said line to the New York/New Jersey state border, thence westerly along said border to the point where said state line meets a line extended southerly from the northeasternmost point of the Long Beach Town line, thence northerly along said line extended to the Long Beach Town line, thence westerly along said town line to the point where Black Heath Road meets a line extended southwesterly from the Baldwin Harbor Town Park line, thence northeasterly along said line extended to the shoreline, thence southeasterly along said shoreline to the Freeport Town line, thence easterly along said creek to the Fighting Island shoreline, thence northeasterly along said creek to

44 45

46

47

48

49

50

51

52

53

54

55

56



47

48

49

50

51

52

53

54

to a point where it meets a line extended westerly from N. Gate, thence 1 easterly along said line to N. Gate, thence easterly along said gate to 2 Covered Bridge Road, thence northwesterly along said road to Florence 3 Street, thence northeasterly along said street to Riverside Avenue, thence southeasterly along said avenue to Irene Street, thence northeasterly along said street to Colonial Avenue, thence northwesterly 6 along said avenue to Bernard Street, thence northeasterly along said 7 street to Beach Drive, thence northwesterly along said drive to Merrick 8 Drive, thence northwesterly along said drive to Central Parkway, thence 9 northwesterly along said parkway to Spruce Street, thence northeasterly 10 along said street to the Babylon Turnpike, thence northwesterly along 11 said turnpike to the Meadowbrook State Parkway, thence northwesterly 12 along said parkway to a point where it meets a like extended southeast-13 erly from the end of Soma Place, thence northwesterly along said line 14 extended to said point where a line is extended southeasterly from the 15 end of Oak Street, thence northwesterly along said line extended to Oak 16 Street, thence southwesterly along said street to the Babylon Turnpike, 17 thence northwesterly along said turnpike to Underhill Avenue, thence 18 easterly along said avenue to Stevens Street, thence northwesterly along 19 said street to East Fulton Avenue, thence southwesterly along said 20 avenue to Hansom Place, thence northwesterly along said place to Allers 21 Boulevard, thence easterly along said boulevard to the Meadowbrook State 22 Parkway, thence northwesterly along said parkway to the East Meadow Town 23 line, thence northeasterly along said town line to Loring Road, thence 24 northwesterly along said road to Barnyard Lane, thence northeasterly 25 along said lane to Gun Lane, thence northwesterly along said lane to Ridge Lane, thence northerly along said lane to Brook Lane, thence 27 northeasterly along said lane to Shelter Lane, thence southeasterly along said lane to Hollow Lane, thence easterly along said lane to 29 Center Lane, thence southerly along said lane to Shelter Lane, thence northeasterly along said lane to Hill Lane, thence easterly along said 31 lane to Harvest Lane, thence southwesterly along said lane to Anvil 32 Lane, thence southeasterly along said lane to Sandy Lane, thence easter-33 ly along said lane to Coach Lane, thence southeasterly along said lane 34 to Hunt Lane, thence easterly along said lane to Gardiner's Avenue, 35 thence northeasterly along said avenue to Halter Lane, thence northeast-36 erly along said lane to Copper Lane, thence southwesterly along said 37 lane to Green Lane, thence easterly along said lane to Sunrise Lane, 38 thence southeasterly along said lane to Springtime Lane, thence south-39 easterly along said lane to Return Lane, thence southerly along said 40 lane to Red Maple Drive South, thence northeasterly along said drive to 41 East Regal Lane, thence easterly along said lane to Seaman's Neck Road, 42 thence southerly along said road to the Southern State Parkway, thence 43 easterly along said parkway, to the Hempstead Town Line, the point of 44 45 the beginning. 46

15. Fifteenth district. In the county of Nassau, that part of the town of Hempstead bounded by a line described as follows: Beginning at a point where the Wantaugh State Parkway meets Friends Lane, thence westerly along said lane to Field Lane, thence northwesterly along said lane to Murray Drive, thence westerly along said drive to Carman Avenue, thence southwesterly along said avenue to Nottingham Road, thence southwesterly along said road to Erma Drive, thence northerly along said drive to Ava Drive, thence southwesterly along said drive to Bly Road, thence southwesterly along said road to Hempstead Turnpike, thence southwesterly along said turnpike to Merrick Avenue, thence northwesterly along said avenue to the Hempstead/North Hempstead town line, thence



northeasterly along said town line to the Oyster Bay/Hempstead town line, thence southerly along said town line to Wantaugh State Parkway, thence southerly along said parkway to Friends Lane, thence southerly 3 along said lane to Salisbury Village Line, thence northeasterly along 5 said designated village line to the northeastern most corner, the point of beginning; furthermore, that part of the town of North Hempstead 6 bounded by a line described as follows: Beginning at a point where New 7 Cassel CDP line intersects the Long Island Railroad Tracks, thence 8 9 southwesterly along said CDP line to its intersection with Grand Boulevard, thence northwesterly along said boulevard to a line extended 10 northeasterly from said intersection to the intersection of Oliver 11 Avenue and Belmont Place, thence northwesterly along Belmont Place to 12 Garden Street, thence northerly along said street to the Long Island 13 railroad tracks, thence northeasterly along said railroad tracks to the 14 intersection of said tracks and New Cassel CDP line, the point of begin-15 ning; Furthermore, that part of the town of North Hempstead bounded by a 16 line described as follows: Beginning at the point where Groton Place 17 intersects the Oyster Bay Town Line, thence southeasterly along said 18 19 town line to the intersection of said town line and Old Westbury Village Line, thence southwesterly along said village line to Advent Street, 20 21 thence southerly along said street to Franklin Street, thence easterly along said street to Cambridge Avenue, thence southerly along said 22 avenue to Jefferson Street, thence westerly along said street to School 23 Street, thence northerly along said street to Rockland Street, thence 24 westerly along said street to Orchard Street, thence northeasterly along 25 said street to Post Avenue, thence northeasterly along said avenue to 27 Ashbury Avenue East, thence westerly along said avenue to Fulton Street, thence southerly along said street to Castle Avenue, thence westerly 28 29 along said avenue to Grant Street, thence southwesterly along said 30 street to Maple Avenue, thence westerly along said avenue to Henry Street, thence southerly along said street to Butler Street, thence 31 northeasterly along said street to Nassau Street, thence southeasterly along said street to Post Avenue, thence southerly along said avenue to 33 34 Union Avenue, thence northeasterly along said avenue to Westbury Village Line, thence southwesterly along said village line to Ellison Avenue, 35 36 thence northwesterly along said avenue to Morningside Drive, thence westerly along said drive To Manhattan Avenue, thence northwesterly 37 38 along said avenue to Broadmoor Lane, thence westerly along said lane to Albany Avenue, thence southeasterly along said avenue to Morningside Drive, thence westerly along said drive to Gordon Avenue, thence north-40 41 erly along said avenue to the Long Island railroad tracks, thence westerly along said tracks to Bert Avenue, thence southerly along said 42 avenue to Broadmoor Lane, thence southwesterly along said lane to Carle 43 44 Road, thence northerly along said road to Mineola Avenue, thence wester-45 ly along said avenue to Stonehinge Lane, thence northerly along said 46 lane to Broadway, thence easterly along Broadway to Carle Road, thence 47 northerly along said road to Jericho Turnpike, thence northeasterly along said turnpike to Old Westbury Road, thence northerly along said 49 road to Store Hill Road, thence northeasterly along said road to Post 50 Road, thence northerly along said road to Groton Place, thence 51 northeasterly along said place to the intersection of said place and the 52 Oyster Bay Town Line, the point of beginning; Furthermore, that part of 53 the town of Oyster Bay bounded by a line described as follows: 54 ning at a point where Oak Neck Beach Road intersects the Lattingtown 55 Village Line, thence northeasterly along said road to Bayville Avenue, thence northeasterly along said avenue to Bayville Park Boulevard, 56



thence southerly along said boulevard to University Road, thence easter-1 ly along said road to Emerson Drive, thence northerly along said drive to Library Lane, thence easterly along said lane to Perry Avenue, thence northerly along said avenue to Bayville Avenue, thence southeasterly along said avenue to Bay Beach Avenue, thence southerly along said 5 avenue to July Avenue, thence northeasterly along said avenue to August Avenue, thence southeasterly along said avenue to a line extended 7 northwesterly from West Harbor Drive, thence southeasterly along said 8 line extended to West Harbor Drive, thence southwesterly along said 9 drive to Ludlam Avenue, thence southerly along said avenue to West Shore 10 Road, thence southerly along said road to the Long Island Railroad 11 tracks, thence easterly along said tracks to a point on a line extended 12 northeasterly from Audrey Avenue, thence southwesterly along said line 13 extended to Audrey Avenue, thence southwesterly along said avenue to 14 East Main Street, thence easterly along said street to Cove Road, thence 15 southeasterly along said road to the Cove Neck Village Line, thence 16 northeasterly along said village line to Tiffany Road, thence southeast-17 erly along said road to Weld Gilder Road, thence northeasterly along 18 said road to the intersection of Sunset Road and a line extended 19 northwesterly from the Oyster Bay Cove Village Line where it intersects 20 Laurel Hollow Road and a line extended westerly from the elbow of Trevor 21 Court, thence southeasterly along said line extended to the Oyster Bay 22 Cove Village Line, thence southerly along said village line to a point 23 on a line extended northerly from the intersection of Laurel Hollow Road 24 and Moores Hill Road, thence southeasterly along said line to the inter-25 section of Laurel Hollow Road and Moores Hill Road, thence easterly 26 along Moors Hill Road to the North Hempstead Turnpike, thence southwes-27 terly along said turnpike to Cold Spring Road, thence southwesterly 28 along said road to South Woods Road, thence southerly along said road to 29 Convent Road, thence southwesterly along said road to Barry Lane, thence southwesterly along said lane to Robert Circle, thence northwesterly 31 along said circle to Teibrook Avenue, thence westerly along said avenue to Jackson Avenue, thence southerly along said avenue to Jericho Turn-33 pike, thence southwesterly along said turnpike to Kirby Lane, thence 34 northwesterly along said lane to a point on a line extended southerly 35 from Howard Drive to Kirby Lane, thence northerly along said line extended to Howard Drive; thence northeasterly along said drive to Lynn 37 Drive, thence northwesterly along said drive to Frances Drive, thence 38 westerly along said drive to Jericho Oyster Bay Road, thence southerly 39 along said road to Old Cedar Swamp Road, thence westerly along said road 40 Cedar Swamp Road, thence northwesterly along said road to Cow Path, 41 thence southwesterly along said path to Wenwood Drive, thence southwes-42 terly along said drive to Brookville Lane, thence southeasterly along 43 said lane to the Brookville Village Line, thence southwesterly along 44 said village line to Old Westbury Village Line, thence southeasterly 45 along said village line to Wenwood Drive, thence southwesterly along 46 said drive to Store Hill Drive, thence southerly along said drive to Old 47 Westbury Village Line, thence southwesterly along said village line to 48 the Oyster Bay Town Line, thence northwesterly along said town line to a 49 point on a line extended southwesterly from the eastern most corner of the Glen Oaks Club, thence northeasterly along said line extended to the 51 eastern most corner to a point on a line extended southeasterly from the 52 northern most corner of the Glen Oaks Club, thence northwesterly along 53 said line extended to the northern most corner of the Glen Oaks Club to 54 a point extended southwesterly from the Brookville Village Line to said 55 northern most corner, thence northeasterly along said line extended to



the Brookville Village Line, thence westerly along said village line to Valley Road, thence westerly along said road to Andover Road, thence northerly along said road to Wheatley-Brookville Highway, thence northeasterly along said highway to Cedar Swamp Road, thence northwesterly along said road to Wheatley Brookville Highway, thence northeasterly along said highway to Brookville Road, thence northerly along said 6 road to North Hempstead Turnpike, thence southwesterly along said turn-7 pike to Linden Lane, thence northwesterly along said lane to Dogwood 8 Court, thence northerly along said court to Upper Brookville Village 9 Line, thence southwesterly along said village line to a point on a line 10 extended southwesterly from the end of High Meadow Court to the Upper 11 Brookville Village Line, thence northeasterly along said line extended to the end of High Meadow Court, to a point on a line extended south-13 easterly from Chicken Valley Road to High Meadow Court, thence northwes-14 terly along said line extended to Chicken Valley Road, thence southwes-15 terly along said road to Cedar Swamp Road, thence northwesterly along 16 said road to the Glen Cove City Line, thence northeasterly along said 17 city line to Meudon Drive, thence northeasterly along said drive to 18 Frost Creek Drive, thence southerly along said drive to Winding Way, 19 thence southerly along said way to Lattingtown Road, thence southerly 20 along said road to Horse Hollow Road, thence northeasterly along said road to Sheep Lane, thence northerly along said lane to Fox Lane, thence 22 easterly along said lane to the Lattingtown Village Line, thence northerly along said line to Oak Neck Beach Road, the point and place of 24 beginning; Furthermore, that part of the Town of Oyster Bay bounded by a 25 line described as follows: Beginning at a point where the Long Island 26 Expressway intersects the western border of the Syosset CDP Line, thence 27 southerly along said line to the Hicksville CDP Line, thence easterly 28 along said line to Miller Place, thence southerly along said place to 29 Ingram Drive, thence northeasterly along said drive to the intersection 30 of said drive and Balsam Drive to a point on a line extended southwes-31 terly from the intersection of Ketcham Road and Princeton Drive, thence 32 northeasterly along said line extended to Ketcham Road, thence southerly 33 along said road to Evelyn Drive, thence northeasterly along said drive to Pollok Place, thence northerly along said place to Circle Drive, 35 thence northeasterly along said drive to Plaza Gate, thence easterly 36 along said gate to South Oyster Bay Road, thence southerly along said 37 road to a point on a line extended northeasterly from East End Avenue to 38 the intersection of Market Drive and South Oyster Bay Road, thence 39 southwesterly along said line extended to East End Avenue, thence south-40 erly along said avenue to Garden Street, thence easterly along said 41 street to South Oyster Bay Road, thence southerly along said road to 42 Jamaica Avenue, thence easterly along said avenue to Orchard Street, 43 thence southerly along said street to Atwood Road, thence westerly along 44 said 'road to Manor Street, thence southerly along said street to Old Country Road, thence southwesterly along said road to Janet Drive, 46 thence southwesterly along said drive to Eileen Avenue, thence south-47 easterly along said avenue to Durham Place, thence southerly along said 48 49 place to Essex Road, thence southeasterly along said road to Warwick Place, thence northeasterly along said place to Floral Avenue, thence 50 southeasterly along said avenue to Farmers Avenue, thence northeasterly 51 along said avenue to Haypath Road, thence easterly along said road to Sylvia Road, thence northeasterly along said road to Lent Drive, thence 53 northeasterly along said drive to a line extended southeasterly from 54 Theodore Drive, thence northwesterly along said line to Theodore Drive, 55 thence northerly along said drive to Myron Road, thence southeasterly 56



along said road to Crestwood Drive, thence northerly along said drive to a point on a line extended southwesterly from the intersection of Birch 2 Lane and Bayberry Drive, thence northeasterly along said line extended 3 to Felice Lane, thence southeasterly along said lane to Lent Drive, 4 thence northeasterly along said drive to Parkway Drive, thence 5 northeasterly along said drive to Bluebird Lane, thence northeasterly 6 along said lane to Old Bethpage Road, thence northwesterly along said 7 road to Fresno Drive, thence northeasterly along said drive to Miriam 8 Lane, thence northeasterly along said lane to Vegas Court, thence 9 northeasterly along said court to a point on a line extended southwes-10 terly from where the northern most point of Old Bethpage Village Resto-11 ration County Park intersects the Nassau County Line, thence northeast-12 erly along said line extended to the Nassau County Line, thence 13 southerly along said county line to the Farmingdale Village Line, thence 14 northwesterly along said village line to the Old Bethpage CDP Line, 15 thence northwesterly along said line to Prospect Street, thence westerly 16 along said street to Stymus Avenue, thence northerly along said avenue 17 to the Old Bethpage CDP Line, thence northwesterly along said line to 18 Seaford-Oyster Bay Expressway, thence southerly along said expressway to 19 Central Avenue, thence northwesterly along said avenue to Broadway, 20 thence northerly along Broadway to Baldwin Place, thence westerly along 21 said place to Park Avenue, thence southerly along said avenue to Central 22 Avenue, thence westerly along said avenue to Stewart Avenue, thence 23 southerly along said avenue to Russell Avenue, thence easterly along 24 said avenue to Leroy Avenue, thence southerly along said avenue to Helena Avenue, thence westerly along said avenue to Stewart Avenue, thence 26 southerly along said avenue to the Bethpage CDP Line, thence westerly 27 along said line to the Oyster Bay Town Line, thence northwesterly along 28 said town line to the intersection of Prospect Avenue and Cantiague Rock Road, thence northerly along said road to the Northern State Parkway, 30 thence northeasterly along said parkway to North Broadway, thence 31 northwesterly along said way to the Long Island Expressway, thence 32 northeasterly along said expressway to the eastern border of the Syosset 33 Census Designated Place, the point and place of beginning. 34 16. Sixteenth district. In the county of Nassau, that part of the town 35 of North Hempstead bounded by a line described as follows: Beginning at 36 a point where the Nassau county line meets the Mamaroneck/Rye town 37 border, thence northerly along said border to the North Hempstead town 38 line, thence southeasterly along said line to Northern Boulevard, thence 39 southwesterly along said boulevard to Tatterson Street, thence southerly 40 along said street to Old Northern Boulevard, thence southwesterly along 41 said boulevard to Layton Street, thence northerly along said street to 42 Northern Boulevard, thence westerly along said boulevard to a line 43 extended southwesterly from Northern Boulevard to Layton Street, thence 44 northeasterly along said line extended to Northern Boulevard, thence 45 southerly along said boulevard to North Willis Avenue, thence southeast-46 erly along said avenue to Mineola Avenue, thence southeasterly along 47 said avenue to The Maples, thence northwesterly along The Maples to The 48 Intervale, thence southeasterly along The Intervale to The Dogwoods, 49 thence southwesterly along The Dogwoods to The Serpentine, thence south-50 westerly along The Serpentine to The Oaks, thence southwesterly along The Oaks to The Spur, thence southerly along The Spur to Searintown 52 Road, thence southeasterly along said road to Dianas Trail, thence east-53 erly along said trail to The Tulips, thence southerly along The Tulips to the Roslyn Estates village line, thence northerly along said village 55 line to Roslyn Estate, thence northeasterly along said line to Warner



Avenue, thence easterly along said avenue to Mineola Avenue, thence 1 northerly along said avenue to Hillside Avenue, thence easterly along 2 said avenue to a line extended northerly from Warner Avenue to the end of Hillside Avenue, thence southerly along said line extended to Warner Avenue, thence easterly along said avenue to Railroad Avenue thence northerly along said avenue to a line extended southwesterly from the 6 intersection of Roslyn Road and the Long Island Railroad, thence 7 northeasterly along said line extended to Roslyn Road, thence southeast-8 erly along said road to Harbor Hill Road, thence northeasterly along 9 said road to Crescent Lane, thence southwesterly along said lane to Avon 10 Lane, thence southeasterly along said lane to Revere Road, thence south-11 easterly along said road to Round Hill Road, thence southeasterly along 12 said road to Deerpath Road, thence northerly along said road to Thorn-13 wood Lane, thence easterly along said lane to Woodbine Road, thence 14 southwesterly along said road to Round Hill Road, thence easterly along 15 said road to Glen Cove Road, thence northeasterly along said road to the 16 Old Westbury/East Hills town border, thence northerly along said border 17 to Red Ground Road, thence northwesterly along said road to Glen Cove 18 Road, thence northerly along said road to Whitney-Phipps-Garbin Drive, 19 thence northeasterly along said drive to the East Hills/Old Westbury 20 border, thence southeasterly along said border to Wheatley Road, thence 21 22 southwesterly along said road to a line extended southerly from Hastings Road to Wheatley Road, thence northerly along said line extended to Hastings Road, thence westerly along said road to Meadow Brook Lane, 24 thence southerly along said lane to Kings Drive, thence westerly along said drive to Red Ground Road, thence southerly along said road to Long 26 Island Expressway, thence westerly along said expressway to Glen Cove 27 Road, thence southerly along said road to IU Willets Road, thence 28 westerly along said road to Schoolhouse Lane, thence southerly along said lane to Barnyard Lane, thence westerly along said lane to Roslyn 30 Road, thence southerly along said road to the East Williston/Searingtown 31 town line, thence southwesterly along said town line to the Williston 32 Park/Searingtown town line, thence southeasterly along said town line to a line extended southeasterly from Foxcroft Road, thence northwesterly 34 along said line extended to Foxcroft Road, thence westerly along said 35 road to In Place, thence northerly along said place to Dorset Avenue, 36 thence westerly along said avenue to Devin Road, thence northerly along 37 said road to Hampton Avenue, thence westerly along said avenue to Willis 38 Avenue, thence northerly along said avenue to McKinley Avenue, thence 39 westerly along said avenue to Chaffee Avenue, thence northerly along said avenue to IU Willits Road, thence westerly along said road to Sear-41 ingtown Road South, thence southwesterly along said road to a line 42 extended northwesterly from Holiday Park Drive, thence southeasterly 43 along said line extended to Holiday Park Drive, thence northeasterly 44 along said drive to Foch Boulevard, thence northerly along said boule-45 vard to Lipton Lane, thence easterly along said lane to the Williston 46 47 Park/Searingtown town line, thence southeasterly along said line to the intersection of Hillside Avenue South and Argyle Road, thence southerly 48 along said road to Wilson Boulevard, thence northeasterly along said 49 boulevard to Foch Boulevard, thence southeasterly along \_said boulevard 50 51 to Coolidge Avenue, thence southwesterly along said avenue to a line 52 extended northeasterly from Emory Road to the endpoint of Coolidge Avenue, thence southwesterly along said line extended to Emory Road, 53 thence southeasterly along said road to Jericho Turnpike, thence southwesterly along said turnpike to Marcus Avenue, thence northwesterly 55 along said avenue to a line extended southeasterly from the intersection



of Marcus Avenue and Major Lane to the intersection of Stratford Road and Marcus Avenue, thence northwesterly along said line extended to the intersection of Major Lane and Marcus Avenue, thence northwesterly along Marcus Avenue to New Hyde Park Road, thence southerly along said road to Evans Street, thence southwesterly along said street to Celler Avenue, thence southeasterly along said avenue to Hillside Avenue, thence northwesterly to the Queens/Nassau county line, thence northwesterly along said line to the intersection of the Queens/Nassau/Bronx county 8 border, thence northeasterly along the Bronx/Nassau county border to the intersection of the Bronx/Nassau/Westchester county border, thence 10 northeasterly along said border to the intersection of the Nassau county 11 line and the Mamaroneck/Rye town border, the point of beginning. 12 17. Seventeenth district. In the county of Nassau, that portion of the

32

13 town of Hempstead bounded by a line described as follows: Beginning at a 14 point where the Wantagh State Parkway intersects the Oyster Bay Town 15 Line, thence southeasterly along said town line to the Southern State 16 Parkway, thence westerly along said parkway to Seamans Neck Road, thence 17 northerly along said road to East Regal Lane, thence westerly along said lane to Red Maple Drive, thence southerly along said drive to Redwood 19 Lane, thence westerly along said lane to Return Lane, thence northerly 20 along said lane to Red Maple Drive North, thence westerly along said 21 drive to Stony Lane, thence westerly along said lane to Springtime Lane, thence northwesterly along said lane to Sunrise Lane, thence northerly 23 along said lane to Green Lane, thence westerly along said lane to Copper 24 Lane, thence northerly along said lane to Halter Lane, thence westerly 25 along said lane to Gardiners Avenue, thence southerly along said avenue 26 to Hunt Lane, thence westerly along said lane to Coach Lane, thence 27 northerly along said lane to Sandy Lane, thence westerly along said lane 28 to Anvil Lane, thence northwesterly along said lane to Harvest Lane, 29 thence northerly along said lane to Hill Lane, thence northwesterly 30 along said lane to Shelter Lane, thence southwesterly along said lane to Center Lane, thence northerly along said lane to Hollow Lane, thence 32 westerly along said lane to Shelter Lane, thence northwesterly along said lane to Brook Lane, thence westerly along said lane to Ridge Lane, 34 thence southerly along said lane to Gun Lane, thence southerly along said lane to Barnyard Lane, thence southwesterly along said lane to 36 Loring Road, thence southeasterly along said road to North Jerusalem 37 Road, thence southwesterly along said road to Liberty Street, thence 38 northerly along said street to Emerson Street, thence northeasterly 39 along said street to Hempstead Boulevard, thence easterly along said 40 boulévard to Berkeley Street, thence northerly along said street to a 41 line extended southerly from Goodrich Street to Berkeley Street, thence 42 northerly along line extended to Goodrich Street, thence easterly along 43 said street to Chester Street, thence a line extended southerly from 44 Chester Street to Berkeley Street, thence northerly along said line 45 extended to Henry Street, thence westerly along said street to Locust 46 Avenue, thence northerly along said avenue to Walnut Street, thence 47 northeasterly along said street to Chester Street, thence northerly 48 along said street to Oakley Street, thence southwesterly along said 49 street to Locust Street, thence northwesterly along said street to Front Street, thence northeasterly along said street to Pemaco Lane, thence 51 southeasterly along said lane to Compass Street, thence northerly along 52 said street to Front Street, thence northeasterly along said street to 53 Meadowbrook State Parkway, thence southerly along said parkway to a line extended westerly from Stephen Marc Lane, thence easterly along said line extended to Stephen Marc Lane, thence easterly along said lane to



S. 6696 33 A. 9525

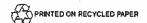
Richmond Road, thence southerly along said road to Adam Place, thence easterly along said place to Harrison Avenue, thence northerly along said avenue to Garfield Road, thence northeasterly along said road to 3 Garner Place, thence northerly along said place to Tyler Avenue, thence 4 northeasterly along said avenue to Merrick Avenue, thence northwesterly 5 along said avenue to Hempstead/Bethpage Turnpike, thence easterly along 6 said turnpike to Bly Road, thence northeasterly along said road to Ava 7 Drive, thence northeasterly along said drive to Erma Drive, thence 8 southerly along said drive to Nottingham Road, thence easterly along 9 said road to Carman Avenue, thence northerly along said avenue to Murray 10 Drive, thence easterly along said drive to Field Lane, thence southeast-11 erly along said lane to Friends Lane, thence easterly along said lane to 12 a point extended westerly from the Wantagh State Parkway to Friends 13 Lane's first bend, thence easterly along said line extended to Wantagh 14 State Parkway, thence northerly along said parkway to Oyster Bay Town 15 Line, the point of beginning; Furthermore and that portion of the town 16 of Oyster Bay bounded by a line described as follows: Beginning at a 17 point where Baldwin Place intersects Broadway, thence southerly along 18 Broadway to Central Avenue, thence southeasterly along said avenue to a 19 point where said avenue intersects Seaford-Oyster Bay Expressway, thence 20 northerly along said expressway to Plainview Road, thence southeasterly 21 along said road to Stymus Avenue, thence southwesterly along said avenue 22 to Prospect Street, thence easterly along said street to Plainview Road, 23 thence southeasterly along said road to Central Avenue, thence south-24 easterly along said avenue to Merritts Road, thence southerly along said 25 road to the Farmingdale Village Line, thence southeasterly along said 26 village line to the Nassau/Suffolk county border, thence southerly along 27 said border to Mill Road, thence southwesterly along said road to Nancy 28 Drive, thence northwesterly along said drive to Arch Avenue, thence 29 westerly along said avenue to Hazel Avenue, thence southwesterly along 30 said avenue to Main Street, thence southeasterly along said street to 31 Carmans Road, thence southerly along said road to Carman Gate, thence 32 westerly along said gate to Lois Lane, thence northerly along said lane 33 to Copeland Place, thence northwesterly along said place to a line 34 extended southeasterly from the end of Ludwig Place, thence northwester-35 ly along said line extended to Ludwig Place, thence westerly along said 36 place to Oakwood Avenue, thence northerly along said avenue to Orchard 37 Street, thence westerly along said street to Crestwood Boulevard, thence 38 southerly along said boulevard to Matthew Street, thence westerly along 39 said street to Intervale Avenue, thence northerly along said avenue to 40 Orchard Street, thence westerly along said street to Midwood Avenue, 41 thence southerly along said avenue to Lincoln Street, thence southwes-42 terly along said street to 10th Avenue, thence westerly along said 43 avenue to a line extended northeasterly from the northwestern corner of 44 Massapequa Park Village Line to the end of said avenue, thence southwes-45 terly along said line extended to Massapequa Park Village Line, thence 46 southeasterly along said village line to the intersection of Massapequa 47 Avenue and Lakeshore Boulevard, thence southerly along said boulevard to 48 Merrick Road, thence westerly along said road to Oyster Bay Town Line, 49 thence northerly along said town line to a point extended westerly from 50 Motor Lane to said town line, thence easterly along said line extended 51 to Motor Lane, thence easterly along said lane to Stewart Avenue, thence 52 northerly along said avenue to Helena Avenue, thence easterly along said 53 avenue, to Leroy Avenue, thence northerly along said avenue to Russell 54 Avenue, thence westerly along said avenue to Stewart Avenue, thence 55 northerly along said avenue to Central Avenue, thence easterly along 56



said avenue to Park avenue, thence northerly along said avenue to Bald-1 win Place, thence easterly along said place to Broadway, the point and place of beginning. 3 18. Eighteenth district. In the county of Nassau, that part of the town of Hempstead bounded by a line described as follows: Beginning at a 5 point where Hempstead Turnpike and Merrick Avenue intersect, thence 6 southeasterly along said avenue to Tyler Avenue, thence southwesterly along said avenue to Garner Place, thence southeasterly along said place 8 to Garfield Road, thence southwesterly along said road to Harrison 9 Avenue, thence southerly along said avenue to Adam Place, thence wester-10 ly along said place to Richmond Road, thence northerly along said road to Stephen Marc Lane, thence westerly along said lane to a line extended 12 northeasterly from Meadowbrook State Parkway, thence southwesterly along said line extended to Meadowbrook State Parkway, thence northwesterly 14 along said parkway to Front Street, thence southwesterly along said street to a line extended northeasterly from the intersection of Compass 16 Street and unnamed Street, thence southwesterly along said line extended 17 to unnamed street, thence westerly along said street to Front Street, 18 thence southwesterly along said street to Locust Avenue, thence south-19 easterly along said avenue to Oakley Street, thence northeasterly along 20 said street to Chester Street, thence southeasterly along said street to 21 Walnut Street, thence southwesterly along said street to Locust Avenue, thence southeasterly along said avenue to Henry Street, thence easterly 23 along said street to Chester Street, thence southerly along said street to Goodrich Street, thence westerly along said street to a line extended 25 northerly from the terminus of Berkeley Street, thence southerly along 26 said line extended to Berkeley Street, thence southeasterly along said 27 street to Hempstead Boulevard, thence westerly along said boulevard to 28 Emerson Street, thence southwesterly along said street to Liberty 29 Street, thence southwesterly along said street to Jerusalem Avenue, 30 thence southeasterly along said avenue to the Meadowbrook State Parkway, 31 thence southerly along said parkway to Washington Avenue, thence wester-32 ly along said avenue to Allers Boulevard, thence southwesterly along 33 said boulevard to Hansom Place, thence southeasterly along said place to 34 East Fulton Avenue, thence easterly along said avenue to Stevens Street, 35 thence southerly along said street to Underhill Avenue, thence westerly 36 along said avenue to Babylon Turnpike, thence southeasterly along said turnpike to Carroll Street, thence northeasterly along said street to a 38 line extended southwesterly from Delsic Avenue, thence northeasterly along said line extended to said avenue to a line extended westerly from 40 the western edge of the Roosevelt South Preserve, thence easterly along 41 said line extended to said preserve, thence follow said border to a line extended westerly from Reid Avenue, thence easterly along said line 43 extended to Meadowbrook State Parkway, thence southerly along said parkway to Babylon Turnpike, thence southeasterly along said turnpike to 45 Spruce Street, thence southwesterly along said street to Central Parkway, thence southeasterly along said parkway to Merrick Road, thence 47 southeasterly along said road to Beach Drive, thence southeasterly along said drive to Bernard Street, thence southwesterly along said street to 49 Colonial Avenue, thence southeasterly along said avenue to Irene Street, 50 thence southwesterly along said street to Riverside Avenue, thence northerly along said avenue to Florence Street, thence southwesterly 52 along said street to Covered Bridge Road, thence southeasterly along said road to N Gate, thence westerly along said gate to a line extended easterly from the shoreline of Merrick Bay, thence westerly along said line extended to shoreline of Merrick Bay, thence southwesterly along



said shoreline to the Narrows Freeport Creek, thence southeasterly along 1 said creek to the Freeport village/Hempstead town border, thence along said line to South Main Street, thence northerly along said street to Merrick Road, thence westerly along said road to Guy Lombardo Avenue, 4 thence northwesterly along said avenue to Pine Street, thence northeasterly along said street to Church Street, thence northerly along said 6 street to Brooklyn Avenue, thence northwesterly along said avenue to 7 North Grove Street, thence southerly along said street to Sunrise High-8 way, thence northwesterly along said highway to South Ocean Avenue, 9 thence southerly along said avenue to Pine Street, thence westerly along 10 said street to South Long Beach Avenue, thence southerly along said 11 avenue to Porterfield Place, thence westerly along said place to South 12 Bay View Avenue, thence northerly along said avenue to North Bay View 13 Avenue, thence northwesterly along said avenue to Terrace Avenue, thence 14 southwesterly along said avenue to North Brookside Avenue, thence north-15 erly along said avenue to Mayfair Court, thence westerly along said 16 court to the Baldwin/Freeport village border, thence northerly along 17 said border to West Forest Avenue, thence northerly along said avenue to 18 Barth Drive, thence westerly along said drive to Matheron Avenue, thence 19 northerly along said avenue to Barth Drive, thence westerly along said 20 drive to Woodside Avenue, thence southerly along said avenue to Grand 21 Avenue, thence northerly along said avenue to Village Avenue, thence 22 easterly along said avenue to McDonald Place, thence northerly along 23 said place to School Drive, thence southeasterly along said drive to Fenimore Place, thence easterly along said place to Coes Neck Road, 25 thence northerly along said road to Milburn Avenue, thence northerly 26 along said avenue to Lawrence Road, thence southwesterly along said road 27 to Kennedy Avenue, thence southerly along said avenue to Downs Road, 28 thence westerly along said road to Baldwin Road, thence southerly along 29 said road to Emery Street, thence westerly along said street to Nassau 30 Parkway, thence southerly along said parkway to East Marshall Street, 31 thence westerly along said street to South Franklin Street, thence 32 southerly along said avenue to Glenmore Street, thence westerly along 33 said street to Saint Regis Place, thence southerly along said place to 34 West Marshall Street, thence westerly along said street to Peninsula 35 Boulevard, thence northwesterly along said boulevard 36 Lakeview/Rockville Centre village border, thence southerly along said 37 border to the Lakeview/Malverne village border, thence northerly along 38 39 said border to the Lakeview/Lynbrook village border, thence northerly 40 along said border to the Lakeview/Malverne Park village border, thence northwesterly along said border to the Long Island Railroad tracks, 41 thence northeasterly along said tracks to the Southern State Parkway, 42 thence easterly along said parkway to Woodfield Road, thence northerly 43 along said road to Birch Street, thence easterly along said street to 44 45 Hempstead Gardens Drive, thence northeasterly along said drive to Hempstead Avenue, then northeasterly along said avenue to South Cathedral 46 Avenue, thence northwesterly along said avenue to Mulford Place, thence 47 northeasterly along said place to Hilton Avenue, thence northerly along 48 said avenue to Atlantic Avenue, thence southeasterly along said avenue 49 to Franklin Avenue, thence northwesterly along said avenue to Kellum 50 Place, thence northeasterly along said place to Hewlett Avenue, thence 51 northerly along said avenue to the Garden City/Hempstead village border, 52 thence northeasterly along said village line to Morrell Street, thence 53 54 southeasterly along said street to Clowes Avenue, thence northeasterly along said avenue to Washington Court, thence northwesterly along said 55 court to Garden City/Town of Hempstead border, thence northeasterly



along said border to a line extended westerly from Commander Avenue, thence easterly along said line to said avenue, thence southerly along 2 said avenue to the Garden City/Town of Hempstead border, thence south-3 easterly along said border to Lindbergh Street, thence northwesterly along said street to a line extended southwesterly from Grove Street, 5 thence northeasterly along said line extended to Grove Street, thence 6 southeasterly along said street to Westbury Boulevard, thence northeast-7 erly along said boulevard to Warren Street, thence southerly along said 8 street to Longman Place, thence easterly along said place to Oak Street, 9 thence southerly along said street to Fulton Avenue, thence easterly 10 along said avenue to Hempstead Boulevard, thence easterly along said 11 boulevard to Merrick Street, the point of beginning.

12 19. Nineteenth district. In the county of Nassau, that part of the 13 town of Hempstead, bounded by a line described as follows: Beginning at 14 the intersection of the Hempstead/North Hempstead town border and 15 Merrick Avenue, thence southeasterly along said avenue to Fulton Avenue, 16 thence southwesterly along said avenue to Oak Street, thence northwes-17 terly along said street to Longman Place, thence southwesterly along 18 said place to Warren Street, thence northwesterly along said street to 19 Westbury Boulevard, thence southwesterly along said boulevard to the 20 East Garden City village line, thence northerly along said village line 21 to a line extended northeasterly from a point on Lindbergh Street to the 22 terminus of Grove Street, thence southwesterly along said line to Lind-23 bergh Street, thence southeasterly along said street to the Hempstead 24 village line, thence northwesterly along said village line to Commander 25 Avenue, thence northwesterly along said avenue to a line extended east-26 erly from the Hempstead village line, thence westerly along said line to 27 the Hempstead village line, thence southwesterly along said village line 28 to Washington Court, thence southeasterly along said court to Clowes 29 Avenue, thence southwesterly along said avenue to Morrell Street, thence 30 northwesterly along said street to the Hempstead village line, thence 31 southwesterly along said village line to Hewlett Avenue, thence south-32 easterly along said avenue to Kellum Place, thence southwesterly along 33 said place to North Franklin Street, thence southeasterly along said street to Atlantic Avenue, thence northwesterly along said avenue to 35 Hilton Avenue, thence southeasterly along said avenue to Mulford Place, 36 thence southwesterly along said place to Cathedral Avenue, thence south-37 easterly along said avenue to Fulton Avenue, thence southwesterly along said avenue to Hempstead Avenue, thence southwesterly along said avenue 39 to the Long Island Railroad tracks, thence southwesterly along said 40 railroad to a point on a line extended easterly from the intersection of 41 Birch Street and Mulberry Lane, thence westerly along said line extended 42 to Mulberry Lane, thence northeasterly along said lane to Linden Street, 43 thence northwesterly along said street to Woodfield Road, thence south-44 westerly along said road to Colony Street, thence northwesterly along said street to Plymouth Street, thence southwesterly along said street 46 to Wilson Street, thence northwesterly along said street to Tudor Place, 47 thence southwesterly along said place to Coolidge Street, thence 48 northwesterly along said street to Hempstead Avenue, thence northeaster-49 ly along said avenue to Wilson Street, thence northwesterly along said 50 street to Adams Avenue, thence southwesterly along said avenue to Roose-51 velt Boulevard, thence northwesterly along said boulevard to South Cher-52 ry Valley Avenue, thence northerly along said avenue to Coolidge Street, 53 thence westerly along said street to a point on a line extended 54 northeasterly from the intersection of Munson Avenue and Roosevelt 55 Boulevard, thence southwesterly along said line extended to Roosevelt



Boulevard, thence westerly along said boulevard to Nassau Boulevard, 1 thence southerly along said boulevard to Pauley Drive, thence westerly along said drive to a line extended southeasterly from the intersection 3 of Dogwood Avenue and Semton Boulevard, thence northwesterly along said line extended to Semton Boulevard, thence northerly along said boulevard to Naple Avenue, thence westerly along said avenue to Lincoln Street, thence southwesterly along said street to Adams Avenue, thence northwesterly along said avenue to Franklin Avenue, thence southwesterly along 9 said avenue to Park Avenue, thence westerly along said avenue to Catherine Avenue, thence northerly along said avenue to Theodora Street, 10 thence easterly along said street to Randolph Avenue, thence northerly 11 along said avenue to Hempstead Turnpike, thence westerly along said 12 turnpike to Lexington Avenue, thence northwesterly along said avenue to Barnes Street, thence westerly along said street to Herman Boulevard, 14 15 thence northerly along said boulevard to Tulip Avenue, thence westerly along said avenue to Roosevelt Avenue, thence northerly along said 16 17 avenue to Salisbury Avenue, thence westerly along said avenue to Brom-18 leigh Road, thence northerly along said road to Covert Place, thence westerly along said place to Covert Avenue, thence northerly along said 19 20 avenue to Cisney Avenue, thence westerly along said avenue to Magnolia 21 Avenue, thence westerly along said avenue to Plainfield Avenue, thence northeasterly along said avenue to King Street, thence southeasterly 22 23 along said street to Charles Street, thence northeasterly along said street to Depan Avenue, thence northerly along said avenue to the North 25 Hempstead town line, thence northeasterly along said town line to 26 Merrick Avenue, the point and place of beginning; Furthermore and that 27 part of the town of North Hempstead, bounded by a line described as 28 follows: Beginning at the intersection of Wheatley Road and the North 29 Hempstead/Oyster Bay Town line, thence southeasterly along said town 30 line to Groton Place, thence southwesterly along said place to Post 31 Road, thence southerly along said road to Store Hill Road, thence 32 westerly along said road to Old Westbury Road, thence southeasterly along said road to the point where said road becomes Ellison Avenue, 33 34 thence southerly along said avenue to Jericho Turnpike, thence southwes-35 terly along said turnpike to Carle Road, thence southerly along said 36 road to Broadway, thence southwesterly along said way to Stonehinge 37 Lane, thence southeasterly along said lane to Mineola Avenue, thence 38 northeasterly along said avenue to Carle Road, thence southeasterly 39 along said road to Broadmoor Lane, thence northeasterly along said lane 40 to Bert Avenue, thence northwesterly along said avenue to the railroad 41 tracks, thence northeasterly along said tracks to Gordon Avenue, thence 42 southeasterly along said avenue to Morningside Drive, thence northeast-43 erly along said drive to Albany Avenue, thence northwesterly along said avenue to Broadmoor Lane, thence northeasterly along said lane to 44 45 Manhattan Avenue, thence southeasterly along said avenue to Morningside Drive, thence northeasterly along said drive to Ellison Avenue, thence 47 southeasterly along said avenue to the North Hempstead town line, thence 48 southwesterly along said town line to the Queens County line, thence 49 northeasterly along said county line to Hillside Avenue, thence 50 northeasterly along said avenue to Celler Avenue, thence northerly along said avenue to Evans Street, thence easterly along said street to New 51 52 Hyde Park Road, thence northwesterly along said road to Marcus Avenue, 53 thence southeasterly along said avenue to a point on a line extended 54 northwesterly from the intersection of Herrick Court and Marcus Avenue to the intersection of Marcus Avenue and Major Lane, thence southeaster-55 56 ly along said line extended to Marcus Avenue, thence southeasterly along



said avenue to Jericho Turnpike, thence northeasterly along said turnpike to Emory Road, thence northwesterly along said road to a point on a 2 line extended southwesterly from Coolidge Avenue, thence northeasterly along said line to Coolidge Avenue, thence northeasterly along said 4 avenue to Foch Boulevard, thence northwesterly along said boulevard to 5 Wilson Boulevard, thence southwesterly along said boulevard to Argyle Road, thence northwesterly along said road to Hillside Avenue, thence 7 easterly along said avenue to Liberty Avenue, thence northwesterly along 8 said avenue to Prospect Street, thence westerly along said street to 9 Colonial Avenue, thence northerly along said avenue to Center Street, 10 thence westerly along said street to a line extending southeasterly from 11 the intersection of the Williston Park village line and, thence 12 northwesterly along said line to a line extended northeasterly from 13 Lipton Lane, thence southwesterly along said line extended to Lipton Lane, thence northwesterly along said lane to Foch Boulevard, thence 15 southerly along said boulevard to Holiday Park Drive, thence westerly 16 along said drive to a line extended southeasterly from Searingtown Road 17 South to Holiday Park Drive, thence northwesterly along said line 18 extended to Searingtown Road South, thence northerly along said road to 19 IU Willets Road, thence northeasterly along said road to Chaffee Avenue, 20 thence southeasterly along said avenue to McKinley Avenue, thence 21 northeasterly along said avenue to Willis Avenue, thence southeasterly 22 along said avenue to Hampton Avenue, thence northeasterly along said 23 avenue to Devon Road, thence southerly along said road to Dorset Avenue, 24 thence easterly along said road to In Place, thence southerly along said 25 place to Foxcroft Road, thence southeasterly along said road to the 26 Williston Park village line, thence easterly along said village line to 27 the East Williston village line, thence easterly along said village line 28 to Roslyn Road, thence northwesterly along said road to Barnyard Lane, 29 thence northeasterly along said lane to Schoolhouse Lane, thence north-30 erly along said lane to IU Willets Road, thence easterly along said road 31 to Glen Cove Road, thence northeasterly along said road to the Long 32 Island Expressway, thence easterly along said expressway to Red Ground 33 Road, thence northerly along said road to Kings Drive, thence easterly 34 along said drive to Meadowbrook Lane, thence northerly along said lane 35 to Hastings Road, thence easterly along said road to a point on a line 36 extended northwesterly from Wheatley Road, thence southeasterly along 37 said line extended to Wheatley Road, thence northeasterly along said 38 road to the North Hempstead/Oyster Bay Town line, the point and place of 39 beginning; That part of the town of Oyster Bay, bounded by a line 40 described as follows: Beginning at the intersection of the Glen Head 41 hamlet line and Cedar Swamp Road, thence southeasterly along said road 42 to Chicken Valley Road, thence northeasterly along said road to a point 43 on a line extended northwesterly from the midpoint between High Meadow 44 Court and Regina Lane, thence southeasterly along said line to a point 45 on a line extended northeasterly from the Old Brookville/Upper Brook-46 ville village line, thence southwesterly along said line extended to the 47 Old Brookville/Upper Brookville village line, thence northeasterly along 48 said village line to a line extended northerly from Dogwood Court, 49 thence southerly along said line extended to Dogwood Court, thence 50 southwesterly along said court to Linden Lane, thence southeasterly 51 along said lane to North Hempstead Turnpike, thence northeasterly along said turnpike to Brookville Road, thence southerly along said road to 53 Wheatley Road, thence southwesterly along said road to Andover Road, thence southeasterly along said road to Valley Road, thence easterly 55 along said road to the Brookville village line, thence southeasterly to



a point on a line extended southwesterly along the western boarder of 1 SUNY Old Westbury, thence southwesterly along said line to the northern-2 most corner of the Glen Oaks Club boundary, thence southerly along said 3 boundary to the Oyster Bay town line, thence northwesterly along said town line to Cedar Street, thence northeasterly along said street to 5 Marion Street, thence northwesterly along said street to Osborne Lane, 6 thence southwesterly along said lane to Glen Cove Road, thence 7 northeasterly along said road to Back Road, thence northwesterly along 8 9 said road to Glen Cove Avenue, thence northerly along said avenue to the 10 Roslyn Harbor village line, thence northwesterly along said village line to Larsen Avenue, thence northwesterly along said avenue to Woodland 11 Avenue, thence northeasterly along said avenue to Sunset Avenue, thence 12 13 northwesterly along said avenue to Glenwood Road, thence northeasterly along said road to the Glen Head hamlet line, thence northerly along 14 said hamlet line to Cedar Swamp Road, the point and place of beginning. 15 16 20. Twentieth district. In the county of Nassau, that part of the town of Hempstead bounded by a line described as follows: Beginning at a 17 point where Merrick Road intersects Parkview Place, thence southerly 18 along said place to Foxhurst Road, thence westerly along said road to 19 Winona Road, thence southerly along said road to Anderson Street, thence 20 easterly along said street to Cheshire Drive, thence southerly along 21 said drive to a line extended northwesterly from the Baldwin/Oceanside 22 village line, thence southeasterly along said line to said village line, 23 24 thence southerly along said village line to the Oceanside Village/Great South Bay border, thence southwesterly along said border to the Barnum 25 26 Island Village/Great South Bay border, thence southerly along said border to a line extended westerly from a point in the Great South Bay 27 which lies immediately northeast of Bayside Drive, thence easterly along 29 said line to said point, thence southerly along a line extended norther-30 ly from a point in the Atlantic Ocean where the Nassau County border 31 lies, thence westerly along said border to the Nassau/Queens county 32 border, thence northerly along said border to a line extended northerly 33 from Flanders Drive, midway between Glenridge Avenue and Crestview Avenue, thence southerly along said line to Flanders Drive, thence east-35 erly along said drive to Crestview Avenue, thence southeasterly along 36 said avenue to Gilbert Place, thence northeasterly along said place to Cranford Avenue, thence southeasterly along said avenue to Park Lane, 37 thence easterly along said lane to a line extended northwesterly from 38 39 Caldwell Avenue, thence southeasterly along said line extended to Cald-40 well Avenue, thence a line extended northwesterly from Hungry Harbor 41 Road, thence southeasterly along said line extended to Hungry Harbor 42 Road, thence northeasterly along said road to a line extending northwes-43 terly from the Valley Stream/Woodmere village border which lies to the 44 east of Captains Road, thence southeasterly along said line extended to 45 <u>said village border, thence northeasterly along said border to a line</u> 46 extended westerly from Motts Creek, thence easterly along said line 47 extended to said creek, thence northeasterly along said creek to a line 48 extended westerly from the Valley Stream/Woodmere village border, midway 49 between Brookfield Road and Starfire Court, thence easterly along said 50 line extended to said village border, thence southeasterly along said 51 village border to Starfire Court, thence westerly along said court to 52 Newport Drive, thence southerly along said drive to a line extended 53 westerly from the Valley Stream/Woodmere village border, between Sutton 54 Lane and Fiesta Court, thence easterly along said line extended to said 55 village border, thence southeasterly along said village border to the 56 Valley Stream/Hewlett village border, thence northeasterly along said



village border to its intersection with Avon Road, thence southeasterly along said road to Broadway, thence southwesterly along Broadway to Stevenson Road, thence southeasterly along said road to Hewlett Heath Road, thence easterly along said road to a line extended northerly from the intersection of East Rockaway Road and Pond Lane, thence southerly along said line to said intersection, thence easterly along East Rocka-6 way Road to Cynthia Court, thence northerly along said court to Kent 7 Drive, thence easterly along said drive to the Hewlett/East Rockaway 8 village line, thence southeasterly along said border to East Rockaway 9 Road, thence easterly along said road to Main Street, thence easterly 10 along said street to Atlantic Avenue, thence easterly along said avenue 11 to Lincoln Avenue, thence northeasterly along said avenue to Woods 12 Avenue, thence northwesterly along said avenue to Apking Street, thence 13 northeasterly along said street to Poole Street, thence southeasterly 14 along said street to Longbeach Road, thence northeasterly along said 15 road to Merrick Road, thence easterly along said road to Yorktown 16 Street, thence southeasterly along said street to Columbus Avenue, 17 thence southwesterly along said avenue to Jackson Street, thence easter-18 ly along said street to West Lake Avenue, thence northerly along said 19 avenue to Merrick Road, thence easterly along said road to Soper Road, 20 thence southerly along said avenue to Jackson Street, thence easterly 21 along said street Loft Avenue, thence northerly along said avenue to Merrick Road, thence easterly along said road to its intersection with 23 Parkview Place, the point and place of beginning; and the city of Long 24 Beach. 25

Twenty-first district. In the county of Nassau, that part of the 26 town of Hempstead bounded by a line described as follows: Beginning at 27 a point where Semton Boulevard meets the Franklin Square/West Hempstead 28 CDP line and a line extended northwesterly from Pauley Drive to Semton 29 Boulevard, thence southeasterly along said line extended to Pauley 30 Drive, thence easterly along said drive to Nassau Boulevard, thence 31 northerly along said boulevard to Roosevelt Boulevard, thence easterly 32 along said boulevard to Munson Avenue, thence northeasterly along said avenue to a line extended southwesterly from Coolidge Street to Munson 34 Street, thence northeasterly along said line to Coolidge Street, thence 35 northeasterly along said street to South Cherry Valley Avenue, thence 36 southwesterly along said avenue to Roosevelt Boulevard, thence south-37 easterly along said boulevard to Adams Avenue, thence northeasterly 38 along said avenue to Wilson Street, thence southeasterly along said street to Hempstead Avenue, thence southwesterly along said avenue to 40 Chestnut Street, thence southeasterly along said street to Tudor Place, 41 thence northeasterly along said place to Wilson Street, thence south-42 easterly along said street to Plymouth Street, thence northeasterly 43 along said street to Colony Street, thence southeasterly along said 44 street to Woodfield Road, thence northeasterly along said road to Linden 45 Street, thence southeasterly along said street to Mulberry Lane, thence southwesterly along said lane to Birch Street, thence northwesterly 47 along said street to Woodfield Road, thence southwesterly along said 48 road to Southern State Parkway westbound, thence westerly along said 49 parkway to the Malverne Park Oaks/Lakeview CDP line, thence southwester-50 ly along said line to the Lakeview/Malverne CDP/village line, thence 51 southeasterly along said line to Lynbrook/Malverne village line, thence 52 southeasterly along said line to Tanglewood Road, thence northeasterly along said road to Maine Avenue, thence easterly along said avenue to 54 the Rockville Center/Lakeview Village line, thence northeasterly along said line to the Southern State Parkway, thence southeasterly along said



parkway to South Franklin Street, thence northeasterly along said street 1 to East Marshall Street, thence southeasterly along said street to 2 Nassau Parkway, thence northerly along said parkway to Emery Street, 3 thence southeasterly along said street to Baldwin Road, thence 4 northeasterly along said road to Downs Road, thence southeasterly along said road to Kennedy Avenue, thence northwesterly along said avenue to 6 Lawrence Road, thence northeasterly along said road to Milburn Avenue, 7 thence southeasterly along said avenue to Fenimore Place, thence south-8 westerly along said place to School Drive, thence northwesterly along 9 said drive to Mcdonald Place, thence southerly along said place to 10 Village Avenue, thence westerly along said avenue to Grand Avenue, 11 thence southeasterly along said avenue to Woodside Avenue, thence 12 northeasterly along said avenue to Barth Drive, thence northeasterly 13 along said drive to Matheron Avenue, thence southeasterly along said 14 avenue to Barth Drive, thence northeasterly along said drive to Forest 15 Avenue, thence southeasterly along said avenue to the Baldwin/Freeport village line, thence southwesterly along said village line to the inter-17 section of a line extended southwesterly from Mayfair Court, thence 18 northeasterly along said line to Mayfair Court, thence easterly along 19 said court to North Brookside Avenue, thence southeasterly along said 20 avenue to Terrace Avenue, thence northeasterly along said avenue to 21 North Bayview Avenue, thence southeasterly along said avenue to South 22 Bayview Avenue, thence southeasterly along said avenue to Porterfield 23 Place, thence easterly along said place to South Long Beach Avenue, 24 thence northerly along said avenue to Pine Street, thence easterly along 25 said street to South Ocean Avenue, thence northerly along said avenue to 26 Sunrise Highway, thence southeasterly along said highway to North Grove 27 Street, thence northwesterly along said street to Brooklyn Avenue, 28 thence southeasterly along said avenue to North Main Street, thence 29 30 southeasterly along said street to Church Street, thence southeasterly along said street to Pine Street, thence southwesterly along said street 31 to Guy Lombardo Avenue, thence southeasterly along said avenue to West 32 Merrick Road, thence easterly along said road to South Main Street, 33 thence southeasterly along said street to Smith Street, thence 34 35 northeasterly along said street to South Main Street, thence southerly along said street to Ray Street, thence westerly along said street to 36 Bedell Street, thence southeasterly along said street to South Main 37 Street, thence southeasterly along said street to the Freeport/Merrick 38 village/CDP line, thence southwesterly along said line to Baldwin 39 Harbor/Freeport CDP/village line, thence southwesterly along said line 40 to the southern shoreline of the island in Baldwin Bay, thence southwes-41 terly along said shoreline to the Baldwin Harbor CDP line, thence 42 northwesterly along said line to the Oceanside/Baldwin Harbor CDP line, 43 44 thence northwesterly along said line to Parsonage Creek, thence norther-45 ly along said creek to a line extended easterly from Anderson Street, thence westerly along said line to Anderson Street, thence westerly 46 along said street to Winona Road, thence northerly along said road to 47 Baldwin/Oceanside CDP line, thence northwesterly along said line to Loft 48 Avenue, thence southerly along said avenue to Jackson Street, thence 49 50 westerly along said street to Soper Avenue, thence northerly along said avenue to Merrick Road, thence westerly along said road to West Lake 51 Avenue, thence southerly along said avenue to Jackson Street, thence 52 53 westerly along said street to Columbus Avenue, thence northeasterly 54 along said avenue to Yorktown Street, thence northerly along said street to Merrick Road, thence westerly along said road to South Long Beach 55 Road, thence southwesterly along said road to Apking Street, thence



51

52

54

southwesterly along said street to Woods Avenue, thence southeasterly along said avenue to Lincoln Avenue, thence southwesterly along said avenue to Atlantic Avenue, thence westerly along said avenue to Main 3 Street, thence westerly along said street to Waring Court, thence northerly along said court to Kent Drive, thence westerly along said drive to Cynthia Court, thence southerly along said court to East Rockaway Road, 6 thence westerly along said road to Hewlett Heath Road, thence northwes-7 terly along said road to Stevenson Road, thence northwesterly along said 8 road to Broadway, thence northeasterly along Broadway to Avon Road, 9 thence northwesterly along said road to the Lynbrook/Valley Stream 10 village line, thence northeasterly along said line to Horton Avenue, 11 thence northeasterly along said avenue to Scranton Avenue, thence 12 northwesterly along said avenue to the Lynbrook Valley Stream village 13 line, thence northeasterly along said line to the Malverne/Valley Stream 14 Village line, thence northeasterly along said line to Franklin Avenue, thence northwesterly along said avenue to Peterhoff Avenue, thence 16 northeasterly along said avenue to the Malverne/North Valley Stream 17 village/CDP line, thence northeasterly along said line to Chestnut 18 Street, thence northerly along said street to a line extended southwes-19 terly from the pathway leading to David Street, thence northeasterly 20 along said line to said pathway, thence northwesterly along said pathway 21 to 3rd Avenue, thence northeasterly along said avenue to a line extended southwesterly from Jackson Avenue, thence northeasterly along said line 23 extended to Jackson Avenue, thence easterly along said avenue to Howard 24 Avenue, thence northerly along said avenue to Marion Street, thence 25 easterly along said street to Forte Boulevard, thence easterly along 26 said boulevard to the Franklin Square/West Hempstead CDP line, thence 27 northeasterly along said line to Semton Boulevard, the point and place 28 29 of beginning. 22. Twenty-second district. In the county of Nassau, that part of the 30 town of Hempstead bounded by a line described as follows: Beginning at a 31 point where Jericho Turnpike meets the Nassau/Queens County border, 32 thence northeasterly along Jericho Turnpike to Depan Avenue, thence 33 southerly along said avenue to Charles Street, thence southwesterly 34 along said street to Kings Street, thence northwesterly along said 35 street to Plainfield Avenue, thence southwesterly along said avenue to 36 Magnolia Avenue, thenee southeasterly along said avenue to Chisney 37 Avenue, thence southeasterly along said avenue to Covert Avenue, thence 38 southerly along said avenue to Covert Place, thence easterly along said place to Bromleigh Road North, thence southerly along said road to 40 Salisbury Avenue, thence easterly along said avenue to Roosevelt Avenue, 41 thence southerly along said avenue to Tulip Avenue, thence easterly 42 along said avenue to Herman Boulevard, thence southerly along said 43 boulevard to Barnes Street, thence easterly along said street to Lexing-44 ton Avenue, thence southerly along said avenue to Hempstead Turnpike, 45 thence easterly along said turnpike to Randolph Avenue, thence southerly 46 along said avenue to Theodora Street, thence westerly along said avenue 47 to Catherine Avenue, thence southerly along said avenue to Park Avenue, 48 thence easterly along said avenue to Franklin Avenue, thence northeast-49 erly along said avenue to Adams Avenue, thence southeasterly along said 50 avenue to Lincoln Avenue, thence northeasterly along said avenue to



Naple Avenue, thence easterly along said avenue to Semton Boulevard,

thence southerly along said boulevard to Dogwood Avenue, thence southwesterly along said avenue to Forte Boulevard, thence westerly along

said boulevard to Marion Street, thence westerly along said street to Howard Avenue, thence southerly along said avenue to Jackson Avenue,

thence westerly along said avenue to a line extended northeasterly from 1 3rd Avenue to said avenue, thence southwesterly along said line extended 2 to 3rd Avenue, thence southwesterly along said avenue to pathway leading 3 to David Street, thence southeasterly along said pathway to a line extended northeasterly from the terminus on Shelbourne Drive, thence southwesterly along said line extended to Shelbourne Drive, thence 6 southwesterly along said drive to a line extending northeasterly from 7 the Malverne/North Valley Stream village line to Shelbourne Drive, thence southwesterly along said line extended to the Malverne village 9 /North Valley Stream CDP line, thence southwesterly along said village 10 line to the Valley Stream village/North Valley Stream CDP line, thence 11 northwesterly along said village line to Peterhoff Avenue, thence south-12 westerly along said avenue to North Franklin Avenue, thence southeaster-13 ly along said avenue to the Malverne CDP/Valley Stream village line, 14 15 thence southeasterly along said line to the Lynbrook CDP/Valley Stream village line, thence southwesterly along said line to Scranton Avenue, 16 17 thence southeasterly along said avenue to Horton Road, thence southwesterly along said road to Lynbrook/Valley Stream village Line, thence 18 southwesterly along said village line to the Hewlett/Valley Stream 19 20 village line, thence southwesterly along said line 21 Woodmere/Valley Stream village line, thence northwesterly along said 22 line to line extending southeasterly from Hungry Harbor Road to where Watts Place meets Mill Road, thence northwesterly along said line 23 extended to Woodmere/Valley Stream village line, thence southwesterly 24 25 along said village to line a line extended southeasterly from Janet 26 Place, thence southeasterly along said line extended to a line extended southeasterly from the Woodmere CDP/Valley Stream village line, thence 27 28 northwesterly from said line extended to said village line, thence southwesterly along said village line to Hungry Harbor Road, thence 29 30 southwesterly along said road to the Woodmere CDP/Valley Stream village 31 line to the Woodmere census designated place/South Valley Stream line, 32 thence southwesterly along said line to a line extended southeasterly 33 from where Park Lane meets Plainfield Lane, thence northwesterly along said line extended to Park Lane, thence southwesterly along said lane to 34 35 Cranford Avenue, thence northwesterly along said avenue to Gilbert Place, thence westerly along said place to Crestview Avenue, thence 36 37 northwesterly along said avenue to Flanders Drive, thence westerly along said drive to a line extended southerly from the Queens/Nassau county 38 39 line, thence northerly along said line extended to said county line, 40 thence northeasterly along said county line to where it meets Jericho 41 Turnpike, the point of beginning.

23. Twenty-third district. In the county of Queens, that part of the county of Queens bounded by a line described as follows: Beginning at a point where 101st Avenue intersects with the Kings County/Queens County line, thence northeasterly along 101st Avenue to 94th Street, thence northwesterly along said street to 97th Avenue, thence northeasterly along said avenue to Woodhaven Boulevard, thence southeasterly along said boulevard to 101st Avenue, thence northeasterly along said avenue to 97th Street, thence southeasterly along said street to Liberty Avenue, thence southwesterly along said avenue to 96th Street, thence southeasterly along said avenue to 96th Street, thence southeasterly along said street to Rockaway Boulevard, thence southeasterly along said street to North Conduit Avenue, thence westerly along said avenue to the IND Rockaway Line, thence southwesterly along said Metro line to Jamaica Bay Shoreline, thence southwesterly along said shore line to a line extended northeasterly from Bayside Dock at Beach 84th Street,

42

43

44

45 46

47

48

49 50

51

52 53

54

55

56

thence southwesterly along said line to Bayside Dock at Beach 84th 1 Street, thence northwesterly along said dock to Jamaica Bay Shore Line, 2 thence southwesterly along said shore line to a line extended northerly 3 from Beach 86th Street, thence southerly along said line to Beach 86th Street, thence southerly along said street to Beach Channel Drive, thence easterly along said drive to Beach 85th Street, thence southerly along said street to Rockaway Freeway, thence southwesterly along said 7 freeway to Beach 86th Street, thence southerly along said street to 8 Rockaway Beach Boulevard, thence westerly along said boulevard to Beach 9 87th Street, thence northerly along said street to Rockaway Freeway, 10 thence southwesterly along said freeway to Beach 90th Street, thence 11 southeasterly along said street to Holland Avenue, thence northeasterly 12 along said avenue to Beach 84th Street/Bayside Place, thence northerly 13 along said street/place to Rockaway Beach Boulevard, thence easterly 14 along said boulevard to a line extended westerly from Larkin Avenue, 15 thence easterly along said line to Larkin Avenue, thence easterly along 16 said avenue to Rockaway Beach Boulevard, thence northeasterly along said 17 boulevard to Beach 62nd Street, thence southerly along Beach 62nd Street 18 to Boardwalk, thence northeasterly along said boardwalk to Beach 56th 19 Place, thence northerly along said place to Edgemere Avenue, thence 20 easterly along said avenue to a line extending southwesterly from the 21 intersection of Rockaway Beach Boulevard and Beach 54th Street to Edgem-22 ere Avenue at Beach 56th Street, thence northeasterly along said line to 23 Rockaway Beach Boulevard, thence northeasterly along said boulevard to 24 Beach 53rd Street, thence northerly along said street to Beach Channel 25 Drive, thence northeasterly along said drive to Beach 48th Street, 26 thence southerly along said street to Rockaway Beach Boulevard, thence 27 easterly along said boulevard to Beach 41st Street, thence southerly 28 along said street to Edgemere Avenue, thence northeasterly along said avenue to Beach 38th Street, thence northerly along said street to Rock-30 away Freeway, thence northeasterly along said freeway to Beach 35th 31 Street, thence northerly along said street to a line extended southerly 32 from Norton Basin, thence northerly along said line to Norton Basin 33 Shore Line, thence northerly along said shoreline to Motts Basin Shore 34 Line, thence easterly along said shore line to Dickens Street, thence 35 southerly along said street to Ocean Crest Boulevard, thence southwes-36 terly along said boulevard to Hartman Lane, thence northwesterly along 37 said lane to Dwight Avenue, thence southwesterly along said avenue to 38 Bay 32nd Street/Beach 32nd Street, thence southeasterly along said 39 street to Rockaway Freeway, thence northeasterly along said freeway to a 40 line extended northwesterly from Brookhaven Avenue, thence southeasterly 41 along said line to Brookhaven Avenue, thence northeasterly along said 42 avenue to Beach 30th Street, thence southeasterly along said street to 43 Deerfield Road, thence northeasterly along said road to Beach 29th 44 Street, thence southeasterly along said street to Seagirt Boulevard, 45 thence easterly along said boulevard to Highland Court, thence 46 northeasterly along said court to Wat Jean Court, thence northwesterly 47 along said court to Edgemere Avenue, thence northeasterly along said 48 avenue to Fernside Place, thence northeasterly along said place to 49 Plainview Avenue, thence southeasterly along said avenue to Beach 20th 50 Street, thence northerly along said street to Cornaga Avenue, thence 51 westerly along said avenue to Beach 21st Street, thence northeasterly 52 along said street to Mott Avenue, thence southeasterly along said avenue 53 to Central Avenue, thence northeasterly along said avenue to Wheatley 54 Street, thence northwesterly along said street to Brunswick Avenue, 55 thence southwesterly along said avenue to a line extended southeasterly 56



from Penn Central Railroad, thence northwesterly along said line to Penn Central Railroad, thence northeasterly along said railroad to its intersection with the Queens/Nassau County line, thence southerly along said county line to the Atlantic Ocean, thence westerly along said ocean to the Brooklyn/Queens County line, thence northerly along said county line to 101st Avenue, the point of beginning.

2

3

5

6 24. Twenty-fourth district. In the county of Queens, that part of the 7 borough of Queens bounded by a line described at follows: Beginning at 8 the intersection of the Grand Central Parkway Service Road and Little 9 Neck Parkway, thence southeasterly along said parkway to 260th Street, 10 thence southeasterly along said street to 73rd Avenue, thence northeast-11 erly along said avenue to 263rd Street, thence southeasterly along said street to Union Turnpike, thence southwesterly along said turnpike to 13 262nd Street, thence southeasterly along said street to 79th Avenue, 14 thence easterly along said avenue to 264th Street, thence southeasterly 15 along said street to 81st Avenue, thence southeasterly along said avenue 16 to 262nd Street, thence southerly along said street to 82nd Avenue, 17 thence southwesterly along said avenue to Commonwealth Boulevard, thence 18 line extended southeasterly from the Cross Island Parkway to the 19 intersection of Commonwealth Boulevard and 82nd Avenue, thence northwes-20 terly along said line extended to Cross Island Parkway, thence southerly 21 along said parkway to Hillside Avenue, thence westerly along said avenue 22 to 235th Court, thence southwesterly along said court to 87th Avenue, 23 thence westerly along said avenue to Winchester Avenue, thence southerly 24 along said avenue to Braddock Avenue, thence westerly along said avenue 25 to Hillside Avenue, thence southwesterly along said avenue to 214th 26 Street, thence northwesterly along said street to Whitehall Terrace, 27 thence southwesterly along said terrace to 212th Street, thence 28 northwesterly along said street to the Grand Central Parkway Ramp, 29 thence southeasterly along said ramp to Whitehall Terrace, thence south-30 westerly along said terrace to 206th Street, thence southeasterly along 31 said street to Hillside Avenue, thence southwesterly along said avenue 32 to Danly Road, thence northwesterly along said road to Wexford Terrace, 33 34 thence southwesterly along said terrace to 171st Street, thence southeasterly along said street to 89th Avenue, thence southwesterly along 35 said avenue to 170th Street, thence northeasterly along said street to 36 88th Avenue, thence southwesterly along said avenue to 168th Avenue, 37 thence southeasterly along said avenue to 88th Avenue, thence southwes-38 terly along said avenue to Merrick Boulevard, thence southerly along 39 said boulevard to 89th Avenue, thence southwesterly along said avenue to 40 165th Street, thence northwesterly along said street to Hillside Avenue, 41 thence westerly along said avenue to 165th Street, thence northwesterly 42 along said street to a line extended southeasterly from 86th Road, 43 thence northwesterly along said line to 86th Road, thence southwesterly 44 along said road to 164th Street, thence northwesterly along said street 45 to 86th Road, thence southwesterly along said road to 162nd Street, 46 thence southeasterly along said street to Hillside Avenue, thence south-47 48 westerly along said avenue to Parsons Boulevard, thence southeasterly along said boulevard to 88th Avenue, thence southwesterly along said 49 50 avenue to 153rd Street, thence northwesterly along said street to Hill-51 side Avenue, thence southwesterly along said avenue to 148th Street, thence northwesterly along said street to 87th Road, thence southwester-52 ly along said road to 144th Street, thence southerly along said street 53 to Jamaica Avenue, thence westerly along said avenue to 143rd Street, 54 thence southerly along said street to 90th Avenue, thence southwesterly 55 along said avenue to 138th Place, thence southeasterly along said place



to 91st Avenue, thence northeasterly along said avenue to 139th Street, 1 thence southeasterly along said street to Archer Avenue, thence south-2 westerly along said avenue to the Van Wyck Expressway State Road East, thence southeasterly along said road to the Long Island railroad tracks, thence northwesterly along said tracks to the Van Wyck Expressway, thence southeasterly along said expressway to Long Island railroad tracks, thence southwesterly along said tracks to the Van Wyck Express-7 way State Road West, thence southeasterly along said road to Atlantic 8 Avenue, thence southwesterly along said avenue to 134th Street, thence 9 southerly along said street to 95th Avenue, thence southwesterly along 10 said avenue to 130th Street, thence southeasterly along said street to 11 101st Avenue, thence northeasterly along said avenue to 130th Street, 12 southeasterly along said street to 103rd Avenue, thence 13 northeasterly along said avenue to 131st Street, thence southeasterly 14 along said street to 109th Avenue, thence southwesterly along said 15 avenue to 126th Street, thence northwesterly along said street to 107th Avenue, thence southwesterly along said avenue to 114th Street, thence 17 northwesterly along said street to 101st Avenue, thence northeasterly along said avenue to 115th Avenue, thence northwesterly along said 19 avenue to 95th Avenue, thence southwesterly along said avenue to 111th 20 Street, thence northwesterly along said street to Jamaica Avenue, thence 21 northeasterly along said avenue to the Long Island railroad tracks perpendicular to Jamaica Avenue, thence southwesterly along said tracks 23 to a line extended southerly from 121st Street, thence northerly along 24 said line to 121st Street, thence northerly along said street to Jamaica 25 Avenue, thence easterly along said avenue to Queens Boulevard, thence 26 northerly along said boulevard to Hillside Avenue, thence easterly along 27 said avenue to 139th Street, thence northwesterly along said street to 28 Manton Street, thence northwesterly along said street to 84th Drive, 29 thence northeasterly along said drive to Pershing Crescent, thence 30 northwesterly along said crescent to Lander Street, thence northwesterly 31 along said street to Hoover Avenue, thence easterly along said avenue to 32 Daniels Street, thence northerly along said street to Grand Central Parkway, . thence westerly along said parkway 34 Street/Brooklyn-Queens Greenway, thence northerly along said street to 35 Union Turnpike, thence northeasterly along said turnpike to 159th 36 Street, thence southerly along said street to Goethals Avenue, thence 37 northeasterly along said avenue to 170th Street, thence northerly along 38 said street to Union Turnpike, thence northeasterly along said turnpike 39 to Hollis Hills Terrace, thence northwesterly along said terrace to the 40 Long Island Motor Parkway, thence northeasterly along said parkway to 41 the walking path between the Long Island Motor Parkway and 210th Street, 42 thence northerly along said path to 69th Street, thence northeasterly 43 along said street to 214th Street, thence northerly along said street to 44 67th Avenue, thence northeasterly along said avenue to Bell Boulevard, 45 thence northerly along said boulevard to 67th Avenue, thence northeast-46 erly along said avenue to Springfield Boulevard, thence southeasterly 47 along said boulevard to 69th Avenue, thence northeasterly along said 48 avenue to Cloverdale Boulevard, thence southeasterly along said boule-49 vard to Kingsbury Avenue, thence easterly along said avenue to Grand 50 Central Parkway, thence northeasterly along said parkway to a line 51 extended southeasterly from 244th Street, thence northwesterly along 52 said line extended to 244th Street, thence northeasterly along said 53 street to Commonwealth Boulevard, thence northerly along said boulevard 54 to Grand Central Parkway Service Road, thence northeasterly along said 55 road to Little Neck Parkway, the point and place of beginning.



25. Twenty-fifth district. In the county of Queens, that part of the 1 borough of Queens bounded by a line described as follows: Beginning at a 2 point where 189th Street meets 46th Road, thence northerly along said 3 street to 46th Avenue, thence easterly along said avenue to 196th Place, 4 thence northerly along said place to 45th Road, thence northeasterly 5 along said road to Clearview Expressway, thence northerly along said 6 expressway to Northern Boulevard, thence northeasterly along said boule-7 vard to 218th Street, thence southeasterly along said street to 46th 8 Avenue, thence northeasterly along said avenue to Springfield Boulevard, 9 thence southeasterly along said boulevard to 47th Avenue, thence south-10 westerly along said avenue to 217th Street, thence southerly along said 11 street to 48th Avenue, thence southwesterly along said avenue to 216th 12 Street, thence southerly along said street to Luke Place, thence 13 northwesterly along said place to 53rd Avenue, thence southwesterly 14 along said avenue to 215th Street, thence southerly along said street to 15 56th Avenue, thence northeasterly along said avenue to Bell Boulevard, 16 17 thence southeasterly along said boulevard to 58th Avenue, thence easterly along said avenue to Springfield Boulevard, thence southeasterly along said boulevard to 59th Avenue, thence northeasterly along said 19 20 avenue to Cloverdale Boulevard, thence northwesterly along said boulevard to 57th Road, thence northeasterly along said road to 229th Street, 21 22 thence southeasterly along said street to the westbound lane of Horace Harding Expressway, thence northeasterly along said expressway to East 23 Hampton Boulevard, thence southeasterly along said boulevard to the Long 24 Island Expressway, thence northeasterly along said expressway to Dougla-25 ston Parkway, thence southerly along said parkway to 61st Avenue, thence 26 northeasterly along said avenue to the northeast corner of Douglaston 27 28 Park Golf Course, thence southeasterly along the border of said golf course to a line extended southwesterly from 63rd Avenue, thence 29 30 northeasterly along said line extended to 63rd Avenue, thence northeast-31 erly along said avenue to Marathon Parkway, thence southeasterly along 32 said parkway to Commonwealth Boulevard, thence southerly along said 33 boulevard to the Grand Central Parkway Service Road, thence southwesterly along said service road to the point where it intersects with 244th 34 35 Street and a line extended southwesterly from the point where the Grand Central Parkway meets a line extended southeasterly from 73rd Avenue, 36 thence northeasterly along said line to the Grand Central Parkway, 37 38 thence southwesterly along said parkway to a line extended easterly from 39 the terminus of Kingsbury Avenue to Grand Central Parkway, thence 40 westerly along said line extended to Kingsbury Avenue, thence westerly 41 along said avenue to a line extended southerly from the Brooklyn-Queens 42 Greenway, thence northerly along said line to the Brooklyn-Queens Green-43 way, thence northwesterly along said greenway to 69th Avenue, thence 44 southwesterly along said avenue to Springfield Boulevard, thence northwesterly along said boulevard to 67th Avenue, thence southwesterly 45 46 along said avenue to Bell Boulevard, thence southerly along said boule-47 vard to 67th Avenue, thence southwesterly along said avenue to 214th 48 Street, thence southerly along said street to 69th Avenue, thence south-49 westerly along said avenue to 210th Street, thence southeasterly along 50 said street to Long Island Motor Parkway, thence southwesterly along 51 said parkway to Hollis Hills Terrace, thence southeasterly along said 52 terrace to Union Turnpike, thence southwesterly along said turnpike to 53 170th Street, thence southerly along said street to Goethals Avenue, 54 thence southwesterly along said avenue to 150th Street, thence northwesterly along said street to Union Turnpike, thence southwesterly along said turnpike to 147th Street, thence northwesterly along said street to 56



78th Avenue, thence northeasterly along said avenue to 150th Street, thence northwesterly along said street to 75th Road, thence northeaster-2 ly along said road to 153rd Street, thence northwesterly along said 3 street to 75th Avenue, thence easterly along said avenue to Kissena 4 Boulevard, thence northwesterly along said boulevard to 73rd Avenue, 5 thence easterly along said avenue to Parsons Boulevard, thence southerly along said boulevard to 75th Avenue, thence northeasterly along said 7 avenue to 164th Street, thence northerly along said street to 65th 8 Avenue, thence westerly along said avenue to Kissena Boulevard, thence 9 southerly along said boulevard to Melbourne Avenue, thence westerly 10 along said avenue to 149th Street, thence northerly along said street to 11 Gravett Road, thence westerly along said road to Main Street, thence 12 northerly along said street to a line extended northeasterly from the 13 northern border of Mount Hebron Cemetery, thence southwesterly along 14 said line extended to the northern border of Mount Hebron Cemetery, 15 thence southwesterly along said border to the northern border of Cedar 16 Grove Cemetery, thence northerly along said border to the Mount Hebron 17 Cemetery border, thence westerly along said border to a line extended 18 southeasterly from College Point Boulevard, thence northwesterly along 19 said line extended to the Long Island Expressway, thence southwesterly 20 along said expressway to the Van Wyck Expressway, thence northerly along 21 said expressway to the unnamed access road connected to Perimeter Road, 22 thence southeasterly along said access road to 131st Street, thence 23 southeasterly along said street to Fowler Avenue, thence northeasterly 24 along said avenue to College Point Boulevard, thence northwesterly along 25 said boulevard to Pople Avenue, thence northeasterly along said avenue 26 to Saull Street, thence southeasterly along said street to Franklin 27 Avenue, thence northeasterly along said avenue to Colden Street, thence 28 southeasterly along said street to a line extended southwesterly from 29 the intersection of Cherry Avenue and Kissena Boulevard, thence 30 northeasterly along said line extended to said intersection, thence 31 southeasterly along Kissena Boulevard to 45th Avenue, thence northeasterly along said avenue to Smart Street, thence southeasterly along said 33 street to Holly Avenue, thence northeasterly along said avenue to 34 Burling Street, thence southeasterly along said street to Kalmia Avenue, 35 thence northeasterly along said avenue to Parsons Boulevard, thence southeasterly along said boulevard to Laburnum Avenue, thence easterly 37 along said avenue to Pidgeon Meadow Road, thence northwesterly along 38 said road to 46th Avenue, thence easterly along said avenue to the 39 intersection of 189th Street and 46th Road, the point of beginning. 40 26. Twenty-sixth district. In the county of Queens, that part of the 41 borough of Queens bounded by a line described as follows: Beginning at 42 the point where the Queens-Bronx county border is intersected by a line 43 extended northerly from 152nd Street, thence easterly along said border 44 to the point where Bronx, Queens, and Nassau county borders intersect, 45 thence southerly along the Nassau-Queens county border to 82nd Avenue, 46 thence southwesterly on said avenue to 264th Street, thence northwester-47 ly along said street to 79th Avenue, thence southwesterly along said 48 avenue to 262nd Street, thence northerly along said street to Union 49 Turnpike, thence northwesterly along said turnpike to 263rd Street, 50 thence northwesterly along said street to 73rd Avenue, thence southwes-51 terly along said avenue to 260th Street, thence northwesterly along said 52 street to Little Neck Parkway, thence northwesterly along said parkway 53 to Grand Central Parkway Service Road, thence southwesterly along said parkway to Commonwealth Boulevard, thence northerly on said boulevard to 55 Marathon Parkway, thence northerly along said parkway to 63rd Avenue,

48



A. 9525 49 S. 6696 thence southwesterly along said avenue to a line extended northeasterly from the northern border of Douglaston Park Golf Course, thence southwesterly along said line extended to the border of Douglaston Park Golf 3 Course, thence southwesterly along said border to 61st Avenue, thence southwesterly on said avenue to Douglaston Parkway, thence northerly 5 along said parkway to the Long Island Expressway, the southwesterly 6 along said expressway to the Brooklyn-Queens Greenway, thence northerly 7 along said greenway to Horace Harding Expressway, thence southwesterly along said expressway to 229th Street, thence northwesterly along said 9 street to 57th Road, thence southwesterly along said road to Cloverdale 10 Boulevard, thence southerly along said boulevard to 59th Avenue, thence 11 westerly along said avenue to Springfield Boulevard, thence northerly 12 along said boulevard to 58th Avenue, thence westerly along said avenue 13 to Bell Boulevard, thence northerly along said boulevard to 56th Avenue, 14 thence westerly along said avenue to 215th Street, thence northerly 15 along said street to 53rd Avenue, thence northeasterly along said avenue 16 to Bell Boulevard, thence southeasterly along said boulevard to 216th 17 Street, thence northerly along said street to 48th Avenue, thence east-18 erly along said avenue to 217th Street, thence northerly along said 19 street to 47th Avenue, thence easterly along said avenue to Springfield 20 Boulevard, thence northerly along said boulevard to 46th Avenue, thence 21 westerly along said avenue to 218th Street, thence northerly along said 22 street to Northern Boulevard, thence southwesterly along said boulevard 23 to 206th Street, thence southerly along said street to 45th Road, thence 24 southwesterly along said road to 196th Place, thence southerly along 25 said place to 46th Avenue, thence westerly along said avenue to 189th 26 Street, thence southerly along said street to Hollis Court Boulevard, 27 thence westerly along said boulevard to 164th Street, thence northerly 28 along said street to Sanford Avenue, thence easterly along said avenue 29 to 165th Street, thence northeasterly along said street to Northern 30 Boulevard, thence northwesterly along said boulevard to 164th Street, 31 thence northerly along said street to Bayside Lane, thence northeasterly 32 along said lane to 25th Drive, thence westerly along said drive to 166th 33 Street, thence northerly along said street to 23rd Avenue, thence 34 westerly along said avenue to Francis Lewis Boulevard, thence northwes-35 terly along said boulevard to 21st Avenue, thence westerly along said 36 avenue to Willets Point Boulevard, thence southwesterly along said 37 boulevard to Clintonville Street, thence northwesterly along said street 38 to 157th Street, thence southerly along said street to 21st Avenue, 39 thence westerly along said avenue to Parsons Boulevard, thence southwes-40 terly along said boulevard to 22nd Avenue, thence westerly along said 41 avenue to the Whitestone Expressway, thence northerly along said 42 expressway to 20th Avenue, thence westerly along said avenue to a line 43 extended southerly through the parking lot from the intersection of 44 142nd Street and 15th Avenue, thence northerly along said line extended 45 to the intersection of 142nd Street and 15th Avenue, thence westerly 46 along said avenue to 138th Street, thence northwesterly along said 47 street to 14th Avenue, thence easterly along said avenue to 139th 48 Street, thence northerly along said street to 13th Avenue, thence east-49 erly along said avenue to a line extended westerly from 143rd Place, 50 thence southeasterly along said line to 143rd Place, thence northeaster-51 ly along said place to 11th Avenue, thence northeasterly along said 52 avenue to Malba Drive, thence southeasterly along said drive to the 53 Whitestone Expressway exit ramp, thence northeasterly along said ramp to 54



thence easterly along said line extended to the Whitestone Expressway,

55

56

line extended easterly from 11th Avenue to the Whitestone Expressway,

thence northerly along said expressway to the Cross Island Parkway service road, thence southeasterly along said service road to the Cross Island Parkway, thence southeasterly along said parkway to 147th Street, thence northwesterly along said street to the intersection of 12th Avenue and Cross Island Parkway ramp, thence northwesterly along said ramp to 11th Avenue, thence northeasterly along said avenue to 149th Street, thence northwesterly along said street to 10th Avenue, thence 7 northeasterly along said avenue to 152nd Street, thence northerly along 8 said street to a line extended southerly from the Queens-Bronx county 9 line, thence northerly along said line extended to the Queens-Bronx 10 county line, the point of beginning. 11

27. Twenty-seventh district. In the county of Queens, that part of the 12 borough of Queens bounded by a line described as follows: Beginning at a 13 point where 65th Avenue meets 164th Street, thence southerly along said street to 75th Avenue, thence westerly along said avenue to Parsons 15 Boulevard, thence northerly along said boulevard to 73rd Avenue, thence 16 westerly along said avenue to Kissena Boulevard, thence southeasterly 17 along said boulevard to 75th Avenue, thence southwesterly along said avenue to 153rd Street, thence southeasterly along said street to 75th 19 Road, thence southwesterly along said road to 150th Street, thence 20 southeasterly along said street to 78th Avenue, thence southwesterly 21 along said avenue to 147th Street, thence southeasterly along said 22 street to Union Turnpike, thence southwesterly along said turnpike to 23 Main Street, thence southeasterly along said street to Grand Central 24 Parkway, thence easterly along said parkway to Daniels Street, thence 25 southerly along said street to Hoover Avenue, thence westerly along said 26 avenue to Lander Street, thence southeasterly along said street to 27 Pershing Crescent, thence southeasterly along said crescent to 84th 28 Drive, thence southwesterly along said drive to Manton Street, thence southeasterly along said street to 139th Street, thence southerly along 30 said street to Hillside Avenue, thence southwesterly along said avenue 31 to Queens Boulevard, thence southeasterly along said boulevard to Jamai-32 ca Avenue, thence westerly along said avenue 121st Street, thence south-33 erly along said street to a line extended northeasterly from the Long 34 Island Railroad to Jamaica Avenue, thence southwesterly along said line 35 to said railroad, thence northwesterly along said railroad to the inter-36 section of Jamaica Avenue and Lefferts Boulevard, thence northerly along 37 said boulevard to Babbage Street, thence northwesterly along said street 38 to Hillside Avenue, thence northeasterly along said avenue to Lefferts 39 Boulevard, thence northwesterly along said boulevard to 84th Avenue, thence westerly along said avenue to 118th Street, thence northwesterly 41 along said street to Metropolitan Avenue, thence northwesterly along 42 said avenue to Audley Street, thence northeasterly along said street to 43 Grenfell Street, thence northwesterly along said street to 82nd Avenue, 44 thence northeasterly along said street Kew Gardens Road, thence south-45 easterly along said road to 82nd Avenue, thence northeasterly along said 46 avenue to Queens Boulevard, thence northwesterly along said boulevard to 47 112th Street, thence northwesterly along said street to 70th Road, 48 thence northeasterly along said road to 113th Street, thence northwes-49 terly along said street to Jewel Avenue, thence southwesterly along said 50 avenue to 112th Street, thence northwesterly along said street to 69th thence southwesterly along said road to 110th Street, thence 52 northwesterly along said street to 65th Road, thence southwesterly along 53 said road to 99th Street, thence northwesterly along said street to 63rd Avenue, thence northeasterly along said avenue to 102nd Street, thence 55 northeasterly along said street to 62nd Avenue, thence northeasterly



s. 6696 51 A. 9525

along said avenue to Yellowstone Boulevard, thence southeasterly along 1 said boulevard until 62nd Drive, thence northeasterly along said drive 2 to 108th Street, thence northwesterly along said street to 62nd Avenue, 3 thence northeasterly along said avenue to pedestrian bridge, thence 4 northwesterly along said bridge to the Long Island Expressway exit ramp, thence northeasterly along said expressway to the Grand Central Parkway, 6 thence northwesterly along said parkway to the Exit (9P) ramp, thence 7 easterly along said ramp to Perimeter Road, thence southerly along said 8 road to United Nations Avenue N, thence northeasterly along said avenue 9 to Avenue of the Americas, thence northeasterly along said avenue to New 10 York Avenue, thence northeasterly along said avenue to Perimeter Road, 11 thence westerly along said road to Grand Central Parkway, thence 12 northwesterly along said Parkway to Roosevelt Avenue, thence northeast-13 erly along said avenue to 126th Street, thence northwesterly along said 14 street to Flushing Bay shore line to where it meets a line extended 15 southeasterly from the Bronx County/Queens County line, thence northwes-16 terly along said line to the Bronx County/Queens County line, thence 17 northeasterly along said line to a point where it intersects with a line extended northerly from Powell's Cove Shoreline, thence westerly along 19 said shoreline to 152nd Street, thence southerly along said street to 20 21 the end of said street, thence southerly along 152nd Street to 10th Avenue, thence southwesterly along said avenue to 149th Street, thence southeasterly along said street to 11th Avenue, thence southwesterly 23 along said avenue to the service road of the Cross Island Parkway, 24 thence southerly along said parkway to 147th Street, thence southerly 25 along said street to Cross Island Parkway, thence northwesterly along 26 said parkway to the Whitestone Expressway, thence northwesterly along 27 said expressway to the service u-turn, thence southerly along said 28 expressway to the Whitestone Expressway Service Road, thence southerly 29 along said road to Malba Drive, thence northerly along said drive to 30 11th Avenue, thence westerly along said avenue to 143rd Place, thence 31 southeasterly along said place to a point where said place intersects 32 with a line extended southeasterly from 13th Avenue, thence northwester-33 ly along said line to said avenue, thence westerly along said avenue to 34 139th Court, thence southerly along said court to 14th Avenue, thence westerly along said avenue to 138th Street, thence southerly along said 36 street to 15th Avenue, thence easterly along said avenue to 142nd Street 37 where it intersects with line extended northerly from 20th Avenue to 38 said street, thence southerly along said line to said avenue, thence 39 easterly on said avenue to the Whitestone Expressway, thence southerly 40 41 along said expressway to the VanWyck Expressway, thence southeasterly along said expressway to the Long Island Expressway, thence easterly 42 43 along said expressway to the point where it intersects with a line extended northwesterly from 135th Street to said expressway, thence 44 easterly along said line to 135th Street, thence southerly along said 45 street to the boarder of Ceder Grove cemetery, thence along said boarder 46 to Main Street, thence southerly along said street to Gravitt Road, 47 thence easterly along said road to 149th Street, thence southerly along 48 said street to Melbourne Avenue, thence easterly along said avenue to 49 Kissena Boulevard, thence northerly along said boulevard to 65th Avenue, 50 thence easterly along said avenue to its intersection with 164th Street, the point of the beginning. 52

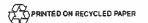
28. Twenty-eighth district. In the county of Queens, that part of the borough of Queens bounded by a line described as follows: Beginning at a point where Metropolitan Avenue meets Fresh Pond Road, thence easterly along said road to train tracks, thence northerly along said train

53

54

55

56



tracks to 69th Street, thence southerly along said street to Juniper Valley Road, thence easterly along said road to 69th Place, thence northerly along said place to Juniper Boulevard South, thence northeasterly along said boulevard to 75th Place, thence southerly along said place to Furmanville Avenue, thence easterly along said avenue to Woodhaven Boulevard, thence northerly along said boulevard to 62nd Road, 6 thence northeasterly along said road to Alderton Street, thence 7 northwesterly along said street to Woodhaven Boulevard, thence northerly along said boulevard to Booth Street, thence easterly along said street 9 to Eliot Avenue, thence northeasterly along said avenue to Queens Boule-10 vard, thence northwesterly along said boulevard to I-495, thence 11 northeasterly along said interstate to Junction Boulevard, thence south-12 erly along said boulevard to Queens Boulevard, thence southeasterly 13 along said boulevard to 63rd Road, thence northeasterly along said road to 99th Street, thence southerly along said street to 65th Road, thence 15 easterly along said road to 110th Street, thence southeasterly along said street to 69th Road, thence easterly along said road to 112th 17 Street, thence southeasterly along said street to Jewel Avenue, thence 18 easterly along said avenue to 113th Street, thence southeasterly along 19 said street to 70th Road, thence westerly along said road to 112th 20 Street, thence southerly along said street to Queens Boulevard, thence 21 southeasterly along said boulevard to 82nd Avenue, thence southwesterly 22 along said avenue to Kew Gardens Road, thence northerly along said road 23 to 82nd Avenue, thence southwesterly along said avenue to Grenfell 24 Street, thence southeasterly along said street to Audley Street, thence 25 southwesterly along said street to Metropolitan Avenue, thence south-26 easterly along said avenue to 118th Street, thence southeasterly along 27 said street to 84th Avenue, thence easterly along said avenue to 28 Lefferts Boulevard, thence southeasterly along said boulevard to Hillside Avenue, thence southwesterly along said avenue to Babbage Street, 30 thence southeasterly along said street to Lefferts Boulevard, thence southerly along said boulevard to Jamaica Avenue, thence southwesterly 32 along said avenue to 102nd Street, thence northerly along said street to 33 Park Lane. South, thence easterly along said lane to Freedom Drive, 34 thence northwesterly along said drive to Myrtle Avenue, thence westerly 35 along said avenue to 84th Street, thence northerly along said street to 36 78th Avenue, thence Westerly along said avenue to 83rd Street, thence 37 northerly along said street to 77th Avenue, thence westerly along said 38 avenue to 82nd Street, thence southerly along said street to 78th 39 Avenue, thence westerly along said avenue to 81st Street, thence south-40 erly along said street to Myrtle Avenue, thence westerly along said 41 avenue to 73rd Place, thence northerly along said place to Long Island 42 Rail Road train tracks, thence westerly along said train tracks to a 43 point adjacent to 71st Place, thence southerly along a line extended to 44 a point where 70th Avenue meets 71st Place, thence westerly along said 45 place to 69th Street, thence northerly along said street to Otto Road, 46 thence westerly along said road to 67th Street, thence southerly along 47 said street to 70th Avenue, thence westerly along said avenue to Otto 48 Road, thence southwesterly along said road to Cypress Hill Street, 49 thence northwesterly along said street to Shaler Avenue, thence norther-50 ly along said avenue to 64th Street, thence northwesterly along said street to 68th Avenue, thence westerly along said avenue to Fresh Pond 52 Road, thence northerly along said road to Gates Avenue, thence easterly along said avenue to 64th Street, thence northerly along said street to Traffic Avenue, thence northwesterly along said avenue to Menahan 55 Street, thence southwesterly along said street to Fresh Pond Road,



53 S. 6696

thence northerly along said road to a point where said road intersects 1 Metropolitan Avenue, the point of beginning. 2

29. Twenty-ninth district. In the county of Queens, that part of the 3 borough of Queens bounded by a line described as follows: Beginning at a 4 point where 162nd Street intersects with 86th Road, thence northeasterly 5 along said road to 164th Street, thence southerly along said street to 6 86th Road, thence northeasterly along said road to 165th Street, thence 7 southeasterly along said street to Hillside Avenue, thence northeasterly 8 along said avenue to 165th Street, thence southerly along said street to 9 89th Avenue, thence northeasterly along said avenue to Merrick Boule-10 vard, thence northwesterly along said boulevard to 88th Avenue, thence 11 northeasterly along said avenue to 170th Street, thence southeasterly 12 along said street to 89th Avenue, thence northeasterly along said avenue 13 to 171st Street, thence northwesterly along said street to Hillside 14 Avenue, thence northeasterly along said avenue to Wexford Terrace, 15 thence northeasterly along said terrace to Dalny Road, thence southerly 16 along said road to Hillside Avenue, thence northeasterly along said 17 avenue to 204th Street, thence southeasterly along said street to 89th 18 Avenue, thence northeasterly along said avenue to 206th Street, thence 19 southeasterly along said street to Jamaica Avenue, thence northwesterly 20 along said avenue to 202nd Street, thence southeasterly along said 21 street to 201st Street, thence southwesterly along said street to the 22 Long Island Railroad Tracks, thence easterly along said tracks to 202nd 23 Street, thence southerly along said street to 99th Avenue, thence south-24 westerly along said avenue to a point where the Long Island Railroad 25 Tracks meet 99th Avenue and Farmers Boulevard, thence southwesterly 26 along the Long Island Railroad tracks to Liberty Avenue, thence easterly 27 along said avenue to 104th Avenue, thence northwesterly along said 28 avenue to 184th Street, thence southerly along said street to Liberty 29 Avenue, thence southeasterly along said avenue to Farmers Boulevard, 30 thence westerly along said boulevard to 113th Road, thence southwesterly 31 along said road to Murdock Avenue, thence southwesterly along said 32 avenue to Dunkirk Street, thence southeasterly along said street to 33 Newburg Street, thence southerly along said street to Linden Boulevard, 34 thence northeasterly along said boulevard to 197th Street, thence 35 northwesterly along said street to 116th Avenue, thence northeasterly 36 along said avenue to 198th Street, thence southeasterly along said 37 street to Linden Boulevard, thence southwesterly along said boulevard to 38 198th Street, thence southeasterly along said street to 118th Avenue, 39 40 thence northeasterly along said avenue to 199th Street, thence southeasterly along said street to 120th Avenue, thence northeasterly along 41 said avenue to 200th Street, thence southeasterly along said street to 42 Nashville Boulevard, thence northeasterly along said boulevard to 121st 43 Avenue, thence southeasterly along said avenue to Francis Lewis Boule-44 vard thence southeasterly along said boulevard to 121st Avenue, thence 45 southeasterly along said avenue to its terminus, thence northwesterly to 46 a point on a line extended from the Nassau/Queens county border to the 47 intersection of 121st Street and 237th Street, thence southeasterly 48 along said line extended to the Nassau/Queens county border, thence 49 southwesterly along said county border extended southeasterly from 50 Huxley Street, thence northwesterly along said line extended to Huxley 51 Street, thence northwesterly along said street to 243rd Street, thence 52 northeasterly along said street to Newhall Avenue, thence southeasterly 53 along said avenue to 249th Street, thence northeasterly along said 54 street to 145th Avenue, thence northwesterly along said avenue to 243rd 55 Street, thence northeasterly along said street to 144th Avenue, thence 56



southeasterly along said avenue to 249th Street, thence northeasterly 1 along said street to Wheeler Avenue, thence northwesterly along said avenue to 241st Street, thence northeasterly along said street to 141st 3 Avenue, thence northwesterly along said avenue to Brookville Boulevard, thence northeasterly along said boulevard to Southern Parkway, thence 5 northwesterly along said parkway to Laurelton Parkway, thence northwes-6 terly along said parkway to North Conduit Avenue, thence westerly along 7 said avenue to Springfield Boulevard, thence northeasterly along said 8 boulevard to 144th Avenue, thence northwesterly along said avenue to 9 184th Street, thence northerly along said street to 143rd Avenue, thence 10 northwesterly along said avenue to Farmers Boulevard, thence northeast-11 erly along said boulevard to 134th Avenue, thence northeasterly along 12 said avenue to Thurston Street, thence southeasterly along said street 13 to 137th Avenue, thence northeasterly along said avenue to Belknap 14 Street, thence northwesterly along said street to Merrick Boulevard, 15 thence northwesterly along said boulevard to Baisley Boulevard, thence 16 southwesterly along said boulevard to Marsden Street, thence northwes-17 terly along said street to 119th Avenue, thence northeasterly along said 18 avenue to Merrick Boulevard, thence northwesterly along said boulevard 19 to 110th Road, thence southwesterly along said road to 169th Street, 20 thence northwesterly along said street to 169th Place, thence northwes-21 terly along said place to 108th Drive, thence northeasterly along said 22 drive to Merrick Boulevard, thence northwesterly along said boulevard to 23 105th Avenue, thence northeasterly along said avenue to 169th Street, 24 thence northerly along said street to 104th Avenue, thence southwesterly 25 along said avenue to Merrick Boulevard, thence northwesterly along said boulevard to a line extended northeasterly from the intersection of 27 165th Street and South Road, thence southwesterly along said line 28 extended to South Road, thence southwesterly along said road to Guy R. 29 Brewer Boulevard, thence northwesterly along said boulevard to Jamaica 30 Avenue, thence northeasterly along said avenue to 163rd Street, thence 31 northwesterly along said street to Hillside Avenue, thence southwesterly 32 along said avenue to 162nd Street, thence southwesterly along said 33 street to the intersection of 162nd Street and 86th Road, the point of 34 35 beginning. Thirtieth district. In the county of Queens, that part of the 36 borough of Queens bounded by a line described as follows: Beginning at a 37 point where 30th Avenue intersects with 57th Street, thence southwester-38 ly along 57th Street to 31st Avenue, thence southwesterly along said avenue to 55th Street, thence southerly along said street to 32nd 40 Avenue, thence easterly along said avenue to 57th Street, thence south-41 erly along said street to Broadway, thence southeasterly along Broadway 42 to 60th Street, thence southwesterly along said street to 39th Avenue, 43 thence southeasterly along said avenue to 61st Street, thence southwes-44 terly along said street to Woodside Avenue, thence southeasterly along 45 said avenue to 63rd Street, thence southwesterly along said street to 46 Hicks Drive, thence southeasterly along said drive to 64th Street, 47 thence southwesterly along said street to 43rd Avenue, thence southeast-48 erly along said avenue to 65th Street, thence southwesterly along said 49 street to Laurel Hill Boulevard, thence northeasterly along said boule-50 vard to 65th Place, thence southerly along said place to Laurel Hill 51 Boulevard, thence northeasterly along said boulevard to 67th Street, 52 thence southerly along said street to 49th Avenue, thence easterly along 53 said avenue to 69th Street, thence southerly along said street to 51st 54 Avenue, thence northeasterly along said avenue to 69th Place, thence 55 southerly along said place to Calamus Avenue, thence easterly along said



avenue to 72nd Place, thence northerly along said place to 51st Drive, thence southeasterly along said drive to 74th Street, thence southeasterly along said street to Calamus Avenue, thence southeasterly along 3 said avenue to 84th Street, thence southeasterly along said street to 56th Avenue, thence northeasterly along said avenue to Madison Street, 5 thence northwesterly along said street to 55th Road, thence northeaster-6 ly along said road to 85th Street, thence southeasterly along said 7 street to 56th Avenue, thence a line extended southwesterly from the terminus of 56th Avenue, thence northeasterly along said line extended 9 to the Long Island Railroad, thence southeasterly along said railroad to 10 the Queens Midtown Expressway, thence northeasterly along said express-11 way to off ramp exit 19, thence southeasterly along said exit to Woodha-12 ven Boulevard, thence southwesterly along said boulevard to Alderton 13 Street, thence southeasterly along said street to 62nd Road, thence 14 southwesterly along said road to Woodhaven Boulevard, thence southeast-15 erly along said boulevard to Furmanville Avenue, thence southwesterly 16 along said avenue to 75th Place, thence northwesterly along said place 17 to Juniper Boulevard South, thence southwesterly along said boulevard to 18 69th Place, thence southwesterly along said place to 69th Street, thence southeasterly along said street to the New York Central Railroad tracks, 20 thence southwesterly along said tracks to Metropolitan Avenue, thence 21 22 westerly along said avenue to Mount Olivet Crescent, thence northwesterly along said crescent to 62nd Avenue, thence southwesterly along said 23 avenue to Fresh Pond Road, thence northwesterly along said road to Elli-24 ot Avenue, thence southwesterly along said avenue to 60th Lane, thence 25 northwesterly along said lane to 60th Drive, thence northwesterly along 26 said drive to 60th Street, thence northwesterly along said street to 27 Drive, thence northeasterly along said drive to 60th Lane, thence 28 northwesterly along said lane to Flushing Avenue, thence northeasterly 29 along said avenue to 61st Street, thence northwesterly along said street 30 to 57th Road, thence westerly along said road to 59th Street, thence 31 northerly along said street to Maspeth Avenue, thence southwesterly 32 33 along said avenue to 58th Place, thence northerly along said place to 56th Drive, thence westerly along said drive to Maurice Avenue, thence 34 southwesterly along said avenue to 56th Terrace, thence northwesterly 35 along said terrace to Maspeth Avenue, thence southwesterly along said 36 avenue to Rust Street, thence northwesterly along said street to 50th 37 38 Street, thence northerly along said street to a line extended easterly from the terminus of 55th Road, thence westerly along said line extended 39 to 48th Street, thence northerly along said street to 55th Avenue, 40 thence northwesterly along said avenue to 46th Street, thence northeast-41 42 erly along said street to 54th Avenue, thence easterly along said avenue to 50th Street, thence northerly along said street to the Queens Midtown 43 44 Expressway, thence northwesterly along said expressway to the 48th 45 Street on ramp to the expressway, thence northwesterly along said ramp to the Brooklyn-Queens Expressway South, thence westerly along said 46 47 expressway to a line extending southerly from 45th Street, thence northerly along said line extended to 45th Street, thence northerly along 48 49 said street to 50th Avenue, thence easterly along said avenue to 48th Street, thence northerly along said street to 48th Avenue, thence east-50 erly along said avenue to 49th Street, thence northerly along said 51 52 street to Queens Boulevard where it intersects with a line extended southeasterly from Joe Sabba Park, thence northwesterly along said line 53 54 extended to said park to a line extended southwesterly from the intersection of 49th Street and Roosevelt Avenue, thence northeasterly along 55 said line extended to said street, thence northerly along said street to 56



56

48th Street, thence northwesterly along said street to 39th Avenue, thence westerly along said avenue to Barnett Avenue, thence southwesterly along said avenue to 43rd Street, thence southerly along said street 3 to 43rd Avenue, thence westerly along said avenue to 40th Street, thence northerly along said street to Skillman Avenue, thence westerly along 5 said avenue to 39th Street, thence northerly along said street to Northern Boulevard, thence southwesterly along said boulevard to 37th Street, 7 thence northerly along said street to 37th Avenue, thence northwesterly 8 along said avenue to 35th Street, thence northeasterly along said street 9 to 36th Avenue, thence northwesterly along said avenue to 32nd Street, 10 thence southwesterly along said street to 37th Avenue, thence northwes-11 terly along said avenue to 31st Street, thence southwesterly along said 12 street to 38th Avenue, thence northwesterly along said avenue to 30th 13 Street, thence southwesterly along said street to 39th Avenue, thence 14 southeasterly along said avenue to 31st Street, thence southwesterly 15 along said street to 40th Avenue, thence northwesterly along said avenue 16 to 27th Street, thence northeasterly along said street to 38th Avenue, 17 thence northwesterly along said avenue to 24th Street, thence northeast-18 erly along said street to 37th Avenue, thence southeasterly along said 19 avenue to 25th Street, thence northeasterly along said street to 35th 20 Avenue, thence northwesterly along said avenue to 24th Street, thence 21 northeasterly along said street to 34th Avenue, thence southeasterly 22 along said avenue to 29th Street, thence southwesterly along said street 23 to 35th Avenue, thence southeasterly along said avenue to 30th Street, 24 thence northeasterly along said street to 34th Avenue, thence southeast-25 erly along said avenue to 31st Street, thence southwesterly along said 26 street to 35th Avenue, thence southeasterly along said avenue to 35th 27 Street, thence northeasterly along said street to 34th Avenue, thence 28 southeasterly along said avenue to 31st Street, thence southwesterly 29 along street to 35th Avenue, thence southeasterly along said avenue to 30 38th Street, thence northeasterly along said street to Broadway, thence 31 northwesterly along Broadway to 37th Street, thence northeasterly along 32 said street to 31st Avenue, thence southeasterly along said avenue to 33 41st Street, thence northeasterly along said street to Newtown Road, thence southeasterly along said road to 31st Avenue, thence southeaster-35 ly along said avenue to 44th Street, thence southwesterly along said 36 street to Northern Boulevard, thence northeasterly along said boulevard 37 to 47th Street, thence northeasterly along said street to Broadway, thence southeasterly along Broadway to 48th Street, thence northeasterly 39 along said street to 31st Avenue, thence northwesterly along said avenue 40 to 47th Street, thence northeasterly along said street to 30th Avenue, 41 thence southeasterly along said avenue to 57th Street, the point of 42 43 beginning. 31. Thirty-first district. In the county of Queens, that part of the 44 borough of Queens bounded by a line described as follows: Beginning at 45 intersection of 104th Street and Rockaway Boulevard, thence 46 northwesterly along said street to Liberty Avenue, thence northeasterly 47 along said avenue to 114th Street, thence southeasterly along said 48 street to 107th Avenue, thence northeasterly along said avenue to 126th 49 Street, thence southeasterly along said street to 109th Avenue, thence 50 northeasterly along said avenue to 131st Street, thence southeasterly 51 along said street to Linden Boulevard, thence northeasterly along said 52 boulevard to the Van Wyck Expressway State Road West, thence southeast-53 erly along said road to a line extending northeasterly from 115th Avenue 54 to Interstate Route 678, thence northeasterly along said line extended 55 to said interstate, thence southeasterly along said interstate to Rocka-



way Boulevard, thence southeasterly along said boulevard to 142nd Street, thence southerly along said street to 135th Avenue, thence southeasterly along said avenue to North Conduit Avenue, thence easterly along said avenue to Laurelton Parkway, thence southwesterly along said parkway to Southern Parkway, thence southeasterly along said parkway to Brockville Boulevard, thence southwesterly along said boulevard to 141st 6 Avenue, thence southeasterly along said avenue to 241st Street, thence 7 southwesterly along said street to Weller Avenue, thence southeasterly 8 along said avenue to 249th Street, thence southwesterly along said 9 street to 144th Avenue, thence northwesterly along said avenue to 243rd 10 Street, thence southwesterly along said street to 145th Avenue, thence 11 southeasterly along said avenue to 249th Street, thence southwesterly 12 along said street to Newhall Avenue, thence northwesterly along said 13 avenue to 243rd Street, thence southwesterly along said street to Huxley 14 Street, thence southeasterly along said street to a point extending from 15 Huxley Street to the Queens/Nassau county line, thence southeasterly 16 along said county line to the Long Island Railroad, thence southwesterly 17 along said railroad to a line extended along said railroad to Brunswick 18 Avenue line extended to a line extended northwesterly from Brunswick 19 Avenue, thence northeasterly along said avenue to Wheatley Avenue, 20 thence southeasterly along said avenue to Central Avenue, thence south-21 westerly along said avenue to Mott Avenue, thence northwesterly along 22 said avenue to Beach 21st Street, thence southwesterly along said street 23 to Cornaga Avenue, thence easterly along said avenue to Beach 20th 24 Street, thence southerly along said street to Plainview Avenue, thence 25 northwesterly along said avenue to Fernside Place thence southwesterly 26 along said place to Edgemere Avenue, thence southwesterly along said 27 avenue to Watjean Court, thence southwesterly along said court to 28 Seagirt Boulevard, thence westerly along said boulevard to Beach 29th 29 Street, thence northerly along said street to Deerfield Road, thence 30 westerly along said road to Beach 30th Street, thence northerly along said street to Brookhaven Avenue, thence southwesterly along said avenue 32 to a line extended southeasterly from Rockaway Freeway, thence northwes-33 terly on said line extended to said freeway, thence southwesterly along 34 said freeway to Bay 32nd Street, thence northwesterly along said street 35 to Dwight Avenue, thence northeasterly along said avenue to Hartman 36 Lane, thence southeasterly along said lane to Ocean Crest Boulevard, 37 thence northeasterly along said boulevard to Dickens Street, thence 38 northerly along said street to Mott's Basin, thence along said shoreline 39 40 to Beach 35th Street, thence southerly along said street to Rockaway Freeway, thence southwesterly along said freeway to Beach 38th Street, 41 thence southerly along said street to Edgemere Avenue, thence southwes-42 terly along said avenue to Beach 41st Street, thence northerly along 43 said street to Rockaway Beach Boulevard, thence westerly along said boulevard to Beach 48th Street, thence northerly along said street to 45 Beach Channel Drive, thence westerly along said drive to Beach 53rd 46 Street, thence southerly along said street to Rockaway Beach Boulevard, 47 thence westerly along said boulevard to Beach 56th Street Place, thence 48 southerly along said place to Boardwalk, thence southwesterly along said 49 boardwalk to a line extended southerly from Beach 62nd Street, thence 50 northerly along said line extended to Beach 62nd Street, thence norther-51 ly along said street to Larkin Avenue, thence westerly along said 52 avenue, avenue becomes Rockaway Beach Boulevard, thence southwesterly along said boulevard to Beach 84th Street, thence southerly along said street to Holland Avenue, thence southwesterly along said avenue to 55 Beach 90th Street, thence northwesterly along said street to Rockaway 56



Freeway, thence northeasterly along said freeway to Beach 87th Street, thence southerly along said street to Rockaway Beach Boulevard, thence easterly along said boulevard to Beach 86th Street, thence northerly 3 along said street to the Rockaway Freeway, thence northeasterly along said freeway to Beach 85th Street, thence northerly along said street to 5 Beach Channel Drive, thence westerly along said drive to Beach 86th 6 Street, thence northerly along said street to the shoreline, thence 7 northeasterly along said shoreline to a line extending northwesterly 8 from Beach 4th Street, thence southeasterly along said line to its 9 intersection with said street, thence along a line extended northerly 10 from Beach 84th Street to the shoreline, thence northerly along said 11 shoreline to the NYC MTA A-line, thence northeasterly along said tracks 12 to its intersection with the shoreline, thence northwesterly along said 13 shoreline to its intersection with NYC MTA railroad, thence northwester-14 ly along said tracks to a line extended from said tracks to the shoreline, thence northerly along the shoreline to its intersection with the 16 NYC MTA railroad tracks, thence northerly along said tracks to a line 17 extending from said tracks to South Conduit Avenue, thence northwesterly 18 along said avenue to its intersection with the NYC MTA railroad, thence 19 northwesterly along said railroad to North Conduit Avenue, thence 20 northeasterly along said avenue, thence easterly along said avenue to 21 114th Street, thence northeasterly along said street to Rockaway Boule-22 vard, thence northwesterly along said boulevard to 104th Street, the 23 point and place of beginning. 24

32. Thirty-second district. In the county of Queens, that part of the 25 borough of Queens bounded by a line described as follows: Beginning at a point where Hillside Avenue and 163rd Street meet, thence southeasterly 27 along said street to Jamaica Avenue, thence southwesterly along said 28 avenue to Guy R. Brewer Boulevard, thence southeasterly along said 29 boulevard to South Road, thence northeasterly along said road to a line extending from South Road to Merrick Boulevard, thence northeasterly 31 along said line to Merrick Boulevard, thence southeasterly along said 32 boulevard to 104th Street, thence northeasterly along said street to 33 169th Street, thence southeasterly along said street to 105th Avenue, 34 thence southwesterly along said avenue to Merrick Boulevard, thence 35 southeasterly along said boulevard to 108th Drive, thence southwesterly 36 along said drive to 169th Place, said place becomes 169th Street, thence 37 southeasterly along said street to 110th Road, thence northeasterly 38 along said road to Merrick Boulevard, thence southeasterly along said 39 boulevard to 119th Avenue, thence southwesterly along said avenue to 40 Marsden Street, thence southeasterly along said street to Baisley Boule-41 vard, thence northeasterly along said boulevard to Merrick Boulevard, 42 thence southeasterly along said boulevard to Belknap Street, thence 43 southeasterly along said street to 137th Avenue, thence southwesterly 44 along said avenue to Thurston Street, thence northwesterly along said 45 street to 134th Avenue, thence southwesterly along said avenue to Farm-46 ers Boulevard, thence southwesterly along said boulevard to 143rd 47 Avenue, thence southeasterly along said avenue to 184th Street, thence 48 southwesterly along said street to 144th Avenue, thence southeasterly 49 along said avenue to Springfield Boulevard, thence southwesterly along 50 said boulevard to North Conduit Avenue, thence westerly along said 51 avenue to 135th Avenue, thence northwesterly along said avenue to 142nd Street, thence northwesterly along said street to Rockaway Boulevard, 53 thence northwesterly along said boulevard to the VanWyck Expressway, 54 thence northwesterly along said expressway to 115th Avenue, thence 55 southwesterly along said avenue to the VanWyck Expressway State Road



West, thence northwesterly along said road to Linden Boulevard , thence southwesterly along said boulevard to 131st Street, thence northwesterly along said street to 103rd Avenue, thence southwesterly along said avenue to 130th Street, thence northwesterly along said street to 101st Avenue, thence southwesterly along said avenue to 130th Street, thence northwesterly along said street to 95th Avenue, thence northeasterly 6 along said avenue to 134th Street, thence westerly along said street to 7 Atlantic Avenue, thence northeasterly along said avenue to VanWyck Expressway State Road West, thence northwesterly along said road to a 9 point where The VanWyck Expressway State Road West crosses the BMT 10 Jamaica Line Railroad, thence easterly along said railroad to VanWyck 11 Expressway, thence northwesterly along said expressway to a point where 12 said expressway crosses the Long Island Railroad, thence easterly along 13 said railroad to VanWyck Expressway State Road East, thence northwester-14 ly along said road to Archer Avenue, thence northeasterly along said 15 avenue to 139th Street, thence northwesterly along said street to 91st 16 Avenue, thence southwesterly along said avenue to 138th Place, thence 17 northwesterly along said place to 90th Avenue, thence northeasterly 18 along said avenue to 143rd Street, thence northwesterly along said 19 street to Jamaica Avenue, thence southeasterly along said avenue to 20 144th Street, thence northeasterly along said street to 87th Road, 21 thence northeasterly along said road to 148th Street, thence southeast-22 erly along said street to Hillside Avenue, thence northeasterly along 23 said avenue to 153rd Street, thence southeasterly along said street to 24 88th Avenue, thence northeasterly along said avenue to Parsons Boule-25 vard, thence northwesterly along said boulevard to Hillside Avenue, 26 thence northeasterly along said avenue to 163rd Street, the point and 27 28 place of beginning.

29 33. Thirty-third district. In the county of Queens, that part of the borough of Queens bounded by a line described as follows: Beginning at 30 the point where the Queens/Nassau county border intersects a line extended easterly from 82nd Avenue, thence southwesterly along said 32 33 border to a line extended southeasterly from 121st Avenue thence 34 northwesterly along said line to said street, thence northwesterly on said street to Nashville Boulevard, thence southwesterly along said 35 boulevard to 200th Street, thence northwesterly along said street to 36 37 120th Avenue, thence southwesterly along said avenue to 199th Street, 38 thence northwesterly along said street to 118th Avenue, thence southwes-39 terly along said avenue to 198th Street, thence northwesterly along said 40 street to Linden Boulevard, thence northeasterly along said boulevard to 198th Street, thence northwesterly along said street to 116th Avenue, 41 thence southwesterly along said avenue to 197th Street, thence south-42 easterly along said street to Linden Boulevard, thence southwesterly 43 along said boulevard to Newburg Street, thence northeasterly along said 44 street to Dunkirk Street, thence northwesterly along said street to 45 Murdock Avenue, thence northeasterly along said avenue to 113th Road, 46 thence northeasterly along said road to Famers Boulevard, thence 47 48 northwesterly on said boulevard to Liberty Avenue, thence northwesterly 49 along said avenue to 184th Street, thence northerly along said street to 50 104th Avenue, thence westerly along said avenue to Liberty Avenue, thence westerly along said avenue to a point where Dunkirk Street meets 51 a line extended southwesterly from a point on the MTA tracks halfway 52 53 between 183rd Place and 184th Street, thence northeasterly along said line to the MTA tracks, thence easterly along the MTA tracks to 99th 54 Avenue, thence northeasterly along said avenue to 202nd Street, thence 55 northwesterly along said street to a point where the MTA tracks inter-



sect a line extended southeasterly from 201st Street, thence northwesterly along said line to said street, thence northeasterly along said street to 202nd Street, thence northwesterly along said street to Jamaica Avenue, thence easterly along said avenue to Francis Lewis Boulevard, thence northwesterly along said boulevard to 89th Avenue, thence south-5 westerly along said avenue to 204th Street, thence northwesterly along said street to Hillside Avenue, thence northeasterly along said avenue 7 to Francis Lewis Boulevard, thence northwesterly along said boulevard to 8 Whitehall Terrace, thence northeasterly along said terrace to a line 9 extended southeasterly from the intersection of Grand Central Parkway 10 and Clearview Expressway, thence northwesterly along said line to said 11 intersection where it intersects with a line extended northwesterly from 12 the intersection of 212th Street and Whitehall Terrace, thence south-13 easterly along said line to said terrace, thence northeasterly along said terrace to 214th Street, thence southeasterly along said street to Hillside Avenue, thence northeasterly along said avenue to Braddock 16 Avenue, thence southeasterly along said avenue to Winchester Boulevard, 17 thence northeasterly along said boulevard to 87th Avenue, thence easter-18 ly along said avenue to 235th Court, thence northerly along said court 19 to Hillside Avenue, thence easterly along said avenue to Cross Island 20 Expressway, thence northerly along said expressway to a line extended northwesterly from the intersection of Commonwealth Boulevard and 82nd 22 Avenue, thence southeasterly along said line to said avenue, thence 23 northeasterly along said avenue to 262nd Street, thence northerly along 24 said street to 81st Avenue, thence easterly along said avenue to 264th 25 Street, thence southeasterly along said street to 82nd Avenue, thence 26 northeasterly along said avenue to the Queens/Nassau county border, the 27 point of the beginning. 28 34. Thirty-fourth district. That part of the county of Queens, in the 29 borough of Queens, bounded by a line described as follows: Beginning at 30 a point where 77th Street meets 24th Avenue, thence easterly along said 31 avenue to 82nd Street, thence southerly along said street to 25th 32 Avenue, thence easterly along said avenue to Astoria Boulevard, thence 33 34

southeasterly along said boulevard to 90th Street, thence southerly along said street to 30th Avenue, thence southeasterly along said avenue 35 to 94th Street, thence southerly along said street to Junction Boule-36 vard, thence southeasterly along said boulevard to Northern Boulevard, 37 thence easterly along said boulevard to 96th Street, thence southerly 38 along said street to 34th Avenue, thence easterly along said avenue to 39 98th Street, thence southerly along said street to 37th Avenue, thence 40 northeasterly along said avenue to 101st Street, thence southeasterly 41 along said street to a line extended northwesterly from 39th Avenue to 42 101st Street, thence southeasterly along said line extended to 39th 43 Avenue, thence southwesterly along said avenue to 99th Street, thence 44 southerly along said street to Roosevelt Avenue, thence southeasterly 45 along said avenue to the intersection of 102nd Street and Spruce Street, 46 thence southwesterly along said street to 100th Street, thence south-47 easterly along said street to 41st Avenue, thence southwesterly along 48 said avenue to Junction Boulevard, thence northerly along said boulevard 49 to 41st Avenue, thence southwesterly along said avenue to 95th Street, 50 thence northerly along said street to 40th Drive, thence westerly along 51 said drive to 94th Street, thence southerly along said street to Benham 52 Street, thence northwesterly along said street to Whitney Avenue, thence 53 southwesterly along said avenue to Denman Street, thence northwesterly along said street to Elmhurst Avenue, thence southwesterly along said 55 avenue to Elbertson Street, thence northwesterly along said street to



Britton Avenue, thence southwesterly along said avenue to Forley Street, 1 thence northwesterly along said street to a line extended southeasterly 2 from Roosevelt Avenue, thence northwesterly along said line extended to 3 Roosevelt Avenue, thence easterly along said avenue to 85th Street, 4 thence northerly along said street to 37th Avenue, thence westerly along said avenue to 84th Street, thence northerly along said street to 35th 6 Avenue, thence westerly along said avenue to 74th Street, thence south-7 erly along said street to 37th Avenue, thence easterly along said avenue 8 to 75th Street, thence southerly along said street to 37th Road, thence 9 westerly along said road to 73rd Street, thence northerly along said 10 street to 35th Avenue, thence westerly along said avenue to 69th Street, 11 thence southeasterly along said street to the intersection of 35th Road 12 and 70th Street, thence southerly along said street to 69th Street, 1.3 thence southeasterly along said street to a line extended northwesterly 14 from Broadway to the intersection of 69th Street and 37th Avenue, thence 15 southeasterly along said line extended to Broadway, thence northwesterly along Broadway to railroad tracks, thence southeasterly along said rail-17 road tracks to Roosevelt Avenue, thence westerly along said avenue to 18 69th Street, thence southerly along said street to 41st Avenue, thence 19 easterly along said avenue to the New York Central Railroad 20 (Amtrak/CSXT/CP/CP&V), thence southeasterly along said railroad to 43rd 21 Avenue, thence easterly along said avenue to Kalpana Chawla Way, thence 22 southeasterly along said way to 74th Street, thence southeasterly along 23 24 said street to Queens Boulevard, thence northwesterly along said boulevard to railroad tracks, thence southeasterly along said railroad tracks 25 to 51st Avenue, thence southwesterly along said avenue to 72nd Place, 26 thence southerly along said place to Calamus Avenue, thence northwester-27 ly along said avenue to 69th Place, thence northerly along said place to 28 51st Avenue, thence southwesterly along said avenue to 69th Street, 29 30 thence northerly along said street to 49th Avenue, thence westerly along said avenue to 67th Street, thence northerly along said street to the 32 point where it intersects with a line extended southeasterly from the intersection of Laurel Hill Boulevard East and 67th Street, thence 33 34 northwesterly along said line to Laurel Hill Boulevard East, thence southwesterly along said boulevard to 65th Place, thence northerly along said place to Laurel Hill Boulevard West, thence southwesterly along 36 said boulevard to 65th Street, thence northerly along said street to 37 43rd Avenue, thence westerly along said avenue to 64th Street, thence 38 39 northerly along said street to Hicks Drive, thence northwesterly along 40 said drive to 63rd Street where it intersects with a line extended southwesterly from Woodside Avenue, thence northeasterly along said line 41 to said avenue, thence northwesterly along said avenue to 61st Street, 42 43 thence northeasterly along said street to 39th Avenue, thence northwes-44 terly along said avenue to 60th Street, thence northeasterly along said 45 street to Broadway, thence northwesterly along Broadway to 57th Street, thence northeasterly then northwesterly along said street to 32nd 46 Avenue, thence westerly along said avenue to 55th Street, thence north-47 erly along said street to 31st Avenue, thence easterly along said avenue 48 to 61st Street, thence southerly along said street to 32nd Avenue, 49 50 thence easterly along said avenue to 68th Street, thence northerly along said street to 31st Avenue, thence westerly along said avenue to the 51 point where it intersects with a line extended southwesterly from the 52 53 Brooklyn-Queens Expressway and 30th Avenue, thence northeasterly along 54 said line to 30th Avenue, thence easterly along said avenue to 72nd 55 Street, thence northerly along said street to 25th Avenue, thence westerly along said avenue to the point where it intersects with a line



3

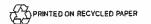
extended southeasterly from the Brooklyn-Queens Expressway, thence northwesterly along said line to said expressway, thence northeasterly along said expressway to Astoria Boulevard, thence southeasterly along said boulevard to 77th Street, thence southerly along said street to 24th Avenue, the point and place of beginning.

5 35. Thirty-fifth district. In the county of Queens that part of the 6 borough of Queens bounded by a line described as follows: Beginning a 7 point where 81st Street and Astoria Boulevard intersect, thence norther-8 ly along 81st Street to a point on a line extended southerly from Rikers 9 Island Bridge, thence northerly along said line extended to Rikers 10 Island Bridge, thence northerly along said bridge to the Bronx/Queens 11 county line, thence easterly along said county line to a point on a line 12 extended northwesterly from the intersection of 126th Street and North-13 ern Boulevard, thence southeasterly along said line extended to 126th 14 Street, thence southeasterly along said street to Roosevelt Avenue, 15 thence southwesterly along said avenue to Grand Central Parkway, thence 16 southeasterly along said parkway to the Long Island Rail Road tracks, 17 thence northeasterly along said tracks to a point on a line extended 18 northwesterly from Perimeter Road to the east of the passenger platform 19 at Willets Point Station, thence southeasterly along said line extended 20 to Perimeter Road, thence southeasterly along said road to New York 21 Avenue, thence southwesterly along said avenue to Avenue of Americas, 22 thence southeasterly along said avenue to United Nations Avenue North, 23 thence westerly along said avenue to Perimeter Road, thence northwester-24 ly along said road to the Grand Central Parkway, thence southeasterly 25 along said parkway to the Long Island Expressway, thence southwesterly 26 along said expressway to a line extended northwesterly from 62nd Avenue, 27 thence southeasterly along said line to 62nd Avenue, thence southwester-28 ly along said avenue to 108th Street, thence southeasterly along said 29 street to 62nd Drive, thence southwesterly along said drive to Yellow-30 stone Boulevard, thence northwesterly along said boulevard to 62nd 31 Avenue, thence southwesterly along said avenue to 102nd Street, thence 32 southeasterly along said street to 63rd Avenue, thence southwesterly along said avenue to 99th Street, thence southeasterly along said street 34 to 63rd Road, thence southwesterly along said road to Queens Boulevard, 35 thence northwesterly along said boulevard to Junction Boulevard, thence 36 northwesterly along said boulevard to the Long Island Expressway, thence southwesterly along said expressway to Eliot Avenue, thence southwester-38 ly along said avenue to Booth Street, thence northwesterly along said 39 street to Woodhaven Boulevard, thence southerly along said boulevard to 40 the Long Island Expressway exit ramp, thence westerly along said ramp to 41 the Long Island Expressway, thence westerly along said expressway to the 42 Long Island Rail Road tracks, thence northwesterly to a point on a line 43 extended northeasterly from 56th Avenue, thence southwesterly along said 44 line extended to 85th Street, thence northwesterly along said street to 45 55th Road, thence southwesterly along said road to Madison Street, 46 thence southeasterly along said street to 56th Avenue, thence southwes-47 terly along said avenue to 84th Street, thence northwesterly along said 48 street to Grand Avenue, thence northeasterly along said street to the 49 Long Island Rail Road tracks, thence northwesterly along said tracks to 50 a point on a line extended southwesterly from Kneeland Avenue, thence northeasterly along said line to Kneeland Avenue, thence northwesterly 52 along said avenue to Manilla Street, thence northerly along said street 53 to 51st Avenue, thence northeasterly along said avenue to Queens Boule-54 vard, thence northwesterly along said boulevard to Dongan Avenue, thence 55 northeasterly along said avenue to Broadway, thence southeasterly along



S. 6696 63 A. 9525

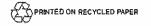
Broadway to Dongan Avenue, thence northeasterly along said avenue to a point on a line extended southwesterly from 88th Street just south of the Long Island Rail Road tracks to the end of Dongan Avenue, thence northeasterly along said line extended to 88th Street, thence southeasterly along said street to St. James Avenue, thence northeasterly along 5 said avenue to 90th Street, thence southeasterly along said street to 6 Corona Avenue, thence northeasterly along said avenue to 91st Place, 7 thence southeasterly along said place to 48th Avenue, thence northeast-8 erly along said avenue to 92nd Street, thence southeasterly along said 9 street to 50th Avenue, thence northeasterly along said avenue to 94th 10 Street, thence southeasterly along said street to 51st Avenue, thence 11 northeasterly along said avenue to Junction Boulevard, thence southeasterly along said boulevard to Christie Avenue, thence northeasterly along 13 said avenue to 99th Street, thence southeasterly along said street to 14 55th Avenue, thence northeasterly along said avenue to 102nd Street, 15 thence northeasterly along said street to Martense Avenue, thence south-16 westerly along said avenue to Granger Street, thence southeasterly on 17 Penrod Street to Westside Avenue, thence northeasterly along said avenue 18 to Van Doren Street, thence northwesterly along said street to 108th 19 Street, thence northwesterly along said street to Otis Street, thence 20 northeasterly along said avenue to Van Cleef Street, thence southeaster-21 ly along said street to Westside Avenue, thence northeasterly along said 22 avenue to Corona Avenue, thence southeasterly along said avenue to 56th 23 Avenue, thence northeasterly along said avenue to lllth Street, thence 24 northwesterly along said street to 38th Avenue, thence southwesterly along said avenue to 104th Street, thence southeasterly along said 26 street to 39th Avenue, thence southwesterly along said avenue to a point 27 on a line extended southeasterly from 101st Street, thence northwesterly 28 along said line to 101st Street, thence northwesterly along said street 29 to 37th Avenue, thence southwesterly along said avenue to 98th Street, 30 thence northwesterly along said street to 34th Avenue, thence southwes-31 terly along said avenue to 96th Street, thence northwesterly along said 32 street to Northern Boulevard, thence southwesterly along said boulevard 33 to Junction Boulevard, thence northwesterly along said boulevard to 94th 34 Street, thence northwesterly along said street to 30th Avenue, thence 35 northwesterly along said avenue to 90th Street, thence northwesterly 36 along said street to Astoria Boulevard, thence northwesterly along said 37 boulevard to 25th Avenue, thence southwesterly along said avenue to 82nd 38 Street, thence northwesterly along said street to 24th Avenue, thence 39 southwesterly along said avenue to 77th Street, thence northwesterly 40 along said street to Astoria Boulevard and Grand Central Parkway, thence 41 northeasterly along said parkway to 82nd Street, thence northerly along 42 said street to Astoria Boulevard to the point and place of beginning. 43 36. Thirty-sixth district. In the county of Queens, that part of the 44 borough of Queens bounded by a line described as follows: Beginning at 45 the intersection of the New York/Bronx/Queens County lines, thence 46 southeasterly along the Queens/Bronx County line to the Rikers Island 47 Bridge, thence southwesterly along said bridge to a point where it meets 48 a line extended northwesterly from the Bowery Bay shoreline, thence 49 southeasterly along said line to the Bowery Bay shoreline, thence south-50 easterly along said shoreline to a point where it meets a line extended 51 northeasterly from the intersection of 19th Avenue and 81st Street, 52 thence southwesterly along said line to 81st Street, thence southerly 53 along said street to Astoria Boulevard North, thence northeasterly along 54 said boulevard to 82nd Street, thence southwesterly along said street to 55 Grand Central Parkway, thence southwesterly along said parkway to Asto-56



ria Boulevard, thence northwesterly along said boulevard to the Brooklyn/Queens Expressway East, thence southwesterly along said expressway to 25th Avenue, thence easterly along said avenue to 72nd Street, thence southerly along said street to 30th Avenue, thence south-4 westerly along said avenue to the Brooklyn/Queens Expressway East, thence southwesterly along said expressway to 31st Avenue, thence east-6 erly along said avenue to 68th Street, thence southerly along said 7 street to 32nd Avenue, thence westerly along said avenue to 61st Street, 8 thence northerly along said street to 31st Avenue, thence southwesterly 9 along said avenue to 57th Street, thence northeasterly along said street 10 to 30th Avenue, thence northwesterly along said avenue to 47th Street, 11 thence southwesterly along said street to 31st Avenue, thence southeast-12 erly along said avenue to 48th Street, thence southwesterly along said street to Broadway, thence northwesterly along Broadway to 47th Street, 14 thence southwesterly along said street to Northern Boulevard, thence 15 westerly along said boulevard to 44th Street, thence northeasterly along 16 said street to 31st Avenue, thence northwesterly along said avenue to 17 Newtown Road, thence northwesterly along said road to 41st Street, 18 thence southwesterly along said street to 31st Avenue, thence northwes-19 terly along said avenue to 37th Street, thence southwesterly along said street to Broadway, thence southeasterly along Broadway to 38th Street, 21 thence southwesterly along said street to 35th Avenue, thence northwesterly along said avenue to 31st Street, thence northeasterly along said 23 street to 34th Avenue, thence northwesterly along said avenue to 30th 24 Street, thence southwesterly along said street to 35th Avenue, thence 25 northwesterly along said avenue to 29th Street, thence northeasterly 26 along said street to 34th Avenue, thence northwesterly along said avenue 27 to 14th Street, thence northeasterly along said street to Broadway, 28 thence northwesterly along Broadway to 12th Street, thence northeasterly 29 along said street to 30th Avenue, thence northwesterly along said avenue 30 to Main Avenue said avenue becomes Astoria Boulevard, thence easterly 31 along said boulevard to 12th Street, thence northeasterly along said 32 street to 26th Avenue, thence southeasterly along said avenue to 14th 33 Street, thence northeasterly along said street to Astoria Park South, 34 thence northwesterly along said park to Shore Boulevard, thence to a 35 line extended northwesterly from Astoria Park South, thence northwester-36 ly along said line to the New York/Queens county line, thence northeast-37 erly along said line to the Queens/Bronx county line, the point and 38 place of beginning. 37. Thirty-seventh district. In the County of Queens, that part of the 40 41 42 43

borough of Queens bounded by a line described as follows: Beginning at a point where Shore Boulevard meets Astoria Park South, thence southeasterly along said park to 14th Street, thence southwesterly along said street to 26th Avenue, thence northwesterly along said avenue to 12th 44 Street, thence southwesterly along said street to Astoria Boulevard, 45 thence southwesterly along said boulevard to Main Avenue, thence southwesterly along said avenue to 30th Avenue, thence southeasterly along 47 said avenue to 12th Street, thence southwesterly along said street to 48 Broadway, thence southeasterly along Broadway to 14th Street, thence a 49 line extended northeasterly from 14th Street to the intersection of 50 Broadway and 14th Street, thence southwesterly along said line extended 51 to 14th Street, thence southeasterly along said street to 34th Avenue, 52 thence southeasterly along said avenue to 24th Street, thence southwes-53 terly along said street to 35th Ave, thence southeasterly along said 54 avenue to Crescent Street, thence southwesterly along said street to 37th Avenue, thence northwesterly along said avenue to 24th Street,

thence southwesterly along said street to 38th Avenue, thence southeasterly along said avenue to 27th Street, thence southwesterly along said street to 40th Avenue, thence southeasterly along said avenue to 31st 3 Street, thence northeasterly along said street to 39th Avenue, thence 4 northwesterly along said avenue to 30th Street, thence northeasterly 5 along said street to 38th Avenue, thence southeasterly along said avenue 6 to 31st Street, thence northeasterly along said street to 37th Avenue, 7 thence southeasterly along said avenue to 32nd Street, thence northeast-8 erly along said street to 36th Avenue, thence southeasterly along said 9 avenue to 35th Street, thence southwesterly along said street to 37th 10 Avenue, thence southeasterly along said avenue to 37th Street, thence 11 southerly along said street to Northern Boulevard, thence northeasterly 12 along said boulevard to 39th Street, thence southwesterly along said 13 street to Skillman Avenue, thence southeasterly along said avenue to 14 40th Street, thence southwesterly along said street to 43rd Avenue, 15 thence southeasterly along said avenue to 43rd Street, thence northeast-16 17 erly along said street to Barnett Avenue, thence northeasterly along said avenue to 39th Avenue, thence southeasterly along said avenue to a 18 line extended northerly along the eastern property lines of the build-19 ings facing 47th Street, thence southerly along said line to an unnamed 20 street, thence northeasterly along said street to Gosman Avenue, thence 21 southerly along said avenue to a line extended northwesterly from Heiser 22 Street, thence southeasterly along said line extended to Heiser Street, 23 thence southwesterly along said street to a line extended northeasterly 24 from 49th Street, thence southwesterly along said line extended to 49th 25 Street, thence southwesterly along said street to 48th Avenue, thence 26 northwesterly along said avenue to 48th Street, thence southwesterly 27 along said street to 50th Avenue, thence northwesterly along said avenue 28 to 45th Street, thence southerly along said street to its end, thence a 29 line extended northwesterly from 46th Street to 45th Street, thence 30 southerly along said line extended to a point where said line is inter-31 sected by a line extended westerly from a point between 46th Street and 32 51st Road, thence easterly along said line extended to the I-495 West / 33 I-278 East interchange, thence southeasterly along said interchange to 34 the western boundary of the Calvary Cemetery, thence southeasterly along 35 said boundary to 54th Avenue, thence westerly along said avenue to 46th 36 Street, thence southwesterly along said street to 55th Avenue, thence 37 easterly along said avenue to 48th Street, thence southwesterly along 38 said street to a line extending easterly from 55th Road, thence westerly 39 along said line to 50th Street, thence southeasterly along said street 40 to 56th Road, thence southeasterly along said road to Rust Street, 41 thence southeasterly along said street to Maspeth Avenue, thence 42 northeasterly along said avenue to 56th Terrace, thence southeasterly 43 along said terrace to Maurice Avenue, thence northeasterly along said 44 avenue to 56th Drive, thence easterly along said drive to 58th Place, 45 thence southeasterly along said place to Maspeth Avenue, thence 46 northeasterly along said avenue to 59th Street, thence southwesterly 47 48 along said street to 57th Road, thence northeasterly along said road to 61st Street, thence southeasterly along said street to Flushing Avenue, 49 thence southwesterly along said avenue to 60th Lane, thence southeaster-50 ly along said lane to 59th Drive, thence southwesterly along said drive 51 to 60th Street, thence southeasterly along said street to 60th Drive, 52 53 thence northeasterly along said drive to 60th Lane, thence southeasterly along said lane to Eliot Avenue, thence northeasterly along said avenue 54 to Fresh Pond Road, thence southeasterly along said road to 62nd Avenue, 55 thence northeasterly along said avenue to Mount Olivet Crescent, thence



45

46

47

48

49

50

51

52

53

54

56

southeasterly along said crescent to Metropolitan Avenue, thence northwesterly along said avenue to Fresh Pond Road, thence southeasterly 2 along said road to Menahan Street, thence northeasterly along said 3 street to Traffic Avenue, thence southeasterly along said avenue to 64th 4 Street, thence southeasterly along said street to Gates Avenue, thence southwesterly along said avenue to Fresh Pond Road, thence southeasterly 6 along said road to 68th Avenue, thence northeasterly along said avenue 7 to 64th Street, thence southeasterly along said street to Shaler Avenue, 8 thence southwesterly along said avenue to Cypress Hills Street, thence a 9 line extended southwesterly from the Long Island Railroad tracks, thence 10 northeasterly along said line to the intersection of the Long Island 11 Railroad tracks and a line extending northwesterly from 64th Street, 12 thence southeasterly along said line to 64th Street, thence southeaster-13 ly along said street to Myrtle Avenue, thence southwesterly along said 14 avenue to Long Island Railroad tracks, thence southwesterly along said 15 railroad tracks to Forest Avenue, thence northwesterly along said avenue 16 to Decatur Street, thence northwesterly along said street to Myrtle 17 Avenue, thence southwesterly along said avenue to Stephen Street, thence 18 southwesterly along said street to Forest Avenue, thence northwesterly 19 along said avenue to Myrtle Avenue, thence southwesterly along said 20 avenue to Onderdonk Avenue, thence northwesterly along said avenue to 21 Harman Street, thence southwesterly along said street to the 22 Queens/Kings County Line, thence northwesterly along said county line to 23 the Queens/New York county line, thence northeasterly along said county 24 line to Astoria Park South, thence southwesterly along said park to 14th 25 Street, the point and place of the beginning. 26 38. Thirty-eighth district. In the county of Queens, the part of the 27 borough of Queens bounded by a line described as follows: Beginning at a 28 point where Harman Street intersects with the Queens/Kings County 29 border, thence northeasterly along said street to Onderdonk Avenue, 30 thence southeasterly along said avenue to Myrtle Street, thence easterly 31 along said street to Forrest Avenue, thence southeasterly along said 32 avenue to Stephen Street, thence northeasterly along said street to 33 Myrtle Avenue, thence easterly along said avenue to Decatur Street, 34 thence southwesterly along said street to Forrest Avenue, thence south-35 easterly along said avenue to the IND Queens Boulevard Rail Line, thence 36 northeasterly along said rail line to Myrtle Avenue, thence easterly 37 along said avenue to 64th Street, thence northwesterly along said street 38 to Sypress Hill Street, thence westerly along said street to Otto Road, 39 thence northeasterly along said road to 70th Avenue, thence northeaster-40 ly along said avenue to 67th Street, thence northwesterly along said 41 street to Otto Road, thence northeasterly, thence southeasterly along 42 said road to 69th Street, thence southeasterly along said street to 70th 43 Avenue, thence northeasterly along said avenue to a line extended south-44 easterly from the intersection of 71st Place and 70th Avenue, thence



northwesterly along said line to 71st Place, thence northwesterly from

said intersection along a line extended to the Forest Hills Long Island

Railroad Tracks, thence easterly along said railroad to a line extended

northwesterly from 73rd Place, thence southeasterly along said line to

73rd Place, thence southeasterly along said place to Myrtle Avenue,

thence easterly along said avenue to 81st Street, thence northerly along

said street to 78th Avenue, thence easterly along said avenue to 82nd

Street, thence northerly along said street to 77th Avenue, thence east-

erly along said avenue to 83rd Street, thence southerly along said

street to 78th Avenue, thence easterly along said avenue to 84th Street, thence southerly along said street to Myrtle Avenue, thence easterly

along said avenue to Freedom Drive, thence southeasterly along said drive to Park Lane South, thence southwesterly along said lane to 102nd Street, thence southeasterly along said street to Jamaica Avenue, thence 3 easterly, thence northeasterly along said avenue to 111th Street, thence southeasterly along said street to 95th Avenue, thence northeasterly 5 along said avenue to 115th Street, thence southeasterly along said 6 street to 101st Avenue, thence southwesterly along said avenue to 114th 7 Street, thence southeasterly along said street to Liberty Avenue, thence 8 southwesterly along said avenue to 104th Street, thence southeasterly 9 along said street to Rockaway Boulevard, thence northwesterly along said 10 boulevard to 96th Street, thence northerly along said street to Liberty 11 Avenue, thence easterly along said avenue to 97th Street, thence 12 northwesterly along said street to 101st Avenue, thence southwesterly 13 along said avenue to Woodhaven Boulevard, thence northwesterly along 14 said boulevard to 97th Avenue, thence southwesterly along said avenue to 15 94th Street, thence southeasterly along said street to 101st Avenue, 16 thence southwesterly along said avenue to the Kings County/Queens County 17 border, thence northerly, thence southwesterly, thence northwesterly 18 along said border to the point of beginning. 19 20

21

22

23

24

25

26

27

28

29

30

31

32

33

34

35

36

37

39

40

41

42

43

44

45

46

47

48 49

50

51

52 53

54 55

39. Thirty-ninth district. In the county of Queens, that part of the borough of Queens bounded by a line described as follows: Beginning at a point where 35th Avenue and 69th Street intersect, thence northeasterly along said avenue to 73rd Street, thence southeasterly along said street to 37th Road, thence northeasterly along said road to 75th Street, thence northwesterly along said street to 37th Avenue, thence southwesterly along said avenue to 74th Street, thence northwesterly along said street to 35th Avenue, thence northeasterly along said avenue to 84th Street, thence southeasterly along said street to 37th Avenue, thence northeasterly along said avenue to 85th Street, thence southeasterly along said street to Roosevelt Avenue, thence southwesterly along said avenue to Forley Street, thence southeasterly along said street to Britton Avenue, thence northeasterly along said avenue to Elbertson Street, thence southeasterly along said street to Elmhurst Avenue, thence northeasterly along said avenue to Denman Street, thence southeasterly along said street to Whitney Avenue, thence northeasterly along said avenue to Benham Street, thence southeasterly along said street to 94th Street, thence northwesterly along said street to 40th Drive, thence northeasterly along said drive to 95th Street, thence southeasterly along said street to 41st Avenue, thence northeasterly along said avenue to Junction Boulevard, thence southwesterly along said boulevard to 41st Avenue, thence northeasterly along said avenue to 100th Street, thence northwesterly along said street to Spruce Street, thence northeasterly along said street to 102nd Street, thence northwesterly along said street to Roosevelt Avenue, thence westerly along said avenue to 99th Street, thence northwesterly along said street to 39th Avenue, thence northeasterly along said avenue to 104th Street, thence northwesterly along said street to 38th Avenue, thence northeasterly along said avenue to lllth Street, thence southeasterly along said street to 56th Avenue, thence southwesterly along said avenue to Corona Avenue, thence northwesterly along said avenue to Westside Avenue, thence southwesterly along said avenue to Van Cleef Street, thence northwesterly along said street to Otis Avenue, thence southwesterly along said avenue to 108th Street, thence southeasterly along said street to Van Doren Street, thence southeasterly along said street to Westside Avenue, thence southerly along said avenue to Penrod Street, thence northwesterly along said street to Otis Avenue, thence southwesterly along said avenue to Granger

Street, thence northwesterly along said street to Martense Avenue, thence northeasterly along said avenue to 102nd Street, thence northwes-2 terly along said street to Lewis Avenue, thence southwesterly along said 3 avenue to 99th Street, thence northwesterly along said street to Christ-4 ie Avenue, thence southwesterly along said avenue to Junction Boulevard, 5 thence northwesterly along said boulevard to 51st Avenue, thence south-6 westerly along said avenue to 94th Street, thence northwesterly along 7 said street to 50th Avenue, thence southwesterly along said avenue to 8 92nd Street, thence northwesterly along said street to 48th Avenue, 9 thence southwesterly along said avenue to 91st Place, thence northwes-10 terly along said place to Corona Avenue, thence southwesterly along said 11 avenue to 90th Street, thence northwesterly along said street to St. James Avenue, thence southwesterly along said avenue to 88th Street, 13 thence northwesterly along said street to a line extended northeasterly 14 from Dongan Avenue, thence southwesterly along said line to Dongan 15 Avenue, thence southwesterly along said avenue to Broadway, thence 16 northwesterly along Broadway to Dongan Avenue, thence southwesterly 17 along said avenue to Queens Boulevard, thence southeasterly along said 18 boulevard to 51st Avenue, thence southwesterly along said avenue to 19 Manilla Street, thence southerly along said street to Kneeland Avenue, 20 thence northeasterly along said avenue to the intersection of Codwise 21 Place and said avenue, thence along a line extended southwesterly from a 22 point on Grand Avenue between Haspel Street and said intersection, 23 thence northeasterly along said line extended to Grand Avenue, thence 24 southwesterly along said avenue to Calamus Avenue, thence northwesterly 25 along said avenue to 74th Street, thence northwesterly along said street 26 to 51st Drive, thence westerly along said drive to 72nd Place, thence 27 northerly along said place to 51st Avenue, thence northeasterly along 28 said avenue to the Long Island Railroad tracks, thence northwesterly 29 along said tracks to Queens Boulevard, thence southwesterly along said 30 boulevard to 74th Street, thence northwesterly along said street to 43rd 31 Avenue, thence southwesterly along said avenue to the Long Island Rail-32 road tracks, thence northwesterly along said tracks to 41st Avenue, 33 thence southwesterly along said avenue to 69th Street, thence northwes-34 terly along said street to Roosevelt Avenue, thence northeasterly along 35 said avenue to the Long Island Railroad tracks, thence northwesterly 36 along said tracks to Broadway, thence southeasterly along Broadway to a 37 line extended southeasterly from 69th Street, thence northwesterly along 38 said line to 69th Street, thence northwesterly along said street to 70th 39 Street, thence northerly along said street to 69th Street, thence 40 northwesterly along said street to 35th Avenue, the point of beginning. 41 40. Fortieth district. In the county of Queens, that part of the 42 borough of Queens bounded by a line described as follows: Beginning at 43 the intersection of Pidgeon Meadow Road and Laburnum Avenue, thence 44 westerly along said avenue to Parsons Boulevard, thence northwesterly 45 along said boulevard to Kalmia Avenue, thence southwesterly along said 46 avenue to Burling Street, thence northwesterly along said street to 47 Holly Avenue, thence southwesterly along said avenue to Smart Street, 48 thence northwesterly along said street to 45th Avenue, thence southwes-49 terly along said avenue to Kissena Boulevard, thence northwesterly along 50 said boulevard to a line extended northeasterly from Dahlia Avenue, 51 thence southwesterly along said line to Colden Street, thence northwes-52 terly along said street to Franklin Avenue, thence southwesterly along 53 said avenue to Saull Street, thence northwesterly along said street to 54 Pople Avenue, thence southwesterly along said avenue to College Point 55 Boulevard, thence southeasterly along said boulevard to Fowler Avenue,



thence southwesterly along said avenue to 131st Street, thence northwesterly along a line extending from 131st Street to the VanWyck Expressway, thence northeasterly along said expressway to 22nd Avenue, thence 3 southeasterly along said avenue to Parsons Boulevard, thence northeasterly along said boulevard to 21st Avenue, thence easterly along said 5 avenue to 146th Street, thence northerly along said street to 21st 6 Avenue, thence easterly along said avenue to 157th Street, thence north-7 erly along said street to Clintonville Street, thence southeasterly along said street to Willets Point Boulevard, thence northeasterly along 9 said boulevard to 21st Avenue, thence easterly along said avenue to 10 Francis Louis Boulevard, thence southeasterly along said boulevard to 11 23rd Avenue, thence easterly along said avenue to 166th Street, thence 12 13 southerly along said street to 25th Drive, thence easterly along said drive to Bayside Lane, thence southwesterly along said lane to 164th 14 Street, thence southerly along said street to Depot Road, thence south-15 westerly along said road to a line extended northeasterly from Broadway 16 Rail Station to the intersection of 164th Street and Depot Road, thence 17 southwesterly along said line extended to Broadway Rail Station, thence 18 a line extended northwesterly from the intersection of 164th Street and 19 20 Station Road to said point, thence southeasterly along said line to the intersection of 164th Street and Station Road, thence southerly along 21 22 164th Street to Northern Boulevard, thence southeasterly along said 23 boulevard to an exit ramp onto Sanford Avenue, thence westerly along said avenue to 164th Street, thence southerly along said street to 46th 24 25 Avenue, thence westerly along said avenue to Pidgeon Meadow Road, thence southeasterly along said road to Laburnum Avenue, the point and place of 26 27 the beginning.

28 41. Forty-first district. In the county of Kings, that part of the 29 borough of Brooklyn bounded by a line described as follows: Beginning at a point where Avenue D and East 56th Street meet, thence southerly along 30 said street to the Long Island Railroad Tracks, thence southwesterly 31 along said tracks to Kings Highway, thence southerly along said highway 32 33 to East 53rd Street, thence southerly along said street to Preston Court, thence northeasterly along said court to East 56th Street, thence 34 35 southerly along said street to Glenwood Road, thence westerly along said road to East 53rd Street, thence southerly along said street to Avenue 36 I, thence easterly along said avenue to East 54th Street, thence south-37 erly along said street to Flatlands Avenue, thence southwesterly along 39 said avenue to Avenue J, thence westerly along said avenue to East 52nd 40 Street, thence southerly along said street to Avenue K, thence westerly along said avenue to East 49th Street, thence southerly along said 42 street to Flatlands Avenue, thence southwesterly along said avenue to 43 East 46th Street, thence southerly along said street to Avenue L, thence 44 westerly along said avenue to East 45th Street, thence southerly along said street to Quentin Road, thence southwesterly along said road to Marine Parkway, thence southeasterly along said parkway to Avenue R, 46 thence southwesterly along said avenue to Gerritsen Avenue, thence southeasterly along said avenue to Fillmore Avenue, thence northeasterly along said avenue to Stuart Street, thence southeasterly along said street to Avenue U, thence northeasterly along said avenue to Burnett Street, thence southeasterly along said street to Avenue X, thence southwesterly along said avenue to Gerritsen Avenue, thence northwester-53 ly along said avenue to Allen Avenue, thence southwesterly along said avenue to Knapp Street, thence southerly along said street to a line extending northerly from the shore of Sheepshead Bay, thence southerly along said line extended to the shore of Sheepshead Bay, thence westerly

41

45

47

48

49

50 51

52

54 55

along said shore to Brigham Street, thence southerly along a line extended north from a point on a line extended east through the middle Sheepshead Bay, thence westerly along said line extended to a point on a line extended southerly from East 27th Street, thence northerly along said line extended to a point on a line extended northeast from 5 the southern end of the pier at the foot of East 26th Street where it intersects East 27th Street and Emmons Avenue, thence southwesterly 7 along said line extended to the foot of said pier, thence northwesterly 8 along said pier to East 26th Street, thence northerly along said street 9 to Shore Parkway South, thence westerly along said parkway to Bedford 10 Avenue, thence northerly along said avenue to Shore Parkway North, 11 thence westerly along said parkway to East 22nd Street, thence northerly 12 along said street to Avenue Z, thence westerly along said avenue to East 13 19th Street, thence northerly along said street to Avenue W, thence 14 westerly along said avenue to East 18th Street, thence northerly along 15 said street to Quentin Road, thence easterly along said road to East 16 19th Street, thence northerly along said street to Avenue P, thence 17 westerly along said avenue to East 18th Street, thence northerly along 18 said street to Avenue O, thence easterly along said Avenue to East 19th 19 Street, thence northerly along said street to Avenue N, thence easterly 20 along said avenue to Kings Highway, thence northeasterly along said 21 highway to East 32nd Street, thence northerly along said street to 22 Avenue K, thence westerly along said avenue to East 31st street, thence 23 northerly along said street to Avenue J, thence easterly along said 24 avenue to East 32nd Street, thence northerly along said street to Avenue 25 I, thence easterly along said avenue to Flatbush Avenue, thence 26 northwesterly along said Avenue to the Long Island Railroad tracks, 27 thence northeasterly along said tracks to New York Avenue, thence north-28 erly along said avenue to Avenue H, thence easterly along said avenue to 29 Troy Avenue, thence northerly along said avenue to the Long Island Rail-30 road tracks, thence northeasterly along said tracks to a line extended southerly from the intersection of East 45th Street and Glenwood Road, 32 thence northerly along said line extended to Glenwood Road, thence easterly along said road to East 46th Street, thence northerly along said 34 street to Foster Avenue, thence easterly along said avenue to Schenecta-35 dy Avenue, thence northerly along said avenue to Avenue D, thence east-36 erly along said avenue to East 56th Street, the point of beginning. 37 42. Forty-second district. In the county of Kings, that part of the 38 borough of Brooklyn bounded by a line described as follows: Beginning at 39 a point where Parkside Avenue intersects Ocean Avenue, thence southerly 40 along Ocean Avenue to Woodruff Avenue, thence southwesterly along said 41 avenue to a line extended northerly from the New York Transit (B,Q) 42 tracks, thence southerly along said line extended the point where it 43 meets a line extended southwesterly from Ocean Avenue, thence northeasterfy along said line to Ocean Avenue, thence southerly along said avenue 45 to Caton Avenue, thence northeasterly along said avenue to Flatbush 46 Avenue, thence southerly along said avenue to Martense Street, thence 47 easterly along said street to Norstrand Avenue, thence southerly along 48 said avenue to Snyder Avenue, thence easterly along said avenue to 49 Raleigh Place, thence northerly along said place to Church Avenue, 50 thence easterly along said avenue to Brooklyn Avenue, thence southerly along said avenue to Cortelvou Road, thence westerly along said road to East 35th Street, thence southerly along said street to Clarendon Road, thence westerly along said road to a line extended northwesterly from 54 the center property line, thence southwesterly along said line to said property line, thence southerly along said property line to Avenue D,



A. 9525

52

53 54

thence easterly along said avenue to New York Avenue, thence southerly along said avenue to Foster Avenue, thence westerly along said avenue to a line extended northerly from East 32nd Street, thence southerly along 3 said line extended to East 32nd Street, thence southerly along said 4 street to Glenwood Road, thence easterly along said road to New York 5 Avenue, thence southerly along said avenue to a line extended northerly 6 from the New York City Transit Tracks, thence southerly along said line 7 extended to said tracks, thence southwesterly along said tracks to Flat-8 bush Avenue, thence southeasterly along said avenue to Avenue I, thence 9 southwesterly along said avenue to East 32nd Street, thence southerly 10 along said street to Avenue J, thence southwesterly along said avenue to 11 East 31st Street, thence southerly along said street to Avenue K, thence 12 northeasterly along said avenue to East 32nd Street, thence southerly 13 along said street to Kings Highway, thence southwesterly along said 14 highway to Avenue N, thence southwesterly along said avenue to East 19th 15 Street, thence northerly along said street to Avenue M, thence 16 northeasterly along said avenue to East 24th Street, thence northerly 17 along said street to Avenue K, thence westerly along said avenue to East 18 21st Street, thence northerly along said street to Avenue J, thence 19 westerly along said avenue to Ocean Avenue, thence northerly along said 20 avenue to Ave I, thence westerly along said avenue to East 16th Street, 21 thence northerly along said street to a line extended southeasterly from 22 New York City Transit Tracks, thence northwesterly along said line 23 extended to New York City Transit Tracks, thence northerly along said 24 tracks to New York City Transit Tracks, thence easterly along said 25 tracks to a line extended southerly from East 16th Street, thence north-26 erly along said line extended to East 16th Street, thence northerly 27 along said street to Avenue H, thence easterly along said avenue to East 28 19th Street, thence northerly along said street to Glenwood Road, thence 29 westerly along said road to a line extended easterly from the New York 30 City Transit tracks, thence westerly along said line extended to tracks, 31 32 thence northerly along said tracks to a line extended easterly from De Koven Court, thence westerly along said line extended to De Koven Court, 33 thence westerly along said court to East 14th Street, thence northerly 34 along said street to Dorchester Road, thence northeasterly along said 35 road to East 15th Street, thence northerly along said street to Albe-36 marle Road, thence westerly along said road to East 14th Street, thence 37 northerly along said street to Church Avenue, thence southwesterly along 38 said avenue to East 12th Street, thence southerly along said street to 39 Albemarle Road, thence westerly along said road to East 11th Street, 40 thence southerly along said street to Turner Place, thence westerly 41 along said place to East 8th Street, thence northerly along said street 42 to Church Avenue, thence northeasterly along said avenue to East 8th 43 Street, thence northwesterly along said street to Friel Place, thence 44 northeasterly along said place to Coney Island Avenue, thence northeast-45 erly along said avenue to the south side of Park Circle, thence easterly 46 along said circle to Parkside Avenue, thence northeasterly along said 47 48 avenue to the intersection of Ocean Avenue, the point and place of beginning. 49 50 51

43. Forty-third district. In the county of Kings, that part of the borough of Brooklyn bounded by a line described as follows: Beginning at a point where Dean Street meets New York Avenue, thence easterly along said street to Kingston Avenue, thence southerly along said avenue to Park Place, thence easterly along said place to Albany Avenue, thence southerly along said avenue to St. John's Place, thence easterly along said place to Kingston Avenue, thence southerly along said avenue to



49

50

51

52

53

54

Eastern Parkway, thence easterly along said parkway to Utica Avenue, 1 thence southerly along said avenue to Rutland Road, thence westerly 2 along said road to East 49th Street, thence southerly along said street 3 to Winthrop Street, thence easterly along said street to Utica Avenue, thence southerly along said avenue to Clarkson Avenue, thence westerly along said avenue to East 48th Street, thence southerly along said 6 street to Lenox Road, thence westerly along said road to Schenectady 7 Avenue, thence northerly along said avenue to Clarkson Avenue, thence 8 westerly along said avenue to East 46th Street, thence southerly along 9 said street to Lenox Road, thence westerly along said road to Albany 10 Avenue, thence southerly along said avenue to Linden Boulevard, thence 11 westerly along said boulevard to Brooklyn Avenue, thence southerly along 12 said avenue to Church Avenue, thence westerly along said avenue to East 13 32nd Street, thence southerly along said street to Snyder Avenue, thence 14 westerly along said avenue to Nostrand Avenue, thence northerly along 15 said avenue to Martense Street, thence westerly along said street to 16 Flatbush Avenue, thence northerly along said avenue to Caton Avenue, 17 thence southwesterly along said avenue to Ocean Avenue, thence northerly 18 along said avenue to a line extended northeasterly from the Q line to 19 Ocean Avenue, thence southwesterly along said line extended to the Q 20 line, thence northeasterly along a line extended from Woodruff Avenue to 21 the Q line, thence northeasterly along said line to Woodruff Avenue, 22 thence northeasterly along said avenue to Ocean Avenue, thence northerly 23 along said Avenue, which becomes Empire Boulevard, thence northeasterly 24 along said boulevard to Rogers Avenue, thence northerly along said 25 avenue to Bergen Street, thence easterly along said street to New York 26 Avenue, thence northerly along said avenue to Dean Street, the point of 27 28 beginning. 44. Forty-fourth district. In the County of Kings, that part of the 29 borough of Brooklyn bounded by a line described as follows: Beginning at 30 a point on the southeast corner of Grand Army Plaza where Plaza Street 31 West meets Flatbush Avenue, thence southeasterly along said avenue to 32 Ocean Avenue, thence southerly along said avenue to Parkside Avenue, 33 thence southwesterly along said avenue to Park Circle, thence southwes-34 terly along said circle to Coney Island Avenue, thence southerly along 35 said avenue to Friel Place, thence southwesterly along said place to 36 East 8th Street, thence southeasterly along said street to Church 37 Avenue, thence southwesterly along said avenue to East 8th Street, 38 thence southerly along said street to Turner Place, thence easterly 39 along said place to East 11th Street, thence northerly along said street 40 to Albermerle Road, thence easterly along said road to Westminister 41 Road, thence northerly along said road to Church Avenue, thence 42 northeasterly along said avenue to Rugby Road, thence southerly along 43 said road to Albermele Road, thence easterly along said road to Marlbor-44 ough Road, thence southerly along said road to Dorchester Road, thence 45 southwesterly along said road to East 14th Street, thence southerly 46 along said street to Dekoven Court, thence easterly along said court to 47



the NYC Transit tracks, thence southerly along said tracks to Glenwood

Road, thence easterly along said road to East 19th Street, thence south-

erly along said street to Avenue H, thence westerly along said avenue to

East 16th Street, thence southerly along said street to the Long Island

Railroad tracks, thence westerly along said tracks to the New York Tran-

sit Subway tracks, thence southerly along said tracks to a point where a

line extended northwesterly from East 16th Street intersects the New

York Transit Subway tracks and the border of the Long Island Railroad right-of-way, thence southeasterly along said line extended to East 16th

Street, thence southerly along said street to Avenue I, thence westerly 1 along said Avenue to East 5th Street, thence northerly along said street to Elmwood Avenue, thence westerly along said avenue to East Third 3 Street, thence northerly along said street to the Long Island Railroad tracks, thence westerly along said tracks to a point where a line extended northerly from Elmwood Avenue intersects said tracks, thence 6 southerly along said line to Elmwood Avenue, thence westerly along said 7 avenue to McDonald Avenue, thence northerly along said avenue to Avenue 8 F, thence westerly along said avenue to Dahill Road, thence southerly 9 10 along said road to 43rd Street, thence northwesterly along said street to 17th Avenue, thence northeasterly along said avenue to 42nd Street, 11 thence northwesterly along said street to 16th Avenue, thence southwest 12 terly along said avenue to 43rd Street, thence northwesterly along said 13 street to 15th Avenue, thence northeasterly along said avenue to 42nd 14 Street, thence northwesterly along said street to 12th Avenue, thence 15 southwesterly along said avenue to 44th Street, thence northwesterly 16 17 along said street to Fort Hamilton Parkway, thence northeasterly along said parkway to McDonald Avenue, thence northerly along said avenue to 18 20th Street, thence northwesterly along said street to 8th Avenue, 19 thence northeasterly along said avenue to Prospect Expressway, thence 20 northwesterly along said expressway to 7th Avenue, thence northeasterly 21 along said avenue to 17th Street, thence northwesterly along said street 22 to Calder Place, thence northeasterly along said place to Prospect 23 Avenue, thence northwesterly along said avenue to Webster Place, thence 24 25 northeasterly along said place to 16th Street, thence northwesterly 26 along said street to 6th Avenue, thence northeasterly along said avenue 27 to 7th Street, thence southeasterly along said street to 7th Avenue, thence northeasterly along said avenue to 6th Street, thence northwes-28 29 terly along said street to 6th Avenue, thence northeasterly along said 30 avenue to 2nd Street, thence southeasterly along said street to Prospect 31 Park West, thence northeasterly along Prospect Park West to Plaza Street 32 West, thence northeasterly along said street to Flatbush Avenue, the 33 point and place of beginning.

45. Forty-fifth district. In the county of Kings, that part of the borough of Brooklyn bounded by a line described as follows: Beginning at a point where Avenue M meets East 19th Street, thence southerly along said street to Avenue O, thence westerly along said avenue to East 18th Street, thence southerly along said street to Avenue P, thence easterly along said avenue to East 19th Street, thence southerly along said street to Quentin Road, thence westerly along said road to East 18th Street, thence southeasterly along said street to Avenue W, thence easterly along said avenue to East 19th Street, thence southerly along said street to Avenue Z, thence easterly along said avenue to East 22nd Street, thence southerly along said street to Shore Parkway Westbound, thence easterly along said parkway to Bedford Avenue, thence southerly along said avenue to Shore Parkway Eastbound, thence easterly along said parkway to East 26th Street, thence southerly along said street to the pier at the foot of East 26th Street, thence southerly along said pier to a point where a line extended southwest from the intersection of East 27th Street and Emmons Avenue meets the end of the pier, thence northeasterly along said line extended to a point where a line extended north from the middle of Sheepshead Bay meets the intersection of East 27th Street and Emmons Avenue, thence southerly along said line extended to a point on a line extended westward through the center of Sheepshead Bay from its mouth, thence eastward along said line extended to a point on a line extended south from Brigham Street, thence southerly along

34

35

36 37

38

39

40

41

42

43

44

45

46

47

48 49

50

51 52

53

54

55

56

said line extended to the Kings/Queens county border, thence southwes-

terly along said border to a point on a line extended south from Coney Island Avenue to the Kings/Queens county border, thence northerly along said line extended to Boardwalk East, thence westerly along said boardwalk to Brighton 6th Street, thence northerly along said street to Brightwater Court, thence westerly along said court to Brighton 5th Street, thence northwesterly along said street to Oceanview Avenue, 7 thence southwesterly along said avenue to Brighton 4th Street, thence 8 northwesterly along said street to Neptune Avenue, thence southwesterly 9 along said avenue to Brighton 3rd Street, thence northeasterly along 10 said street to Shore Parkway, thence northwesterly along said parkway to 11 Ocean Parkway, thence northeasterly along said parkway to Avenue Y, 12 thence westerly along said avenue to West Street, thence southerly along 13 said street to Avenue Z, thence westerly along said avenue to Shell 14 Road, thence southwesterly along said road to Shore Parkway North, 15 thence westerly along said parkway to a point where a line extended 16 southeast from the New York City Transit (N Line) tracks meets the end 17 of Shore Parkway North, thence northwesterly along said line to the New 18 York City Transit (N Line) tracks, thence southerly to Belt Parkway, 19 thence northwesterly along said parkway to Stillwell Avenue, thence 20 northerly along said avenue to Shore Parkway, thence northwesterly along 21 said parkway to West 15th Street, thence northerly along said street to 22 West 15th Place, thence easterly along said place to Stillwell Avenue, 23 thence northerly along said avenue to 2nd Avenue, thence northeasterly 24 along said avenue to West 11th Street, thence northwesterly along said 25 street to Avenue U, thence easterly along said avenue to Lake Street, 26 thence northeasterly along said street to King's Highway, thence 27 northwesterly along said highway to Dahill Road, thence northerly along 28 said road to Quentin Road, easterly along said road to McDonald Avenue, 29 thence northerly along said avenue to Avenue P, thence easterly along 30 said avenue to Ocean Parkway, thence northerly along said parkway to 31 Avenue O, thence easterly along said avenue to East 10th Street, thence 32 northerly along said street to Avenue N, thence easterly along said 33 avenue to East 12th Street, thence northerly along said street to Elm 34 Avenue, thence northeasterly along said avenue to Avenue M, thence east-35 erly along said avenue to East 16th Street, thence southerly along said 36 street to Cedar Street, thence northeasterly along said street to East 37 17th Street, thence northeasterly along said street to Avenue M, thence 38 northeasterly to East 19th Street, the point and place of beginning. 39 46. Forty-sixth district. In the county of Kings, the part of the 40 borough of Brooklyn bounded by a line described as follows: Beginning at 41 a point where Shore Road and 83rd Street meet, thence easterly along 42 said street to Narrows Avenue, thence northerly along said avenue to 43 81st Street, thence easterly along said street to Colonial Road, thence northerly along said road to 80th Street, thence easterly along said 45 street to Ridge Boulevard, thence northerly along said boulevard to 78th 46 Street, thence easterly along said street to 3rd Avenue, thence souther-47 ly along said avenue to 79th Street, thence southeasterly along said 48 street to 7th Avenue southbound, thence northerly along said avenue to 49 Ovington Avenue, thence southeasterly along said avenue to 8th Avenue, 50 thence southwesterly along said avenue to 71st Street, thence southeast-51 erly along said street to Fort Hamilton Parkway, thence northeasterly 52 along said parkway to Bay Ridge Avenue, thence southeasterly along said avenue to 10th Avenue, thence southwesterly along said avenue to 74th 54 Street, thence southeasterly along said street to 12th Avenue, thence 55 southwesterly along said avenue to 78th Street, thence southeasterly



along said street to 13th Avenue, thence southwesterly along said avenue 1 to 79th Street, thence northwesterly along said street to 12th Avenue, thence southwesterly along said avenue to 81st Street, thence southeast-3 erly along said street to 13th Avenue, thence southwesterly along said avenue to 82nd Street, thence southeasterly along said street to 14th 5 Avenue, thence southwesterly along said avenue to Benson Avenue, thence southeasterly along said avenue to 16th Avenue, thence southwesterly 7 along said avenue to Cropsey Avenue, thence southeasterly along said 8 avenue to Bay 13th Street, thence southwesterly along said street to 9 Shore Parkway North, thence southeasterly along said parkway to a point 10 on a line extended easterly from the Belt Parkway to the point where 11 Shore Parkway meets 21st Avenue, thence westerly along said line to the 12 Belt Parkway, thence southeasterly along said parkway to a point where a 13 line extended south from Bayview Place meets the Belt Parkway, thence 14 northerly along said line extended to a point on a line extended 15 16 northwesterly from the end of Shore Road, thence southeasterly along said line extended to Shore Road, thence southerly along said road to 17 Bay 50th Street, thence northeasterly along said street to Cropsey 18 Avenue, thence southerly along said avenue to Bay 50th Street, thence 19 northeasterly along said street to West 16th Street, thence southerly 20 21 along said street to Avenue Z, thence easterly along said avenue to West 15th Street, thence southerly along said street to Shore Parkway North, 22 thence southeasterly along said parkway to Stillwell Avenue, thence 23 southerly along said avenue to Belt Parkway, thence easterly along said 24 parkway to New York City Transit tracks (N Line), thence northerly along 25 said tracks to a point on a line extended northwesterly from the end of 26 Shore Parkway, thence southeasterly along said line to Shore Parkway 27 North, thence easterly along said parkway to Shell Road, thence norther-28 ly along said road to Avenue Z, thence easterly along said avenue to 29 Street, thence northerly along said street to Avenue Y, thence 30 easterly along said avenue to Ocean Parkway, thence southerly along said 31 parkway to Shore Parkway South, thence easterly along said parkway to 32 Brighton 3rd Street, thence southerly along said street to Neptune 33 Avenue, thence easterly along said avenue to Brighton 4th Street, thence 34 35 southerly along said street to Ocean View Avenue, thence easterly along said avenue to Brighton 5th Street, thence southerly along said street 36 37 to Brightwater Court, thence easterly along said court to Brighton 6th 38 Street, thence southerly along said street to Boardwalk East, thence 39 easterly along said boardwalk to a point on a line extended northerly 40 from the border of Kings/Queens County to Coney Island Avenue, thence 41 southerly along said line extended to the border of Kings/Queens county 42 line, thence westerly along said line to Kings/Richmond county line, 43 thence northerly along said line to the Verrazano-Narrows Bridge, thence 44 easterly along said bridge to a point on a line extended southwesterly to the Verrazano-Narrows Bridge, thence northeasterly along said line 45 46 extended to 4th Avenue and Shore Road to its intersection with 83rd 47 Street, thence northerly along Shore Road to the point and place of 48 beginning. 49

47. Forty-seventh district. In the county of Kings, the part of the borough of Brooklyn bounded by a line described as follows: Beginning at a point where Benson Avenue intersects 14th Avenue, thence northeasterly along said avenue to 83rd Street, thence southeasterly along said street to 16th Avenue, thence northeasterly along said avenue to 82nd Street, thence northwesterly along said street to 15th Avenue, thence northeasterly along said street to 16th Avenue, thence northeasterly along said street to 16th Avenue, thence northeasterly along said avenue to 80th

50

51

52

53

55 56



Street, thence southeasterly along said street to New Utrecht Avenue, 1 thence southwesterly along said avenue to 81st Street, thence southeasterly along said street to 18th Avenue, thence southwesterly along said 3 avenue to 82nd Street, thence southeasterly along said street to 20th Avenue, thence northeasterly along said avenue to 78th Street, thence southeasterly along said street to 21st Avenue, thence northeasterly along said avenue to 65th Street, thence southeasterly along said street to Dahill Road, thence southerly along said road to Avenue P, thence 8 easterly along said avenue to McDonald Avenue, thence southerly along said avenue to Quentin Road, thence westerly along said road to Dahill 10 Road, thence southerly along said road to Kings Highway, thence south-11 easterly along said highway to Lake Street, thence southwesterly along 12 said street to Avenue U, thence southwesterly along said avenue to West 11th Street, thence southerly along said street to 2nd Avenue, thence 14 westerly along said avenue to Stillwell Avenue, thence southerly along 15 said avenue to West 15th Place, thence westerly along said place to West 16 15th Street, thence southerly along said street to Avenue Z, thence 17 westerly along said avenue to West 16th Street, thence northerly along 18 said street to Bay 50th Street, thence southwesterly along said street 19 to Cropsey Avenue, thence northwesterly along said avenue to Bay 50th 20 Street, thence southwesterly along said street to Shore Parkway, thence 21 northwesterly along said parkway to a line extended southeasterly from 22 the end of Bayview Place to the end of Shore Parkway, thence northwes-23 terly along said line to Bayview Place, thence along a line extended northeasterly from Leif Ericson Drive to the end of Bayview Place, 25 thence southwesterly along said line to Leif Ericson Drive, thence 26 northwesterly along said drive to a line extended southwesterly from the 27 intersection of 21st Avenue and Shore Parkway, thence northeasterly along said line to Shore Parkway, thence northwesterly along said park-29 way to Bay 13th Street, thence northeasterly along said street to Crop-30 sey Avenue, thence northwesterly along said avenue to 16th Avenue, 31 thence northeasterly along said avenue to Benson Avenue, thence 32 northwesterly along said avenue to 14th Avenue, the point of beginning. 33 48. Forty-eighth district. In the county of Kings, the part of the 34 borough of Brooklyn bounded by a line described as follows: Beginning at 35 a point where Avenue F meets McDonald Avenue, thence southerly along 36 said avenue to Elmwood Avenue, thence easterly along said avenue to a 37 point midway between East 2nd Street and McDonald Avenue where a line 38 extended southerly from the Long Island Railroad tracks meets Elmwood Avenue, thence northerly along said line to the Long Island Railroad, 40 thence easterly along said railroad to East 3rd Street, thence southerly 41 along said street to Elmwood Avenue, thence easterly along said avenue 42 to East 5th Street, thence southerly along said street to Avenue I, 43 thence easterly along said avenue to Ocean Parkway, thence southerly 44 along said parkway to Avenue J, thence easterly along said avenue to 45 East 21st Street, thence southerly along said street to Avenue K, thence 46 easterly along said avenue to East 24th Street, thence southerly along 47 said street to Avenue M, thence westerly along said avenue to East 17th 48 Street, thence southerly along said street to Cedar Street, thence 49 westerly along said street to East 16th Street, thence northerly along 50 said street to Elm Avenue, thence westerly along said avenue to East 51 12th Street, thence southerly along said street to Avenue N, thence 52 westerly along said avenue to East 10th Street, thence southerly along said street to Avenue O, thence westerly along said avenue to Ocean 54 Parkway, thence southerly along said parkway to Avenue P, thence westerly along said avenue to DaHill Road, thence northerly along said road to



1 65th Street, thence northwesterly along said street to 21st Avenue, thence northeasterly along said avenue to 62nd Street, thence southeast-2 erly along said street to Bay Parkway, thence northeasterly along said 3 parkway to 61st Street, thence northwesterly along said street to 21st Avenue, thence northeasterly along said avenue to 60th Street, thence 5 northwesterly along said street to 20th Avenue, thence southwesterly 7 along said avenue to 61st Street, thence northwesterly along said street to 19th Avenue, thence southwesterly along said avenue to 62nd Street, 8 9 thence northwesterly along said street to 18th Avenue, thence northeast-10 erly along said avenue to 61st Street, thence northwesterly along said 11 street to 15th Avenue, thence northeasterly along said avenue to 61st 12 Street, thence northwesterly along said street to 10th Avenue, thence northeasterly along said street to 58th Street, thence northwesterly 13 along said street to Hamilton Parkway, thence northeasterly along said 14 parkway to 51st Street, thence northwesterly along said street to 10th 15 16 Avenue, thence northeasterly along said avenue to 46th Street, thence 17 southeasterly along said street to 11th Avenue, thence northwesterly 18 along said avenue to New Utrecht Avenue, thence northwesterly along said 19 avenue to 45th Street, thence northwesterly along said street to Hamil-20 ton Parkway, thence northeasterly along said parkway to 44th Street, 21 thence southeasterly along said street to 12th Avenue, thence northeast-22 erly along said avenue to 42nd Street, thence southeasterly along said street to 15th Avenue, thence southwesterly along said avenue to 43rd 23 24 Street, thence southeasterly along said street to 16th Avenue, thence northeasterly along said avenue to 42nd Street, thence southeasterly 25 along said street to 17th Avenue, thence southwesterly along said avenue 26 27 to 43rd Street, thence southeasterly along said street to DaHill Road, 28 thence northerly along said road to Avenue F, thence easterly along said 29 avenue to McDonald Avenue, the point and place of beginning. 30

49. Forty-ninth district. In the county of Kings, that part of the borough of Brooklyn bounded by a line described as follows: Beginning at a point where 45th Street meets 7th Avenue, thence southeasterly along said street to 8th Avenue, thence southwesterly along said avenue to 47th Street, thence southeasterly along said street to 9th Avenue, thence southwesterly along said avenue to 51st Street, thence southeasterly along said street to Fort Hamilton Parkway, thence southwesterly along said parkway to 58th Street, thence southeasterly along said street to 10th Avenue, thence southwesterly along said avenue to 61st Street, thence southeasterly along said street to 15th Avenue, thence southwesterly along said avenue to 61st Street, thence southeasterly along said street to 18th Avenue, thence southwesterly along said avenue to 62nd Street, thence southeasterly along said street to 19th Avenue, thence northeasterly along said avenue to 61st Street, thence southeasterly along said street to 20th Avenue, thence northeasterly along said avenue to 60th Street, thence southeasterly along said street to 21st Avenue, thence southwesterly along said avenue to 61st Street, thence southeasterly along said street to Bay Parkway, thence southwesterly along said parkway to 62nd Street, thence northwesterly along said street to 21st Avenue, thence southwesterly along said avenue to 78th Street, thence northwesterly along said street to 20th Avenue, thence southwesterly along said avenue to 82nd Street, thence northwesterly along said street to 18th Avenue, thence northeasterly along said avenue to 81st Street, thence northwesterly along said street to New Utrecht Avenue, thence northerly along said avenue to 80th Street, thence northwesterly along said street to 16th Avenue, thence southwesterly along said avenue to 81st Street, thence northwesterly along said street

31

32

33

34

35 36

37

38 39

40

41

42

43

44

45

46

47

48 49

50

51

52

53

54

55 56



to 15th Avenue, thence southwesterly along said avenue to 82nd Street, 1 thence southeasterly along said street to 16th Avenue, thence southwes-2 terly along said avenue to 83rd Street, thence northwesterly along said 3 street to 14th Avenue, thence northeasterly along said avenue to 82nd Street, thence northwesterly along said street to 13th Avenue, thence 5 northeasterly along said avenue to 81st Street, thence northwesterly 6 along said street to 12th Avenue, thence northeasterly along said avenue 7 to 79th Street, thence southeasterly along said street to 13th Avenue, 8 thence northeasterly along said avenue to 78th Street, thence northwes-9 terly along said street to 12th Avenue, thence northeasterly along said 10 avenue to 74th Street, thence northwesterly along said street to 10th 11 Avenue, thence northeasterly along said avenue to 69th Street, thence 12 northwesterly along said street to Fort Hamilton Parkway, thence south-13 westerly along said parkway to 71st Street, thence northwesterly along 14 said street to 8th Avenue, thence northeasterly along said avenue to 15 70th Street, thence northwesterly along said street to Stewart Avenue, 16 thence northeasterly along said avenue to Erik Place, thence northwes-17 terly along said place to 6th Avenue, thence northeasterly along said 18 avenue to 62nd Street, thence northwesterly along said street to 5th 19 Avenue, thence northeasterly along said avenue to 61st Street, thence 20 southeasterly along said street to 6th Avenue, thence northeasterly 21 along said avenue to 59th Street, thence northwesterly along said street 22 to 5th Avenue, thence northeasterly along said avenue to 58th Street, 23 thence southeasterly along said street to 6th Avenue, thence northeast-24 erly along said avenue to 49th Street, thence southeasterly along said 25 street to 7th Avenue, thence northeasterly along said avenue to 45th 26 Street, the point of the beginning. 27 50. Fiftieth district. In the County of Kings, that part of the 28 borough of Brooklyn bounded by a line described as follows: Beginning at 29 the point where the New York/Kings counties border meets the 30 Queens/Kings counties border, thence easterly along the Queens/Kings 31 counties border to a point where a line extended from Meeker Avenue 32 intersects the Kings/Queens counties border, thence westerly along said 33 line extended to the shore of Newtown Creek, thence southerly along said 34 shoreline to Scott Avenue, thence southerly along said avenue to a line 35 extended from Townsend Street, thence easterly along said line extended 36 to the shore of Newtown Creek, thence southerly following the shoreline 37 of said creek to a line extended from Lombardy Street, thence westerly 38 along said line extended to Lombardy Street, thence westerly along said 39 street to Porter Avenue, thence southerly along said street to Division 40 Place, thence westerly along said place to Vandervoort Avenue, thence 41 southerly along said avenue to Skillman Avenue, thence westerly along 42 said avenue to Morgan Avenue, thence southerly along said avenue to a 43 line extended to the parking area for the housing fronting Maspeth 44 Avenue, thence westerly along said line extended to Debevoise Avenue, 45 thence northerly along said avenue to Skillman Avenue, thence westerly 46 along said avenue to Woodpoint Road, thence southerly along said road to 47 Conselvea Street, thence easterly along said street to Maspeth Avenue, 48 thence southwesterly along said avenue to Woodpoint Road, thence south-49 erly along said avenue to Woodpoint Road, thence southerly along said 50 road to Metropolitan Avenue, thence westerly along said avenue to 51 Manhattan Avenue, thence northerly along said avenue to Conselyea 52 Street, thence westerly along said street to Union Avenue, thence south-53 erly along said avenue to Keap Street, thence southerly along said 54 street to Hope Street, thence westerly along said street to Rodney Street, thence northerly along said street to Metropolitan Avenue,



thence westerly along said avenue to Havemeyer Street, thence southerly 1 along said street to Hope Street, thence westerly along said street to Roebling Street, thence southerly along said street to Grand Street, 3 thence westerly along said street to Driggs Avenue, thence southerly along said avenue to the Williamsburge Bridge Ramp, thence easterly along said ramp to South 5th Street, thence easterly along said street 6 to I-278, thence southerly along said interstate to Broadway, thence 7 easterly along Broadway to Throop Avenue, thence southeasterly along 8 said avenue to Middleton Street, thence southerly along said street to 9 10 Marcy Avenue, thence easterly along said avenue to Flushing Avenue, thence westerly along said avenue to Nostrand Avenue, thence southerly 11 along said avenue to Myrtle Avenue, thence westerly along said avenue to 12 Sandford Street, thence southerly along said street to Willoughby 13 Avenue, thence westerly along said avenue to Bedford Avenue, thence 14 northerly along said avenue to Myrtle Avenue, thence westerly along said 15 avenue to Franklin Avenue, thence southerly along said avenue to 16 Willoughby Avenue, thence westerly along said avenue to Kent Avenue, 17 thence northerly along said avenue to Myrtle Avenue, thence westerly 18 along said avenue to Hall Street, thence southerly along said street to 19 20 Willoughby Avenue, thence westerly along said avenue to Washington Avenue, thence northerly along said avenue to Myrtle Avenue, thence 21 westerly along said avenue to Clermont Avenue, thence southerly along 22 23 said avenue to Willoughby Avenue, thence westerly along said avenue to Carlton Avenue, thence northerly along said avenue to Park Avenue, 24 25 thence westerly along said avenue to Navy Street, thence northerly along said street to Hudson Avenue, thence along said avenue to a point where 26 a line extended south-west from Little Street intersects Hudson Avenue, 27 thence northerly along said line extended to Little Street, thence northerly along Little Street to a point where a line extended southerly 29 from the New York/Kings counties border intersects Little Street and 30 Marshall Street, thence northerly along said line extended to the New 31 32 York/Kings counties border, thence easterly and northerly along said border to where the New York/Kings counties border meets the 33 Queens/Kings counties border, the point of beginning. 34 35

51. Fifty-first district. In the county of Kings, that part of the 36 borough of Brooklyn bounded by a line described as follows: Beginning at a point where the New York/Kings county line meets a line extended 37 38 northwest from Clinton Wharf, thence southeasterly along said line 39 extended to Clinton Wharf to a point intersected by a line extended from 40 Pioneer Street and Conover Street to Clinton Wharf, thence southeasterly 41 along said line extended to Pioneer Street, thence southeasterly along 42 Pioneer Street to Van Brunt Street, thence northeasterly along said 43 street to Verona Street, thence northwesterly along said street to Imlay Street, thence northeasterly along said street to Commerce Street, 44 45 thende southeasterly along said street to Van Brunt Street, thence 46 northeasterly along said street to Sackett Street, thence southeasterly 47 along said street to Hicks Street, thence southwesterly along said street to President Street, thence northwesterly along said street to 48 49 Columbia Street, thence southwesterly along said street to Woodhull 50 Street, thence southeasterly along said street to the Brooklyn Queens Expressway, thence southwesterly along said expressway to Rapelye 51 52 Street, thence northwesterly along said street to Hamilton Avenue, 53 thence southeasterly along said avenue to Hicks Street, thence southwesterly along said street to Luquer Street, thence southeasterly along 55 said street to Hamilton Avenue, thence southeasterly along said avenue 56 to Huntington Street, thence southeasterly along said street to Gowanus

Expressway, thence southeasterly along said expressway to West 9th Street, thence southeasterly along said street to Smith Street, thence southwesterly along said street to Hamilton Avenue, thence southeasterly 3 along said avenue to the east shore of the Gowanus Canal, thence northeasterly along said shore to 12th Street, thence southeasterly 5 along said street to Hamilton Place, thence southwesterly along said 6 place to 14th Street, thence southeasterly along said street to 2nd 7 Avenue, thence northeasterly along said avenue to 9th Street, thence 8 southeasterly along said street to 3rd Avenue, thence southwesterly 9 along said avenue to 12th Street, thence southeasterly along said street 10 to 4th Avenue, thence southwesterly along said avenue to 17th Street, 11 thence southeasterly along said street to 6th Avenue, thence northeast-12 erly along said avenue to 16th Street, thence southeasterly along said 13 street to Webster Place, thence southwesterly along said place to Pros-14 pect Avenue, thence southeasterly along said avenue to Calder Place, 15 thence southwesterly along said place to 17th Street, thence southeast-16 erly along said street to 7th Avenue, thence southwesterly along said 17 avenue to Prospect Expressway, thence southeasterly along said express-18 way to 8th Avenue, thence southwesterly along said avenue to 20th 19 Street, thence southeasterly along said street to McDonald Avenue, 20 thence southeasterly along said avenue to Fort Hamilton Parkway, thence 21 southwesterly along said parkway to 45th Street, thence southeasterly 22 along said street to New Utrecht Avenue, thence southerly along said 23 avenue to 11th Avenue, thence southwesterly along said avenue to 46th 24 Street, thence northwesterly along said street to 10th Avenue, thence 25 southwesterly along said avenue to 51st Street, thence northwesterly 26 along said street to 9th Avenue, thence northeasterly on said avenue to 27 47th Street, thence northwesterly along said street to 8th Avenue, 28 thence northeasterly along said avenue to 45th Street, thence northwes-29 terly along said street to 7th Avenue, thence southwesterly along said 30 avenue to 49th Street, thence northwesterly along said street to 6th 31 Avenue, thence southwesterly along said avenue to 58th Street, thence northwesterly along said street to 5th Avenue, thence southwesterly 33 along said avenue to 59th Street, thence southeasterly along said street to 6th Avenue, thence southwesterly along said avenue to 61st Street, 35 thence northwesterly along said street to 5th Avenue, thence southwesterly along said avenue to 62nd Street, thence southeasterly along said 37 street to 6th Avenue, thence southwesterly along said avenue to 69th 38 Street, thence northwesterly along said street to 4th Avenue, thence 39 southwesterly along said avenue to Ovington Avenue, thence northwesterly 40 on said avenue to a point where a line extended northeasterly from the 41 end of Ridge Court intersects Ovington Avenue, thence southwesterly 42 along said line extended to Ridge Court, thence southwesterly along said 43 court to 72nd Street, thence northwesterly along said street to 3rd 44 Avenue, thence northeasterly along said avenue to 71st Street, thence 45 northwesterly along said street to Ridge Boulevard, thence northeasterly 46 along said boulevard to 68th Street, thence northwesterly along said 47 street to Colonial Road, thence northeasterly along said road a point at 48 the end of Colonial Road at Wakeman Place where it meets a line extended 49 southwest from 1st Avenue, thence northeast along said line extended to 50 a point where it intersects a line extended southeast from the New 51 York/New Jersey state line along the northern right-of-way of the Belt 52 Parkway, thence northwesterly along said line extended to the New 53 York/New Jersey state line, thence northeasterly along said line to the New York/Kings County line, thence southeasterly along said line to a 55 line extended from Clinton Wharf, the point and place of beginning.



52. Fifty-second district. In the county of Kings, that part of the 1 borough of Brooklyn bounded by a line described as follows: Beginning at 2 a point where the Kings/New York county line meets a line extended north 3 from Little Street, thence southerly along said line extended to Little 4 Street, thence southerly along said street to a line extended northeast-5 erly from the intersection of Hudson Avenue and York Street, thence 6 southwesterly along said line to York Street, thence westerly along said 7 street to Bridge Street, thence southerly along said street to Prospect 8 9 Street, thence westerly along said street to Jay Street, thence southerly along said street to Manhattan Bridge Upper Roadway, thence south-10 easterly along said roadway to Nassau Street, thence easterly along said 11 street to Oratory Place, thence southerly along said place to Concord 12 Street, thence easterly along said street to Gold Street, thence south-13 erly along said street to Flatbush Avenue Extension, thence southeaster-14 ly along said extension to Flatbush Avenue, thence southeasterly along 15 said avenue to Bergen Street, thence southeasterly along said street to 16 17 6th Avenue, thence southerly along said avenue to Flatbush Avenue, thence southeasterly along said avenue to Prospect Place, thence south-18 easterly along said place to Underhill Avenue, thence southwesterly 19 along said avenue to St. Johns Place, thence southwesterly along said 20 place to Plaza Street East, thence southerly along said street to Plaza 21 Street West, thence westerly along said street to Prospect Park West, 22 thence southwesterly along Prospect Park West to 2nd Street, thence 23 northwesterly along said street to 6th Avenue, thence southwesterly 24 along said Avenue to 6th Street, thence southeasterly along said street 25 to 7th Avenue, thence southwesterly along said avenue to 7th Street, 26 thence northwesterly along said street to 6th Avenue, thence southwes-27 28 terly along said avenue to 17th Street, thence northwesterly along said street to 4th Avenue, thence northeasterly along said avenue to 12th 29 30 Street, thence northwesterly along said street to 3rd Avenue, thence northeasterly along said avenue to 9th Street, thence northwesterly 31 along said street to 2nd Avenue, thence southwesterly along said avenue 32 to 14th Street, thence northwesterly along said street to Hamilton Place, thence northeasterly along said place to 12th Street, thence 34 35 northwesterly along said street to a point on a line extended southeasterly from the Gowanus Canal, thence northwesterly along said line 36 extended to the Gowanus Canal, thence southwesterly along said canal to 37 38 Hamilton Avenue, thence northwesterly along said avenue to Smith Street, thence northeasterly along said street to West 9th Street, thence 39 northwesterly along said street to Gowanus Expressway, thence northwes-40 41 terly along said expressway to Huntington Street, thence northwesterly along Huntington Street to Hamilton Avenue, thence northwesterly along 42 43 said avenue to Luquer Street, thence northwesterly along said street to 44 Hicks Street, thence northeasterly along said street to Hamilton Avenue, thence northwesterly along said avenue to Rapelye Street, thence south-45 46 easterly along said street to Hicks Street, thence northeasterly along 47 said street to Woodhull Street, thence northwesterly along said street 48 to Columbia Street, thence northeasterly along said street to President Street, thence southeasterly along said street to Hicks Street, thence 49 50 northeasterly along said street to Sackett Street, thence northwesterly 51 along said street to Van Brunt Street, thence southwesterly along said 52 street to Commerce Street, thence northwesterly along said street to 53 Imlay Street, thence southwesterly along said street to Verona Street, 54 thence southeasterly along said street to Van Brunt Street, thence 55 southwesterly along said street to Pioneer Street, thence northwesterly along said street to a point on a line extended southeasterly from Clin-



4

5

wharf, thence northwesterly along said line extended to Clinton Wharf, thence northwesterly along said wharf to a line extended southeasterly from the Kings/New York county line to end of Clinton Wharf, thence along said line extended to the Kings/New York county line, thence northeasterly to a line extended from Little Street, the point and place of beginning.

53. Fifty-third district. In the county of Kings that part of the 7 borough of Brooklyn bounded by a line described as follows: Beginning at 8 the point where a line extended from Meeker Avenue meets the 9 Kings/Queens county border, thence southeasterly along the said border 10 to Putnam Avenue, thence southwesterly along said avenue to Ridgewood 11 Place, thence northeasterly along said place to Madison Street, thence southwesterly along said street to Irving Avenue, \* thence northwesterly 13 along said avenue to Woodbine Street, thence southwesterly along said 14 street to Central Avenue, thence northwesterly along said avenue to 15 Stockholm Street, thence southwesterly along said street to Evergreen Avenue, thence northwesterly along said avenue to Dekalb Avenue, thence 17 southwesterly on said avenue to Bushwick Avenue, thence northwesterly 18 along said avenue to Jefferson Street, thence southwesterly along said 19 street to Broadway, thence northwesterly along Broadway to Park Avenue, 20 thence westerly along said avenue to Sumner Avenue, thence northerly 21 along said boulevard to Broadway, thence northwesterly along Broadway to 22 Flushing Avenue, thence westerly along said avenue Throop Avenue, thence 23 southerly along said avenue to Park Avenue, thence westerly along said 24 avenue to Marcy Avenue, thence northerly along said avenue to Middleton 25 Street, thence northeasterly along said street to Throop Avenue, thence 26 northwesterly along said avenue to Broadway, thence northwesterly along 27 Broadway to Interstate-278, thence northeasterly along said interstate 28 highway to South 5th Street, thence northwesterly along said street to 29 the Williamsburg Bridge Ramp, thence northwesterly along said ramp to 30 Driggs Avenue, thence northeasterly along said avenue to Grant Street, thence southeasterly along said street to Roebling Street, thence 32 northeasterly along said street to Hope Street, thence southeasterly 33 along said street to Havemeyer Street, thence northeasterly along said 34 street to Metropolitan Avenue, thence easterly along said avenue to 35 Rodney Street, thence southerly along said street to Hope Street, thence 36 southeasterly along said - street to Keap Street, thence northeasterly 37 along said street to Union Avenue, thence northerly along said avenue to 38 Conselvea Street, thence easterly along said street to Manhattan Avenue, 39 thence southerly along said avenue to Metropolitan Avenue, thence east-40 erly along said avenue to Bushwick Avenue, thence northerly along said 41 avenue to Maspeth Avenue, thence northeasterly along said avenue to 42 Conselvea Street, thence westerly along said street to Woodpoint Road, 43 thence northerly along said road to Skillman Avenue, thence easterly 44 along said avenue to a line extending westerly from Debevoise Avenue, 45 thence easterly along said line to Debevoise Avenue, thence southerly 46 along said avenue to a point on a line extending west from Morgan Avenue 47 to Debevoise Avenue through the parking area of the housing fronting 48 Maspeth Avenue, thence easterly along said line to Morgan Avenue, thence 49 northerly along said avenue to Skillman Avenue, thence easterly along 50 said avenue to Vandevoort Avenue, thence northerly along said avenue to 51 Division Place, thence easterly along said place to Porter Avenue, 52 thence northerly along said avenue to Lombardy Street, thence northeast-53 erly along said street to a line extending west from the shore of 54 Newtown Creek, thence easterly along said line extended to the shore of 55 Newtown Creek, thence northerly along said shoreline to a line extending



3

4

6

7

8

9

10

11

12

13

14

15

16

17

18

19

20

21

22

23

24

25

26

27

28

29

30

31

32

33

34

35

36

37

38

39

40

41 42

43

44

45

46

47

48

49

50

51

52 53 A. 9525

southeasterly from Townsend Street, thence northwesterly along said line to Townsend Street, thence southeasterly along said street to Scott Avenue, thence northerly along said avenue to the shoreline of Newtown Creek, thence northwesterly along said shoreline of said creek to a line extended from Meeker Avenue to the Kings/Queens county border, thence northeasterly along said line extended to the Kings/Queens county border, the point and place of the beginning.

54. Fifty-fourth district. In the county of Kings, that part of the borough of Brooklyn bounded by a line described as follows: Beginning at a point where Putnam Avenue intersects the Kings County/Queens County line, thence southeasterly along said line to Pitkin Avenue, thence southwesterly along said avenue to Chestnut Street, thence southeasterly along said street to Belmont Avenue, thence southwesterly along said avenue to Atkins Avenue, thence northwesterly along said avenue to Pitkin Avenue, thence southwesterly along said avenue to Berriman Street, thence southeasterly along said street to Belmont Avenue, thence southwesterly along said avenue to Warwick Street, thence northwesterly along said street to Pitkin Avenue, thence northeasterly along said avenue to Ashford Street, thence northwesterly along said street to Liberty Avenue, thence southwesterly along said avenue to Jerome Street, thence northwesterly along said street to Atlantic Avenue, thence northeasterly along said avenue to Warwick Street, thence northwesterly along said street to Arlington Avenue, thence southwesterly along said avenue to Jamaica Avenue, thence southwesterly along said avenue to Fulton Street, thence northwesterly along said street to the Long Island Rail Road, thence northerly to the intersection of Truxton Street and Conway Street, thence northeasterly along Conway Street to Broadway, thence northwesterly along Broadway to Stewart Street, thence northeasterly along said street to Bushwick Avenue, thence northwesterly along said avenue to Weirfield Street, thence southwesterly along said street to Broadway, thence northwesterly along Broadway to Greene Avenue, thence southwesterly along said avenue to Patchen Avenue, thence northwesterly along said avenue to Broadway, thence northwesterly along Broadway to. Kosciuszko Street, thence southwesterly along said street to Stuyvesant Avenue, thence northwesterly along said avenue to Dekalb Avenue, thence southwesterly along said avenue to Sumner Avenue, thence northwesterly along said avenue to Pulaski Street, thence southwesterly along said street to Throop Avenue, thence northwesterly along said avenue to Flushing Avenue, thence northeasterly along said avenue to Broadway, thence southeasterly along Broadway to Marcus Garvey Boulevard, thence southeasterly a<u>long said boulevard to Park Avenue, thence</u> northeasterly along said avenue to Broadway, thence southeasterly along Broadway to Jefferson Street, thence northeasterly along said street to Bushwick Avenue, thence southeasterly along said avenue to Dekalb Avenue, thence northeasterly along said avenue to Evergreen Avenue, thence southeasterly along said avenue to Stockholm Street, thence northeasterly along street to Central Avenue, thence southeasterly along said avenue to Woodbine Street, thence northeasterly along said street to Irving Avenue, thence southeasterly along said avenue to Madison Street, thence northeasterly along said street to Ridgewood Place, thence southeasterly along said place to Putnam Avenue, northeasterly along said avenue to the Kings County/Queens County line, the point of beginning.

55. Fifty-fifth district. In the county of Kings, that part of the borough of Brooklyn bounded by a line described as follows: Beginning at the intersection of Weirfield Street and Bushwick Avenue, thence south-



51

52

53

54

55

easterly along said avenue to Stewart Street, thence southwesterly along said street to Broadway, thence southeasterly along Broadway to Conway Street, thence southwesterly along said street to Truxton Street, thence southwesterly along said street to a point on a line extended northeasterly from Fulton Street south of the baseball diamond to the inter-5 section of Truxton Street and Conway Street, thence southwesterly along 6 said line extended to Fulton Street, thence southeasterly along said 7 street to Broadway, thence southeasterly along Broadway to Jamaica 8 Avenue, thence northeasterly along said avenue to Arlington Avenue, 9 thence northeasterly along said avenue to Warwick Street, thence south-10 erly along said street to Atlantic Avenue, thence westerly along said 11 avenue to Jerome Street, thence southerly along said street to Liberty 12 Avenue, thence easterly along said avenue to Ashford Street, thence 13 southerly along said street to Pitkin Avenue, thence westerly along said 14 avenue to Warwick Street, thence southerly along said street to Belmont 15 Avenue, thence southwesterly along said avenue to Hinsdale Avenue, 16 thence southerly along said avenue to Sutter Avenue, thence southwester-17 ly along said avenue to Van Sinderen Avenue, thence southerly along said 18 avenue to a point on a line extended northeasterly from the intersection 19 of Riverdale Avenue and Junis Street, thence southwesterly along said 20 line to Riverdale Avenue, thence southwesterly along said avenue to 21 Amboy Street, thence northerly along said street to Livonia Avenue, 22 thence westerly along said avenue to Herzl Street, thence southerly 23 along said street to Newport Street, thence southwesterly along said 24 street to East 98th Street, thence northwesterly along said street to 25 Lenox Road, thence southwesterly along said road to the Rockaway Park-26 way, thence northwesterly along said parkway to Winthrop Street, thence 27 southwesterly along said street to East 96th Street, thence northwester-28 ly along said street to Rutland Road, thence southwesterly along said 29 road to East 92nd Street, thence northwesterly along said street to East 30 New York Avenue, thence southwesterly along said avenue to Utica Avenue, 31 thence northerly along said avenue to Prospect Place, thence easterly 32 along said place to Ralph Avenue, thence northerly along said avenue to 33 Herkimer Street, thence westerly along said street to Columbus Place, 34 thence southerly along said place to Atlantic Avenue, thence westerly 35 along said avenue to Kane Place, thence northerly along said place to 36 Herkimer Street, thence westerly along said street to Buffalo Avenue, 37 thence northerly along said avenue to Fulton Street, thence westerly 38 along said street to Patchen Avenue, thence northwesterly along said 39 avenue to Bainbridge Street, thence northeasterly along said street to 40 Howard Avenue, thence northwesterly along said avenue to Hancock Street, 41 thence northeasterly along said street to Saratoga Avenue, thence north-42 erly along said avenue to Broadway, thence southeasterly along Broadway 43 to Weirfield Street, thence northeasterly along said street to Bushwick 44 Avenue, the point of beginning. 45 56. Fifty-sixth district. In the county of Kings, that part of the 46 47 48 49

56. Fifty-sixth district. In the county of Kings, that part of the borough of Brooklyn bounded by a line described as follows: Beginning at a point where Nostrand Avenue intersects with Flushing Avenue, proceeding easterly along Flushing Avenue to Marcy Avenue, thence southerly along said avenue to Park Avenue, thence easterly along said avenue to Throop Avenue, thence southerly along said avenue to Pulaski Street, thence easterly along said street to Marcus Garvey Boulevard, thence southerly along said boulevard to De Kalb Avenue, thence easterly along said avenue to Kosciusko Street, thence easterly along said street to Broadway, thence southeasterly along Broadway to Patchen Avenue, thence southerly along



said avenue to Green Avenue, thence easterly along said avenue to Broad-1 way, thence southeasterly along Broadway to Saratoga Avenue, thence southerly along said avenue to Hancock Street, thence westerly along 3 said street to Howard Avenue, thence southerly along said avenue to 4 Bainbridge Street, thence westerly along said street to Patchen Avenue, 5 thence southerly along said avenue to Fulton Street, thence easterly 6 along said street to Buffalo Avenue, thence southerly along said avenue 7 to Herkimer Street, thence easterly along said street to Kane Place, 8 thence southerly along said place to Atlantic Avenue, thence easterly 9 along said avenue to Columbus Place, thence northerly along said place 10 to Herkimer Street, thence easterly along said street to Ralph Avenue, 11 thence southerly along said avenue to Prospect Place, thence westerly 12 along said place to Utica Avenue, thence southerly along said avenue to 13 the Eastern Parkway, thence westerly along said parkway to Kingston 14 Avenue, thence northerly along said avenue to St. John's Place, thence 15 easterly along said place to Albany Avenue, thence northerly along said 16 avenue to Park Place, thence westerly along said place to Kingston 17 Avenue, thence northerly along said avenue to Dean Street, thence 18 westerly along said street to New York Avenue, thence southerly along 19 said avenue to Bergen Street, thence westerly along said street to Nost-20 rand Avenue, thence northerly along said avenue to Flushing Avenue, the 21 22 point of beginning.

23

24

25

26

27

29

30 31

33

34

35 36

37

38

39

40

41

42

43

44

45 46

47

48

49

50

51 52

53

54

55

56

57. Fifty-seventh district. In the county of Kings, that part of the borough of Brooklyn bounded by a line described as follows: Beginning at the intersection of Jay Street and Prospect Street, thence easterly along Prospect Street to Bridge Street, thence northerly along said street to York Street, thence easterly along said street to Navy Street, thence southeasterly along said street to Park Avenue, thence easterly along said avenue to Carlton Avenue, thence southeasterly along said avenue to Willoughby Avenue, thence easterly along said avenue to Clermont Avenue, thence northwesterly along said avenue to Myrtle Avenue, thence easterly along said avenue to Washington Avenue, thence southerly along said avenue to Willoughby Avenue, thence easterly along said avenue to Hall Street, thence northerly along said street to Myrtle Avenue, thence easterly along said avenue to Kent Avenue, thence southerly along said avenue to Willoughby Avenue, thence easterly along said avenue to Franklin Avenue; thence northerly along said avenue to Myrtle Avenue, thence easterly along said avenue to Bedford Avenue, thence southerly along said avenue to Willoughby Avenue, thence easterly along said avenue to Sandford Street, thence northerly along said street to Myrtle Avenue, thence easterly along said avenue to Nostrand Avenue, thence southerly along said avenue to Bergen Street, thence westerly along said street to Rogers Avenue, thence southerly along said avenue to Empire Boulevard, thence westerly along said boulevard to Flatbush Avenue, thence northeasterly along said avenue to Plaza Street East, thence northeasterly along said street to St. Johns Place, thence northeasterly along said place to Underhill Avenue, thence northerly along said avenue to Prospect Place, thence northwesterly along said place to Flatbush Avenue Extension, thence northwesterly along said avenue to 6th Avenue, thence northeasterly along said avenue to Bergen Street, thence northwesterly along said street to Flatbush Avenue Extension, thence northwesterly along said avenue to Gold Street, thence northerly along said street to Concord Street, thence westerly along said street to Oratory Place, thence northerly along said place to Nassau Street, thence westerly along said street to Manhattan Bridge Upper Roadway, thence northwesterly along said roadway to Jay Street,



54

55

56

thence northerly along Jay Street to Prospect Street, the point and 1 place of beginning. 2 58. Fifty-eighth district. In the county of Kings, that part of the 3 borough of Brooklyn bounded by a line as described as follows: Beginning at a point where Rutland Road meets East 96th Street, thence southeast-5 erly along said street to Winthrop Street, thence northeasterly along 6 said street to Rockaway Parkway, thence southeasterly along said parkway 7 to Lenox Road, thence northeasterly along said road to East 98th Street, 8 thence southeasterly along said street to Newport Street, thence 9 northeasterly along said street to Herzl Street, thence southeasterly 10 along said street to Lott Avenue, thence northeasterly along said avenue 11 to Hopkinson Avenue, thence southeasterly along said avenue to Hegeman 12 Avenue, thence northeasterly along said avenue to Chester Street, thence 13 northwesterly along said street to Lott Avenue, thence northeasterly 14 along said avenue to Rockaway Avenue, thence southeasterly along said 15 avenue to Avenue D, thence northeasterly along said avenue to East 101st 16 Street, thence southeasterly along said street to Foster Avenue, thence 17 northeasterly along said avenue to East 105th Street, thence southeast-18 erly along said street to Flatlands Avenue, thence northeasterly along 19 said avenue to East 108th Street, thence southeasterly along said street 20 to Avenue N, thence southwesterly along said avenue to East 100th 21 Street, thence northwesterly along said street to Avenue M, thence southwesterly along said avenue to Rockaway Parkway, thence northwester-23 ly along said parkway to Trucklemans Lane, thence northeasterly along said lane to East 98th Street, thence northwesterly along said street to 25 Glenwood Road, thence southwesterly along said road to East 94th Street, thence southeasterly along said street to Conklin Avenue, thence south-27 westerly along said avenue to Durlan Place, thence northwesterly along 28 said place to Glenwood Road, thence northeasterly along said road to 29 East 92nd Street, thence northwesterly along said street to a point on a 30 line extended northeasterly from the intersection of School Lane and 31 Remsen Avenue, thence southwesterly along said line to Remsen Avenue, 32 thence northwesterly along said avenue to Long Island Rail Road, thence 33 southwesterly along said rail road to East 83rd Street, thence south-34 easterly along said street to Foster Avenue, thence southwesterly along 35 said avenue to East 82nd Street, thence southeasterly along said street 36 to Farragut Road, thence southwesterly along said road to East 56th 37 Street, thence northerly along said street to Preston Court, thence 38 southwesterly along said court to Kings Highway, thence northeasterly 39 along said highway to the Long Island Rail Road, thence northeasterly 40 along said rail road to E. 56th Street, thence northerly along said 41 street to Avenue D, thence westerly along said avenue to Schenectady 42 Avenue, thence southerly along said avenue to Foster Avenue, thence 43 westerly along said avenue to E.46th Street, thence southerly along said 44 street to Avenue G, thence westerly along said avenue to E.45th Street, 45 thence southerly along said street to Troy Place, thence southwesterly 46 along said place to Troy Avenue, thence southerly along said avenue to 47 Avenue H, thence westerly along said avenue to New York Avenue, thence northerly along said avenue to Glenwood Road, thence westerly along said 49 road to E.32nd Street, thence northerly along said street to Foster 50 Avenue, thence easterly along said avenue to New York Avenue, thence 51 northerly along said avenue to Avenue D, thence westerly along said 52 avenue to a line extended southerly midway between New York Avenue and



East 32nd Street, thence northerly along said line to a line extended

southwesterly from the intersection of New York Avenue and Clarendon

Road, thence northeasterly along said road to E.35th Street, thence

northerly along said street to Cortelyou Road, thence easterly along 1 said road to Brooklyn Avenue, thence northwesterly along said avenue to Linden Boulevard, thence easterly along said boulevard to Albany Avenue, thence northerly along said avenue to Lenox Road, thence northeasterly 4 along said road to East 46th Street, thence northerly along said street to Clarkson Avenue, thence northeasterly along said avenue to Schenecta-6 dy Avenue, thence southerly along said avenue to Lenox Road, thence 7 easterly along said road to East 48th Street, thence northerly along 8 9 said street to Clarkson Avenue, thence northeasterly along said avenue to Utica Avenue, thence northerly along said avenue to Winthrop Street, 10 thence westerly along said street to East 49th Street, thence northwes-11 terly along said street to Rutland Road, thence northeasterly along said 12 road to Utica Avenue, thence northerly along said avenue to East New 13 York Avenue, thence northeasterly along said avenue to East 92nd Street, 14 thence southeasterly along said street to Rutland Road, thence 15 northeasterly along said road to its intersection with East 96th street, 16 17 the point of beginning.

18

19

20

21

22

23 24

25

26

27

28

29 30

31 32

33 34

35

36

37

38 39

40

41

42 43

44

45

46

47

48

49

50

51

52

53

54

55 56

59. Fifty-ninth district. In the county of Kings, that part of the borough of Brooklyn bounded by a line described as follows: Beginning at a point where a line extended southerly from Bringham Street meets a point on the Kings/Queens County line, thence northerly along said county line to the shoreline, thence easterly along said shoreline, thence northerly along said shoreline to Knapp Street, thence northerly along said street to Allen Avenue, thence northeasterly along said avenue to Gerritsen Avenue, thence southeasterly along said avenue to Avenue X, thence northeasterly along said avenue to Burnett Street, thence northwesterly along said street to Avenue U, thence southwesterly along said avenue to Stuart Street, thence northwesterly along said street to Fillmore Avenue, thence southwesterly along said avenue to Gerritsen Avenue, thence northwesterly along said avenue to Avenue R, thence northeasterly along said avenue to Marine Parkway, thence northwesterly along said parkway to Quentin Road, thence northeasterly along said road to East 45th Street, thence northerly along said street to Avenue L, thence easterly along said avenue to East 46th Street, thence northerly along said street to Flatlands Avenue, thence northeasterly along said avenue to East 49th Street, thence northerly along said street to Avenue K, thence easterly along said avenue to East 52nd Street, thence northerly along said street to Avenue J, thence easterly along said avenue to Flatlands Avenue, thence northeasterly along said avenue to East 54th Street, thence northerly along said street to Avenue I, thence westerly along said avenue to East 53rd Street, thence northwesterly along said street to Glenwood Road, thence easterly along said road to Farragut Road, thence northeasterly along said road to East 82nd Street, thence northwesterly along said street to Foster Avenue, thence northeasterly along said avenue to East 83rd Street, thence northwesterly along said street to the Long Island Railroad tracks, thence northwesterly along said railroad tracks to Remsen Avenue, thence southeasterly along said avenue to a point where a line extended southwesterly from East 92nd Street meets School Lane, thence northeasterly along said line to East 92nd Street, thence southeasterly along said street to Glenwood Road, thence southwesterly along said road to Durland Place, thence southeasterly along said place to Conklin Avenue, thence northeasterly along said avenue to East 94th Street, thence northwesterly along said street to Glenwood Road, thence northeasterly along said road to East 98th Street, thence southeasterly along said street to Trucklemans Lane, thence southwesterly along said lane to Rockaway Parkway, thence southeasterly



2

3

5

6

7

8

9

10

11

12

13

14

15

16

17

18

19

20

21

22

23

24

25

26

27

28

29

30

31

32

33

34

35

36

37

38 39

along said parkway to Avenue M, thence northeasterly along said avenue to East 100th Street, thence southeasterly along said street to Avenue N, thence northeasterly along said avenue to East 108th Street, thence southeasterly along said street to Seaview Avenue, thence northeasterly along said avenue to the shoreline, thence southeasterly along said shoreline to a point where it meets a line extended southwesterly from the Kings/Queens County line, thence northeasterly along said line to the point and place of beginning.

Sixtieth district. In the county of Kings, that part of the borough of Brooklyn with a line described as follows: Beginning at the point where Liberty Avenue intersects the Kings/Queens counties border, thence southerly along said border to the shore of Jamaica Bay, thence southwesterly along said shoreline to the west bank of Fresh Creek Basin, thence northerly along said bank to a point where it intersects a line extended from Seaview Avenue, thence westerly along such line extended to Seaview Avenue, thence westerly along said avenue to East 108th Street, thence northwesterly along said street to Flatlands Avenue, thence southwesterly along said avenue to East 105th Street, thence northwesterly along said street to Stanley Avenue, thence southwesterly along said avenue to East 101st Street, thence northwesterly along said street to Avenue D, thence southwesterly along said avenue to Rockaway Avenue, thence northerly along said avenue to Lott Avenue, thence westerly along said avenue to Chester Street, thence southerly along said street to Hageman Avenue, thence westerly along said avenue to Boyland Street, thence northerly along said street to Lott Avenue, thence westerly along said avenue to Herzl Street, thence northerly along said street to Livonia Street, thence easterly along said street to Amboy Street, thence southerly along said street to Riverdale Avenue, thence easterly along said avenue to Van Sinderen Avenue, thence northerly along said avenue to Sutter Avenue, thence easterly along said avenue to Hinsdale Street, thence northerly along said street to Belmont Avenue, thence easterly along said avenue to Berriman Street, thence northerly along said street to Liberty Avenue, thence easterly along said avenue to Atkins Avenue, thence southerly along said avenue to Belmont Avenue, thence easterly along said avenue to Chestnut Street, thence northerly along said street to Liberty Avenue, thence easterly along said avenue to the Kings/Queens counties border, the point and place of beginning.

61. Sixty-first district. In the county of Richmond, that part of the 40 borough of Staten Island bounded by a line described as follows: Begin-41 ning at the point where Clifton Avenue intersects Edgewater Street, 42 thence northwesterly along said street to Willow Avenue, thence south-43 westerly along said avenue to Bay Street, thence southeasterly along 44 said street to Lynhurst Avenue, thence southwesterly along said avenue 45 to Langere Place, thence northeasterly along said place to a line 46 extended southwesterly from the Staten Island Rapid Transit Railroad to 47 Langere Place, thence northeasterly along said line, thence southwester-48 ly along Staten Island Rapid Transit Railroad to Tompkins Avenue, thence 49 northeasterly along said avenue to Greenfield Avenue, thence southwes-50 terly along said avenue to Osgood Avenue, thence southeasterly along a line extended from said avenue to the point where Staten Island Transit 52 Railroad tracks intersect Chestnut Avenue, thence southwesterly along 53 said railroad tracks to a line extended southeasterly from Steuben 54 Street, thence northwesterly along said street to Mosel Avenue, thence 55 southwesterly along said avenue to Mosel Loop, thence around said loop



to Mosel Avenue, thence southwesterly along said avenue to Narrows Road 1 North, thence northwesterly along said road to Dekalb Street, thence northwesterly along said street to Targee Street, thence northeasterly 3 along said street to Pierce Street, thence northwesterly along said street to Rhine Avenue, thence southwesterly along said avenue to Dekalb Street, thence northwesterly along said street to Richmond Road, thence 6 northeasterly along said road to Concord Place, thence northwesterly 7 along said place to the unnamed road midway between Richmond Road and 8 Starbuck Street, thence northeasterly along said road to Longview Road, 9 thence northwesterly along said road to Cedar Terrace, to a line 10 extended southeasterly from Wagner College Campus Road, thence northwes-11 terly along said line, thence northwesterly along Wagner College Campus 12 Road to Signal Hill Road, thence northwesterly along said road to Howard 13 Avenue, thence westerly along said avenue to Highland Avenue, thence 14 northerly along said avenue to Arlo Road, thence northeasterly along 15 said road to Howard Avenue, thence northerly along said avenue to Greta 16 Place, thence westerly along said place to Duncan Road, thence northerly 17 along said road to Theresa Place, thence easterly along said place to 18 Victory Boulevard, thence northerly along said boulevard to Forest 19 Avenue, thence westerly along said avenue to Greenwood Avenue, thence 20 southerly along said avenue to a line extending easterly from Wells 21 Court, thence westerly along said line extended to University Place, 22 thence southerly along said place to Revere Street, thence westerly 23 along said street to Lakewood Road, thence southerly along said road to 24 the Silver Lakes Golf Course property line, thence southwesterly along 25 said property line to the intersection of said line and Croton Avenue at 26 Metropolitan Avenue, thence westerly along Croton Avenue to Bard Avenue, 27 thence southwesterly along said avenue to Clove Road, thence northwes-28 terly along said road to Martling Avenue, thence southwesterly along 29 said avenue to Brookside Avenue, thence northwesterly along said avenue 30 to College Avenue, thence westerly along said avenue to Ohio Place, 31 thence southerly along said place to Maine Avenue, thence easterly along said avenue to Virginia Place, thence southerly along said place to 33 Constant Avenue, thence westerly along said avenue to Jewett Avenue, 34 thence southerly along said avenue to The Boulevard, thence westerly 35 36 along said boulevard to Wardwell Avenue, thence northerly along said avenue to College Avenue, thence westerly along said avenue to Dickie 37 Avenue, thence southerly along said avenue to Lathrop Avenue, thence 38 westerly along said avenue to Livermore Avenue, thence southerly along 39 said avenue to Leonard Avenue, thence westerly along said avenue to 40 41 Woolley Avenue, thence southerly along said avenue to Waters Avenue, 42 thence easterly along said avenue to Livermore Avenue, thence southerly along said avenue to a line extended easterly from Delmore Street, 43 thence westerly along said line to said street, thence westerly along 44 said street to Woolley Avenue thence southerly along said avenue to 45 Victory Boulevard, thence westerly along said boulevard to Interstate 46 278, thence northwesterly along said interstate to Richmond Avenue, 47 thence northerly along said avenue to the walkway of the Baron Hirsch 48 Cemetery located between Peter Street and Holiday Way, thence westerly 49 50 along said walkway to a line extended westerly from Fransesca Lane, south of Benjamin Drive, thence westerly along said line to Fransesca 51 Lane, thence northerly along said lane to Forest Avenue, thence westerly 52 along said avenue to Harbor Road, thence northerly along said road to 53 the New York/New Jersey state line, thence easterly along said line to the Kings/Richmond County line, thence southerly along said line to a 55 point where it intersects a line extended from Clifton Avenue, thence



westerly along said line extended to point where Clifton Avenue inter-1 sects with Edgewater Street, the point and place of beginning. 2 62. Sixty-second district. In the county of Richmond that part of the 3 borough of Staten Island bounded by a line described as follows: Begin-4 ning at the intersection of Todt Hill Road and Ocean Terrace, thence 5 southeasterly along Todt Hill Road to Circle Road, thence northeasterly 6 along said road to Buttonwood Road, thence southeasterly along said road 7 to Saint James Place, thence southeasterly along said place to Benedict 8 Road, thence southerly along said road to Saint George Drive, thence 9 southerly along said drive to Romer Road, thence southwesterly along 10 said road to Four Corners Road, thence southeasterly along said road to 11 Richmond Road, thence southwesterly along said road to Seaver Avenue, 12 thence southeasterly along said avenue to Jefferson Street, thence 13 southwesterly along said street to Railroad Avenue, thence southwesterly 14 along said avenue to Jefferson Avenue, thence southeasterly along said 15 avenue to Railroad Avenue, thence southwesterly along said avenue to New 16 Dorp Plaza, thence southwesterly along said plaza to Anthony J. Crecca 17 Jr. Plaza, thence southwesterly along said plaza to South Railroad 18 Avenue, thence southwesterly along said avenue to Emmett Avenue, thence 19 northwesterly along said avenue to South Railroad Avenue, thence south-20 westerly along said avenue to Amboy Road, thence northeasterly along 21 said road to railroad tracks, thence southeasterly along said tracks to 22 Giffords Lane, thence northwesterly along said lane to Baltimore Street, 23 thence southwesterly along said street to a line extended northeasterly 24 from Baltimore Street, thence southwesterly along said line to Baltimore 25 Street, thence southwesterly along said street to Lamoka Avenue, thence 26 westerly along said avenue to Eltingville Boulevard, thence southerly 27 along said boulevard to Wilson Avenue, thence southwesterly along said 28 avenue to Richmond Avenue, thence southeasterly along said avenue to 29 Amboy Road, thence easterly along said road to Old Amboy Road, thence 30 easterly along said road to Winchester Avenue, thence southeasterly 31 along said avenue to Oakdale Street, thence northeasterly along said 32 street to Thornycroft Avenue, thence southeasterly along said avenue to 33 Sycamore Street, thence northeasterly along said street to Pacific 34 Avenue, thence southeasterly along said avenue to Highland Boulevard, 35 thence southwesterly along said boulevard to Littlefield Avenue, thence 36 southeasterly along said avenue to Tennyson Drive, thence southwesterly 37 along said drive to Thornycroft Avenue, thence southeasterly along said 38 avenue to a line extended northwesterly from the shoreline, thence 39 southeasterly along said line to the shoreline, thence northeasterly 40 along said shoreline to the southwesterly border of the National Wild-41 life Refuge, thence a line extended from the midpoint in the Atlantic 42 Ocean between Crookes Point and the southwesterly border of the National 43 Wildlife Refuge, thence southeasterly along said line to a line extended northeasterly from a point where a line extended southeasterly from 45 Robinson Street meets a line extended southwesterly from Lynn Street, thence southwesterly along said line extended to said point, thence 47 southeasterly from said point to the New York/New Jersey State Line, 48 thence easterly along said state line to a line extended northerly from 49 Alverson Avenue, thence southerly along said line to shoreline of Staten 50 Island, thence southwesterly along said shoreline to a point on a line 51 extended northerly from Saint Lukes Avenue, thence southerly along said 52 line to Arthur Kill Road, thence northeasterly along said road to Huguenot Road, thence southeasterly along said road to Avon Green, 54 thence northeasterly along said green to Russek Drive, thence northwesterly along said drive to Geyser Drive, thence easterly along said drive



to the footpath at the intersection of Geyser Drive and Myrna Lane, 1 thence northwesterly along said footpath to its end at Arden Avenue, 2 thence southeasterly along said avenue to Vespa Avenue, thence southwesterly along said avenue to Almond Street, thence southeasterly along said street to Woodrow Road, thence northeasterly along said road to Arden Avenue, thence northwesterly along said avenue to Halpin Avenue, 6 thence northeasterly along said avenue to Carlton Boulevard, thence 7 northwesterly along said boulevard to Legate Avenue, thence northeaster-8 ly along said avenue to Halpin Avenue, thence southwesterly along said 9 avenue to Regina Lane, thence southeasterly along said lane to Woodrow 10 Road, thence northeasterly along said road to Grantwood Avenue, thence 11 southerly along said avenue to a line extended northwesterly from Grant-12 wood Avenue, thence southeasterly along said line to Grantwood Avenue, 13 thence southerly along said avenue to Woehrle Avenue, thence northeast-14 erly along said avenue to Smyrna Avenue, thence southeasterly along said 15 avenue to Drumgoole Road West, thence northeasterly along said road to Anadale Road, thence northerly along said road to Arthur Kill Road, 17 thence southeasterly along said road to Futurity Place, thence south-18 easterly along said place to Token Street, thence northeasterly along 19 said street to Crossfield Avenue, thence southeasterly from said avenue 20 to Ladd Avenue, thence northeasterly along said avenue to Arthur Kill 21 Road, thence southeasterly along said road to a point where Ridgewood 22 Avenue and the Fresh Kills Park line meet Arthur Kill Road, thence 23 northeasterly along Fresh Kills Park Line to a point on a line extended 24 northeasterly from the westernmost bend of Revere Lane, thence south-25 easterly along said lane to Arthur Kill Road, thence northeasterly along 26 said road to Richmond Hill Road, thence northwesterly along said road to 27 Edinboro Road, thence easterly along said road to a line extended south-28 westerly from Rigby Avenue, thence northeasterly along said line to 29 30 Rigby Avenue, thence southerly along said avenue to Edinboro Road, thence northeasterly along said road to a line extended northwesterly 31 from Manor Court, thence southeasterly along said line to a line 32 extended westerly from Lighthouse Avenue, thence easterly along said 33 34 line to a line extended northwesterly from Nugent Street, thence southeasterly along said line to Nugent Street, thence northeasterly along said street to Lawn Avenue, thence southeasterly along said avenue to 36 Saint George Road, thence easterly along said road to Rockland Avenue, 37 thence northeasterly along said avenue to Nevada Avenue, thence 38 39 northeasterly along said avenue to Sloane Avenue, thence southwesterly 40 along said avenue to a line extended southeasterly from Manor Road, thence northwesterly along said line to Manor Road, thence northeasterly 41 along said road to Fanning Street, thence northerly along said street to 42 Portage Avenue, thence easterly along said avenue to Manor Road, thence 43 northeasterly along said road to Ocean Terrace, thence easterly along 44 45 said terrace to Todt Hill Road, the point and place of beginning. 46 47

63. Sixty-third district. In the county of Richmond, that part of the borough of Staten Island bounded by a line described as follows: Beginning at the point where the New York/New Jersey border intersects with a line extended northwesterly from Harbor Road, thence southeasterly along said line to Harbor Road, thence southerly along said road to Forest Avenue, thence easterly along said avenue to Summerfield Place, thence southerly along said place to Francesca Lane, thence southerly along said lane to Ludwig Lane, thence easterly along said lane to a line extended westerly from Baron Hirch Cemetery Pathway, thence easterly along said line to said pathway, thence southeasterly along said pathway to Richmond Avenue, thence southwesterly along said avenue to the Staten

48

49

50

51

52

53

54 55

56



A. 9525

92

Island Expressway, thence southeasterly along said expressway to Victory Boulevard, thence northeasterly along said boulevard to Woolley Avenue, 2 thence northerly along said avenue to Delmore Street, thence easterly along said street a line extended westerly from Livermore Avenue, thence easterly along said line extended to Livermore Avenue, thence northerly 5 along said avenue to Waters Avenue, thence westerly along said avenue to Woolley Avenue, thence northerly along said avenue to Leonard Avenue, 7 thence easterly along said avenue to Livermore Avenue, thence northerly 8 along said avenue to Lathrop Avenue, thence easterly along said avenue 9 to Dickie Avenue, thence northerly along said avenue to College Avenue, 10 thence easterly along said avenue to Wardwell Avenue, thence southerly 11 along said avenue to The Blvd, thence southeasterly along said boulevard 12 to Jewett Avenue, thence northerly along said avenue to Constant Avenue, 13 thence easterly along said avenue to Virginia Place, thence northerly 14 along said place to Maine Avenue, thence westerly along said avenue to 15 Ohio Place, thence northerly along said place to College Avenue, thence 16 westerly along said avenue to Brookside Avenue, thence southeasterly 17 along said avenue to Martling Avenue, thence northeasterly along said 18 avenue to Clove Road, thence southeasterly along said road to Bard 19 Avenue, thence northeasterly along said avenue to Croton Avenue, thence 20 easterly along said avenue to the border of Silver Lake Golf Course, 21 thence northeasterly along said border to Lakewood Road, thence norther-22 ly along said road to Revere Street, thence northeasterly along said 23 street to University Place, thence northerly along said place to a point 24 on a line extended westerly from Greenwood Avenue, thence easterly along 25 said line to Greenwood Avenue, thence northerly along said avenue to 26 Forrest Avenue, thence easterly along said avenue to Victory Boulevard, 27 thence southwesterly along said boulevard to Theresa Place, thence east-28 erly along said place to Duncan Road, thence southerly along said road 29 to Greta Place, thence easterly along said place to Howard Avenue, 30 thence southerly along said avenue to Arlo Road, thence southwesterly 31 along said road to Highland Avenue, thence southerly along said avenue 32 to Howard Avenue, thence northeasterly along said avenue to Signal Hill 33 Road on Wagner College Campus, thence southeasterly along said road to a 34 point where it meets a line extended northwesterly from Cedar Terrace to 35 Signal Hill Road, thence southeasterly along said line to said terrace, 36 thence southeasterly along said terrace to Longview Road, thence south-37 easterly along said road to a line extended northeasterly from Concord 38 Place, thence southwesterly along said line to Concord Place, thence 39 southeasterly along said place to Richmond Road, thence southerly along 40 said road to Dekalb Street, thence southeasterly along said street to 41 Rhine Avenue, thence northeasterly along said avenue to Pierce Street, 42 43 thence southeasterly along said street to Targee Street, thence southwesterly along said street to Interstate 278, thence northwesterly along 44 said expressway to Richmond Road, thence southwesterly along said road 45 to Clove Road, thence southeasterly along said road to Targee Street, 46 thence southwesterly along said street to Baltic Avenue, thence south-47 easterly along said avenue to a line extended northwesterly from West 48 Fingerboard Road between Stonegate Drive and North Railroad Avenue, 49 thence southeasterly along said line extended to West Fingerboard Road, 50 thence southwesterly along said road to Targee Street, thence northerly 51 along said street to Columbus Avenue, thence westerly along said avenue 52 to Richmond Road, thence southeasterly along said road to Old Town Road, 53 thence southeasterly along said road to Savin Court, thence southwester-54 ly along said court to Whitaker Place, thence southeasterly along said 55



place to Wilson Street, thence southwesterly along said street to

Newberry Street, thence southeasterly along said street to Remsen Street, thence southwesterly along said street to Burgher Avenue, thence northwesterly along said avenue to Bear Street, thence southwesterly along said street to Alter Avenue, thence northwesterly along said avenue to Jefferson Street, thence southwesterly along said street to 5 Seaver Avenue, thence northwesterly along said avenue to Richmond Road, thence northeasterly along said road to Four Corners Road, thence 7 westerly along said road to Romer Road, thence northerly along said road 8 to Saint George Drive, thence northwesterly along said drive to Benedict 9 Road, thence northwesterly along said road to Saint James Place, thence 10 southwesterly along said place to Buttonwood Road, thence northwesterly 11 along said road to Circle Road, thence southwesterly along said road to Todt Hill Road, thence northwesterly along said road to Ocean Terrace, 13 thence westerly along said terrace to Manor Road, thence southerly along said road to Portage Avenue, thence westerly along said avenue to 15 Fanning Street, thence southerly along said street to Manor Road, thence 16 southwesterly along said road to a line extended northwesterly from 17 Sloane Avenue, thence southeasterly along said line to Sloane Avenue, 18 thence southeasterly along said avenue to Nevada Avenue, thence south-19 easterly along said avenue to Rockland Avenue, thence southeasterly 20 along said avenue to Saint George Road, thence southwesterly along said 21 road to Lawn Avenue, thence northerly along said avenue to Nugent 22 Street, thence southwesterly along said street to a line extended east-23 erly from Nugent Street, thence westerly along said line to Nugent 24 Street, thence westerly along said street to a line extended easterly from Lighthouse Avenue, thence westerly along said line to Lighthouse 26 Avenue, thence westerly to a line extended easterly from the end of 27 Manor Court, thence westerly along said line to Manor Court, thence 28 westerly along said court to a footpath extended southerly from Edinboro Road to Manor Court, thence westerly along said road through the north-30 erly side of the traffic circle to Richmond Hill Road, thence southeasterly along said road to Arthur Kill Road, thence southwesterly along 32 said road to Revere Lane, thence northwesterly along said lane to Franklin Lane, thence northerly along said lane to a line extended southwes-34 terly from the Richmond Creek to said lane, thence northeasterly along 35 said line to said creek, thence southwesterly along said creek to a 36 point where it meets a 11me extended northeasterly from the intersection 37 of Arthur Kill Road and Ridgewood Avenue, thence southwesterly along 38 said line to Arthur Kill Road, thence northwesterly along said road to 39 Ladd Avenue, thence westerly along said avenue to Crossfield Avenue, 40 thence northerly along said avenue to Token Street, thence westerly 41 along said street to Futurity Place, thence northerly along said place to Arthur Kill Road, thence northwesterly along said road to Annadale 43 Road, thence southerly along said road to Drumgoole Road, thence southwesterly along said road to Smyrna Avenue, thence westerly along said 45 avenue to Woehrle Avenue, thence southerly along said avenue to Grant-46 wood Avenue, thence northwesterly along said avenue to Woodrow Road, 47 thence southwesterly along said road to Regina Lane, thence northwester-48 ly along said lane to Halpin Avenue, thence northerly along said avenue 49 to Legate Avenue, thence southwesterly along said avenue to Carlton 50 Boulevard, thence southeasterly along said boulevard to Halpin Avenue, 52 thence southwesterly along said avenue to Arden Avenue, thence south-53 easterly along said avenue to Woodrow Road, thence southwesterly along 54 said road to Almond Street, thence northeasterly along said street to Vespa Avenue, thence northeasterly along said avenue to Arden Avenue, 55 thence northwesterly along said avenue to a line extended northeasterly 56



13

15

16

17

18

19

20

21

22

23

24

25

26

27

28

29

30

31

32

33

34

35

36

37

38

39

40

41

42

43

44

45

46

47

48

49

50

51

52

53

54

55

56

from Geyser Drive, thence southwesterly along said line to Geyser Drive, 1 thence westerly along said drive to Russek Drive, thence southerly along 2 said drive to Avon Green, thence westerly along said green to Huguenot 3 Avenue, thence northerly along said avenue to Arthur Kill Road, thence 4 westerly along said road to a line extending southerly from the Arthur 5 Kill shoreline to Saint Lukes Avenue, thence northerly along said line 6 to said shoreline, thence northeasterly along said shoreline to a line 7 extended easterly from the New York/New Jersey state border to an inlet, 8 thence westerly along said line to said border, thence northeasterly 9 along said border to a line extended northwesterly from the end of 10 Harbor Road, the point and place of beginning. 11

64. Sixty-fourth district. In the county of Kings, that part of the borough of Brooklyn bounded by a line described as follows: Beginning at a point on the Kings County/New Jersey State Line to a line extended northwesterly from the northern right-of-way of the Belt Parkway, thence southeasterly along said line extended to a point at the end of Colonial Road at Wakeman Place, thence southwesterly along said road to 68th Street, thence southeasterly along said street to Ridge Boulevard, thence southwesterly along said boulevard to 71st Street, thence southeasterly along said street to 3rd Avenue, thence southwesterly along said avenue to 72nd Street, thence southeasterly along said street to Ridge Court, thence northeasterly along said court until its end, thence to a line extended southwesterly from Ovington Avenue to the end of said court, thence northeasterly along said line extended to Ovington Avenue, thence southeasterly along said avenue to 4th Avenue, thence northeasterly along said avenue to 69th Street, thence southeasterly along said street to 6th Avenue, thence northerly along said avenue to Erik Place, thence southeasterly on said place to 7th Avenue, thence southerly along said avenue to a line extended from the northern end of Stewart Avenue northeasterly to 7th Avenue, thence southwesterly along said line extended to the northern end of Stewart Avenue, thence southwesterly along said avenue to Ovington Avenue, thence southeasterly along said avenue to 7th Avenue, thence southerly along said avenue to 79th street, thence westerly along said street to 3rd Avenue, thence northerly along said avenue to 78th Street, thence northwesterly along said street to Ridge Boulevard, thence southwesterly along said boulevard to 80th Street, thence northwesterly along said street to Colonial Road, thence southwesterly along said road to 81st Street, thence northwesterly along said street to Narrows Avenue, thence southwesterly along said avenue to 83rd Street, thence westerly along said street to Shore Road, thence southwesterly along said road to the intersection of Belt Parkway and Interstate 278, thence southwesterly along said interstate to the Verrazano-Narrows Bridge, thence southwesterly along said bridge to the Kings/Richmond county line, thence northerly along said line to the Kings County/New Jersey State line, the point and place of beginning; Furthermore, in the county of Richmond, that part of the borough of Staten Island bounded by a line described as follows: Beginning at a point where the Verrazano-Narrows Bridge meets the Kings/Richmond county line, thence southerly along the Richmond county line to a point where said line meets the New York/New Jersey State border, thence southwesterly along said border, thence to a point intersecting a line extended southeasterly from Armstrong Avenue, thence northwesterly along said line to the intersection of said line and a line extended southerly from Point Street, thence northerly along said line to its intersection with a line extended southeasterly from the end of Robinson Avenue, thence northwesterly along said line to Thornycroft Avenue, thence northwester-



ly along said avenue to Tennyson Drive, thence northeasterly along said drive to Littlefield Avenue, thence northwesterly along said avenue to Hylan Boulevard, thence northeasterly along said boulevard to Pacific 3 Avenue, thence northwesterly along said avenue to Sycamore Street, thence southwesterly along said street to Thornycroft Avenue, thence 5 northwesterly along said avenue to Oakdale Street, thence southwesterly 6 along said street to Winchester Avenue, thence northwesterly along said 7 avenue to Old Amboy Road, thence westerly along said road to Amboy Road, thence southwesterly along said road to Richmond Avenue, thence 9 northwesterly along said avenue to Wilson Avenue, thence northeasterly 10 along said avenue to Eltingville Boulevard, thence northerly along said 11 12 boulevard to Lamoka Avenue, thence northeasterly along said avenue to Baltimore Street, thence northeasterly along said street to Giffords 13 Lane, thence southerly along said lane to Staten Island Railroad, thence 14 northeasterly along said railroad to Amboy Road, thence southwesterly 15 16 along said road to South Railroad Avenue, thence northeasterly along said avenue to Emmet Avenue, thence southeasterly along said avenue to 17 18 South Railroad Avenue, thence northeasterly along said avenue to Jeffer-Avenue, thence northwesterly along said avenue to North Railroad 19 20 Avenue, thence northeasterly along said avenue to Jefferson Street, 21 thence northeasterly along said street to Alter Avenue, thence south-22 easterly along said avenue to Bear Street, thence northeasterly along 23 said street to Burgher Avenue, thence southeasterly along said avenue to Remsen Street, thence northeasterly along said street to Newberry 24 Avenue, thence northwesterly along said avenue to Wilson Street, thence 25 northeasterly along said street to Whitaker Place, thence northwesterly 26 27 along said place to Savin Court, thence northeasterly along said court 28 to Old Town Road, thence northwesterly along said road to Richmond Road, thence northerly along said road to Columbus Avenue, thence easterly 29 30 along said avenue to Targee Street, thence southerly along said street 31 to West Fingerboard Road, thence northeasterly along said road to a 32 point where a line extended southeasterly from the end of Baltic Avenue 33 meets a point on said road between Stonegate Drive and North Railroad Avenue, thence northwesterly along said line extended to Baltic Avenue, 34 35 thence northwesterly along said avenue to Targee Street, thence northeasterly along said street to Clove Road, thence northwesterly 36 37 along said road to Richmond Road, thence northeasterly along said road 38 to the Staten Island Expressway, thence southeasterly along said 39 expressway to Targee Street, thence northeasterly along said street to 40 Dekalb Street, thence southeasterly along said street to Narrows Road, 41 thence southeasterly along said road to Mosel Avenue, thence northeast-42 erly along said avenue to Mosel Loop, thence northeasterly along said 43 loop to Mosel Avenue, thence northeasterly along said avenue to Steuben 44 Street, thence southeasterly along said street to a line extended 45 northwesterly from Staten Island Railroad, thence southeasterly along said line extended to railroad tracks, thence northeasterly along said 46 47 tracks to White Plains Avenue to a line extended southeasterly from 48 where Osgood Avenue and Mosel Avenue meet, thence northwesterly along a 49 line extended to Osgood Avenue, thence northwesterly along said avenue 50 to Greenfield Avenue, thence northeasterly along said avenue to Tompkins 51 Avenue, thence southeasterly along said avenue to the railroad tracks, 52 thence northeasterly along said tracks to a line extended northeasterly 53 from Langere Place, thence southwesterly along said line extended to 54 Langere Place, thence southwesterly along said place to Lynhurst Avenue, 55 thence northeasterly along said avenue to Bay Street, thence northwesterly along said street to Willow Avenue, thence northeasterly along



said avenue to Edgewater Street, thence southeasterly along said street

to Clifton Avenue to a line extended southwesterly from the Richmond/Kings county line, thence northeasterly along said line extended to the Richmond county line, thence southeasterly along said county line to the Verrazano-Narrows Bridge, the point and place of 5 beginning. 6 65. Sixty-fifth district. In the county of New York, that part of the 7 borough of Manhattan bounded by a line as described as follows: Begin-8 ning at a point where Columbia Street meets the Williamsburg Bridge, 9 thence southeasterly along said bridge to a point where it intersects 10 with the shore of the East River, thence southerly along said shore to a 11 point where it intersects with a line extended southeasterly from Grand 12 Street, thence easterly along said line extended to a point where it intersects with the New York/Kings county line, thence southwesterly and thence northwesterly along said county line encompassing Governor's 15 Island to the New York/New Jersey state line, thence northerly along 16 said state line to a point on a line extended from Watts Street through 17 the waters of the Hudson River, thence easterly and thence southerly 18 through the waters of said river, excluding any Westside piers, to a 19 point from a line extended westerly from Dey Street, thence easterly 20 along said line extended to a line extended northeasterly from Espla-21 nade, thence northeasterly along said line extended to Esplanade, thence northeasterly along Esplanade to Vesey Street, thence southeasterly along said street to Church Street, thence southerly along said street to Fulton Street, thence southeasterly along said street to Nassau 25 Street, thence northeasterly along said street to Ann Street, thence northwesterly along said street to Park Row, thence northeasterly along 27 said row to Beekman Street, thence southeasterly along said street to William Street, thence northeasterly along said street to Spruce Street, 29 thence southeasterly along said street to Gold Street, thence northeast-30 erly along said street which becomes Rose Street, thence northeasterly 31 along said street to Brooklyn Bridge Ramp, thence northwesterly along 32 said ramp to Park Row, thence westerly along said row to Centre Street, 33 thence northeasterly along said street to Lafayette Street, thence 34 northwesterly along said street to Duane Street, thence easterly along 35 said street to Centre Street, thence northeasterly along said street to 36 Pearl Street, thence along a line extended southwesterly from Lafayette 37 Street, thence northwesterly along said line extended to Lafayette 38 Street, thence northeasterly along said street to Walker Street, thence northwesterly along said street to Cortlandt Alley, thence northeasterly 40 along said alley to Canal Street, thence southeasterly along said street 41 to Baxter Street, thence northeasterly along said street to Hester 42 Street, thence northwesterly along said street to Centre Street, thence northeasterly along said street to Howard Street, thence northwesterly along said street to Crosby Street, thence northeasterly along said 45 street to Broome Street, thence southeasterly along said street to 46 Cleveland Place, thence northerly along said place to Spring Street, 47 thence easterly along said street to Mulberry Street, thence northeast-48 erly along said street to East Houston Street, thence easterly along 49 said street to Elizabeth Street, thence southerly along said street to Prince Street, thence easterly along said street to Bowery, thence 51 northeasterly along Bowery to East 1st Street, thence southeasterly 52 along said street to 2nd Avenue, thence southerly along said avenue to 53 East Houston Street, thence easterly along said street to 1st Avenue, thence northeasterly along said avenue to East 2nd Street, thence southeasterly along said street to Avenue A, thence northeasterly along said



avenue to East 5th Street, thence southeasterly along said street to Avenue B, thence southwesterly along said avenue to East Houston Street, 2 thence westerly along said street to Norfolk Street, thence southerly 3 along said street to Stanton Street, thence southeasterly along said 4 street to Ridge Street, thence southerly along said street to Rivington 5 Street, thence southeasterly along said street to Pitt Street, thence 6 southerly along said street to Delancey Street, thence easterly along 7 said street to Bialystoker Place, thence northerly along said place 8 which becomes Willet Street, thence along a line extended southerly from 9 Stanton Street, thence northerly along said line extended to Stanton 10 Street, thence easterly along said street to a line extended westerly 11 from Columbia Street, thence easterly along said line extended to Colum-12 bia Street, thence southerly along said street to the intersection with 13 the Williamsburg Bridge, the point of beginning, and those areas known 14 as Ellis Island and Liberty Island, each of which is a non-contiguous 15 portion of this county. 16

17

18

19

20

21

22

23

24

25

26

27

28

29

30

31

32

33

34

35

36

37

38

39

40

41

42

43

44

45

46 47

48

49

50

51

53

54

55

66. Sixty-sixth district. In the county of New York that part of the borough of Manhattan bounded by a line described as follows: Beginning at a point where East 13th Street and 1st Avenue intersect, thence southwesterly along 1st Avenue to East Houston Street, thence northwesterly along said street to Second Avenue, thence northeasterly along said avenue to East 1st Street, thence northwesterly along said street to Bowery, thence southwesterly along Bowery to Prince Street, thence northwesterly along said street to Elizabeth Street, thence northeasterly along said street to East Houston Street, thence northwesterly along said street to Mulberry Street, thence southwesterly along said street to Spring Street, thence northwesterly along said street to Cleveland Place, thence southwesterly along said place to Broome Street, thence northwesterly along said street to Crosby Street, thence southeasterly along said street to Howard Street, thence southeasterly along said street to Centre Street, thence southwesterly along said street to Hester Street, thence southeasterly along said street to Baxter Street, thence southwesterly along said street to Canal Street, thence northwesterly along said street to Cortlandt Alley, thence southwesterly along said alley to Walker Street, thence southeasterly along said street to Lafayette Street, thence southwesterly along said street to a line extended northwesterly from Pearl Street to Lafayette Street, thence southeasterly along said line to the intersection of Pearl Street and Centre Street, thence southwesterly along said street to Duane Street, thence northwesterly along said street to Lafayette Street, thence southwesterly along said street to Centre Street, thence southwesterly along said street to Avenue of the Finest, thence southeasterly along said avenue to the Brooklyn Bridge Promenade, thence southeasterly along the Brooklyn Bridge Promenade to Rose Street, thence southwesterly along said street to Gold Street, thence southwesterly along said street to Spruce Street, thence northwesterly along said street to William Street, thence southwesterly along said street to Beekman Street, thence northwesterly along said street to Park Row, thence southwesterly along Park Row to Ann Street, thence southeasterly along said street to Nassau Street, thence southwesterly along said street to Fulton Street, thence northwesterly along said street to Church Street, thence northeasterly along said street to Vesey Street, thence northwesterly along said street to North End Avenue, thence up the Esplanade to the point which it turns easterly, thence along a line extended northerly from said point, thence northerly along said line from a line extended westerly from Watts Street, thence westerly along said line to the New York-New



Jersey border, thence northwesterly along said border to a line extended northwesterly from the intersection of 11th Avenue and West 14th Street, thence southeasterly along said line to said intersection, thence north-3 erly along said avenue to West 17th Street, thence southeasterly along 4 said street to 10th Avenue, thence southwesterly along said avenue to 5 West 16th Street, thence southeasterly along said street to 8th Avenue, 6 thence southwesterly along said avenue to West 14th Street, thence 7 southeasterly along said street to 5th Avenue, thence northeasterly 8 along said avenue to East 16th Street, thence southeasterly along said 9 Street to Union Square West, thence southwesterly along Union Square 10 West to East 14th Street, thence southeasterly along said street to 2nd 11 Avenue, thence southwesterly along said avenue to East 13th Street, 12 thence southeasterly along said street to the intersection of East 13th 13 Street and 1st Avenue, the point of beginning. 14

S. 6696

67. Sixty-seventh district. In the county of New York that part of the 15 borough of Manhattan bounded by a line described as follows: Beginning 16 at a point where the New York/New Jersey state line meets a line 17 extended northwesterly from West 90th Street, thence southeasterly along 18 said line extended to West 90th Street, thence southeasterly along said 19 street to West End Avenue, thence northeasterly along said avenue to 20 West 93rd Street, thence southeasterly along said street to Amsterdam 21 Avenue, thence southwesterly along said avenue to West 91st Street, 22 thence southeasterly along said street to the northwesternmost pedestri-23 an pathway, thence southwesterly along said pathway to West 90th Street, 24 thence northwesterly along said street to Amsterdam Avenue, thence 25 southwesterly along said avenue to West 80th Street, thence southeaster-26 ly along said street to Columbus Avenue, thence northeasterly along said 27 avenue to West 82nd Street, thence southeasterly along said street to 28 Central Park West, thence southwesterly along Central Park West to West 29 79th Street Transverse, thence southeasterly along said transverse to 30 5th Avenue, thence southwesterly along said avenue to Terrace Drive, 31 thence southwesterly along said drive to Central Park West, thence 32 southwesterly along Central Park West to West 70th Street, thence 33 northwesterly along said street to Columbus Avenue, thence southwesterly 34 along said avenue to West 65th Street, thence northwesterly along said 35 street to Broadway, thence southeasterly along Broadway to Columbus 36 Avenue, thence southwesterly along said avenue to West 62nd Street, 37 thence southeasterly along said street to Broadway, thence southeasterly 38 along Broadway to Columbus Circle, thence southwesterly along said 39 circle to 8th Avenue, thence southwesterly along said avenue to 40 57th Street, thence southeasterly along said street to 7th Avenue, 41 thence southwesterly along said avenue to West 51st Street, thence 42 northwesterly along said street to the southernmost pedestrian pathway, 43 thence a line extended along said pathway between West 51st Street and 44 West 50th Street to West 50th Street, thence along said line extended to 45 West 50th Street, thence southeasterly along said street to 10th Avenue, 46 thence southwesterly along said avenue to West 43rd Street, thence 47 northwesterly along said street to the New York City Subway Tracks, 48 thence southwesterly along said tracks to West 42nd Street, thence 49 northwesterly along said street to 11th Avenue, thence southwesterly 50 along said avenue to West 41st Street, thence northwesterly along said 51 street to 12th Avenue, thence northeasterly along said avenue to West 52 42nd Street, thence a line extended southeasterly from the New York/New 53 Jersey state line to West 42nd Street, thence northwesterly along said 54 line extended to said state line, thence northeasterly along the New 55



55

56

York/New Jersey state line to a point where a line extended from West 90th Street meets said line the point of beginning. 68. Sixty-eighth district. In the county of New York, that part of the 3 borough of Manhattan bounded by a line described as follows: Beginning 4 at a point where the Amtrak railroad tracks meet the New York/Bronx 5 county line, thence southeasterly along said county line to the New 6 York/Queens county line, thence southwesterly along said county line to 7 a point where East 96th Street Extended meets the New York/Queens county 8 line, thence northwesterly along a line connecting to East 96th Street, 9 thence southerly along said street to York Avenue, thence southwesterly 10 along said avenue to East 92nd Street, thence northwesterly along said street to 1st Avenue, thence northeasterly along said avenue to East 12 94th Street, thence northwesterly along said street to Lexington Avenue, 13 thence northeasterly along said avenue to East 95th Street, thence 14 northwesterly along said street to Park Avenue, thence southwesterly 15 along said avenue to East 93rd Street, thence northwesterly along said 16 street to Madison Avenue, thence southwesterly along said avenue to East 17 92nd Street, thence northwesterly along said street to 5th Avenue, 18 thence northeasterly along said avenue to 97th Street Transverse, thence 19 northwesterly along said street to Central Park West, thence northeast-20 erly along said park to Fredrick Douglass Circle, thence northeasterly 21 along said circle to Central Park North, thence southeasterly along said park to Saint Nicholas Avenue, thence northerly along said avenue to 23 West 113th Street, thence southeasterly along said street to Lenox Avenue, thence northeasterly along said avenue to West 115th Street, 25 thence southeasterly along said street to 5th Avenue, thence northeasterly along said avenue to West 120th Street, thence northwesterly along 27 said street to Lenox Avenue, thence northeasterly along said avenue to West 121st Street, thence southeasterly along said street to Mount 29 Morris Park West, thence northeasterly along said park to West 124th 30 Street, thence southeasterly along said street to 5th Avenue, thence 31 northeasterly along said avenue to East 126th Street, thence southeast-32 erly along said street to Madison Avenue, thence northeasterly along 33 said avenue to East 132nd Street, thence southeasterly along said street 34 to Park Avenue, thence northeasterly along said avenue to Amtrak rail-35 road tracks, thence northeasterly along said railroad tracks over the 36 Harlem River to the New York/Bronx county line the point of beginning. 37 69. Sixty-ninth district. In the county of New York, that part of the 38 borough of Manhattan bounded by a line described as follows: Beginning 39 at a point where the New Jersey/New York state line meets a line extend-40 ing northwesterly from West 122nd Street, thence southeasterly along 41 said line to West 122nd Street, thence southeasterly along said street 42 to Claremont Avenue, thence northeasterly along said avenue to La Salle 43 Street, thence southeasterly along said street to Broadway, thence 44 northwesterly along Broadway to pedestrian pathway adjacent to the 45 intersection of Tiemann Place and Broadway, thence southeasterly along 46 said pathway to West 125th Street (Martin Luther King Jr. Boulevard), 47 thence southeasterly along said street to Morningside Avenue, thence 48 southwesterly along said avenue to West 123rd Street, thence northwes-49 terly along said street to Amsterdam Avenue, thence southwesterly along 50 said avenue to Morningside Drive, thence southeasterly along said drive 51 to West 121st Street; thence northwesterly along said street to Amster-52 dam Avenue, thence southwesterly along said avenue to West 118th Street, 53



thence southeasterly along said street to Morningside Drive, thence

southwesterly along said drive to West 115th Street, thence northwester-

ly along said street to Amsterdam Avenue, thence southwesterly along

said avenue to West 114th Street, thence southeasterly along said street 1 to Morningside Drive, thence southwesterly along said drive to West 110th Street, thence southeasterly along said street to Manhattan Avenue, thence northeasterly along said avenue to West 111th Street, thence southeasterly along said street to 8th Avenue, thence southwes-5 terly along said avenue to Frederick Douglass Circle, thence southeast-6 erly along said circle to Central Park West, thence southwesterly along 7 Central Park West to 97th Street Transverse, thence southeasterly along 8 said transverse to 5th Avenue, thence southwesterly along said avenue to 9 79th Street Transverse, thence northwesterly along said transverse to 10 Central Park West, thence northeasterly along Central Park West to West 11 82nd Street, thence northwesterly along said street to Columbus Avenue, 12 thence southwesterly along said avenue to West 80th Street, thence 13 northwesterly along said street to Amsterdam Avenue, thence northeaster-14 ly along said avenue to West 90th Street, thence southeasterly along 15 said street to a line extended southwesterly from West 91st Street along 16 the northernmost pedestrian path to West 90th Street, thence northeast-17 erly along said line to West 91st Street, thence northwesterly along 18 said street to Amsterdam Avenue, thence northeasterly along said avenue 19 to West 93rd Street, thence northwesterly along said street to West End 20 Avenue, thence southwesterly along said avenue to West 90th Street, 21 thence northwesterly along said street to Riverside Drive, thence south-22 westerly along said drive to a line extended southeasterly from the New 23 York/New Jersey border to West 86th Street, thence northwesterly along said line extended to the New York/ New Jersey border, thence northwes-25 terly along said border to the intersection of a line extended northwes-26 terly from West 122nd Street, the point and place of beginning. 27 70. Seventieth district. In the county of New York, that part of the 28 borough of Manhattan bounded by a line described as follows: Beginning 29 at the point where the New York/Bronx County line and 145th Street 30 Bridge meet, thence southerly along said county line to the Conrail 31 railroad tracks, thence southwesterly along said tracks to a point on a line extended southerly from Park Avenue to Conrail railroad tracks, 33 thence northerly along said line to Park Avenue, thence southwesterly 34 along said avenue to East 132nd Street, thence northwesterly along said 35 street to Madison Avenue, thence southwesterly along said avenue to East 36 126th Street, thence northwesterly along said street to 5th Avenue, 37 thence southwesterly along said avenue to West 124th Street, thence 38 northwesterly along said street to Mount Morris Park West, thence south-39 westerly along said park to West 121st Street, thence northwesterly 40 along said street to Malcolm X Boulevard, thence southwesterly along 41 said boulevard to West 120th Street, thence southeasterly along said 42 street to 5th Avenue, thence southwesterly along said avenue to East 115th Street, thence northwesterly along said street to Lenox Avenue, 44 thence southwesterly along said avenue to West 113th Street, thence 45 northwesterly along said street to Saint Nicholas Avenue, thence south-46 westerly along said avenue to West 112th Street, thence southeasterly 47 along said street to Malcolm X Boulevard, thence southwesterly along 48 said boulevard to West 110th Street, thence northwesterly along said 49 street to Frederick Douglass Circle, thence northwesterly along said 50 circle to 8th Avenue, thence northerly along said avenue to West 111th 51 Street, thence northwesterly along said street to Manhattan Avenue, thence southwesterly along said avenue to West 110th Street, thence 53 northwesterly along said street to Morningside Drive, thence northeasterly along said drive to West 114th Street, thence northeasterly along 55 said street to Amsterdam Avenue, thence northeasterly along said avenue

100



to West 115th Street, thence southeasterly along said street to Morningside Drive, thence northeasterly along said drive to West 118th Street, thence northwesterly along said street to Amsterdam Avenue, thence northeasterly along said avenue to West 121st Street, thence southeasterly along said street to Morningside Drive, thence northerly along said drive to West 122nd Street, thence northwesterly along said street to 6 Amsterdam Avenue, thence northwesterly along said avenue to West 123rd 7 Street, thence southeasterly along said street to Morningside Avenue, 8 thence northeasterly along said avenue to Hancock Place, thence 9 northwesterly along said place to Dr. Martin Luther King Jr. Boulevard, 10 thence northwesterly along said boulevard to a point on a line extended 11 northeasterly from the La Salle street and Broadway intersection, thence 12 southwesterly along said line extended to a point on a line extended 13 southeasterly from the Broadway and Tiemann Place intersection, thence 14 northwesterly along said line extended to the middle set of railroad 15 tracks between the lanes of Broadway, thence southwesterly along said 16 tracks to La Salle Street, thence northwesterly along said street to 17 Claremount Avenue, thence southwesterly along said avenue to West 122nd 18 Street, thence northwesterly along said street to a point on a line 19 extended from West 122nd Street, thence northwesterly along said line to 20 New York/ New Jersey State line, thence northeasterly along said line to 21 a point on a line extended northwesterly from Saint Clair Place, thence 22 southeasterly along said line to Henry Hudson Parkway, thence northeast-23 erly along said parkway to West 138th Street, thence southeasterly along 24 said street to Riverside Drive, thence northeasterly along said drive to 25 West 140th Street, thence southeasterly along said street to Broadway, 26 thence northeasterly along said way to West 142nd Street, thence south-27 easterly along said street to Hamilton Place, thence southwesterly along 28 said place to West 141st Street, thence southeasterly along said street 29 30 to Convent Avenue, thence northeasterly along said avenue to West 145th Street, thence southeasterly along said street to Frederick Douglass 31 Boulevard, thence southwesterly along said boulevard to West 144th 32 Street, thence southeasterly along said street to 7th Avenue, thence 33 34 southwesterly along said avenue to West 142nd Street, thence southeasterly along said street to Malcolm X Boulevard, thence northeasterly 35 along said boulevard to 145th Street, thence southeasterly along said 36 street to West 145th Street Bridge, thence easterly along said bridge to 37 where the borders of New York/Bronx County and the 145th Street Bridge 39 meet, the point of beginning. 40

71. Seventy-first district. In the county of New York, that part of the borough Manhattan bounded by a line described as follows: Beginning at a point where a line extended northwesterly from Dyckman Street meets the New York/New Jersey state line, thence southeasterly along said line extended to the intersection of Dyckman Street and Henry Hudson Parkway south, thence southwesterly along said parkway to the ramp to Henry Hudson Parkway north, thence northeasterly along said ramp to Henry Hudson Parkway north, thence southerly along said parkway to the Exit 17 off ramp to Riverside Drive, thence northeasterly along said ramp to Riverside Drive, thence southeasterly along said drive to Payson Avenue, thence northeasterly along said avenue to Dyckman Street, thence southeasterly along said street to Broadway, thence southwesterly along Broadway to Bennett Avenue, thence northwesterly along said avenue to a line extended southeasterly from Margaret Corbin Drive, thence northwesterly along said line extended to Margaret Corbin Drive, thence southwesterly along said drive to Fort Washington Avenue, thence southwesterly along said avenue to West 190th Street, thence southeasterly along

41

42

43

44

45 46

47 48

49 50

51

52

53

54

55



said street to Overlook Terrace, thence southwesterly along said terrace

to West 187th Street, thence southeasterly along said street to Broadway, thence southwesterly along Broadway to West 172nd Street, thence 3 southeasterly along said street to Saint Nicholas Avenue, thence southwesterly along said avenue to West 168th Street, thence northwesterly 5 along said street to Fort Washington Avenue, thence southwesterly along said avenue to West 165th Street, thence southeasterly along said street 7 to Amsterdam Avenue, thence southwesterly along said avenue to Saint 8 Nicholas Avenue, thence southeasterly along said avenue to West 160th 9 Street, thence southeasterly along said street to Edgecombe Avenue, 10 thence southeasterly along said avenue to West 155th Street, thence 11 southeasterly along said street to Harlem River Drive, thence northeast-12 erly along said drive to the exit ramp to Frederick Douglass Boulevard, 13 thence southeasterly along said ramp to Frederick Douglass Boulevard, thence southeasterly along said boulevard to Harlem River Drive, thence 15 southeasterly along said drive to West 155th Street, thence southeaster-16 ly along said street to the Macombs Dam Bridge, thence easterly along 17 said bridge to the New York/Queens county border, thence southerly along 18 said border to the 145th Street bridge, thence northwesterly along said 19 bridge to West 145th Street, thence northwesterly along said street to 20 Malcolm X Boulevard, thence southeasterly along said boulevard to West 21 142nd Street, thence northwesterly along said street to 7th Avenue, 22 thence northeasterly along said avenue to West 144th Street, thence northwesterly along said street to Frederick Douglass Boulevard, thence 24 northeasterly along said boulevard to West 145th Street, thence northwesterly along said street to Convent Avenue, thence southwesterly 26 along said avenue to West 141st Street, thence northwesterly along said 27 street to Hamilton Place, thence northeasterly along said place to West 28 142th Street, thence northwesterly along said street to Broadway, thence southwesterly along Broadway to West 140st Street, thence northwesterly 30 along said street to Riverside Drive, thence northeasterly along said 31 drive to West 142nd Street, thence northwesterly along said street to a 32 line extended easterly from Henry Hudson Parkway to West 142nd Street, 33 thence westerly along said line extended to Henry Hudson Parkway, thence 34 southwesterly along said parkway to Saint Clair Place, thence a line 35 extended southeasterly from the New York/New Jersey state line to Saint 36 Clair Place, thence northwesterly along said line extended to the New 37 York/New Jersey state line, thence northeasterly along said line to 38 where a line extended northwesterly from Dyckman Street meets the New 39 York/New Jersey state line, the point of the beginning. 40 72. Seventy-second district. In the county of New York; that part of 41 the borough of Manhattan bounded by a line described as follows: Beginning at a point where the New Jersey/New York State line meets the New 43 York/Bronx County line, thence southeasterly along said line to Macombs Place, thence southwesterly along said place to West 155th Street, 45 thence northwesterly along said street to Harlem River Drive, thence 46 northwesterly along said drive to Frederick Douglass Boulevard, thence 47 northerly along said boulevard to Harlem River Drive, thence southwes-48 terly along said drive to West 155th Street, thence northwesterly along 49 said street to Edgecombe Avenue, thence northeasterly along said avenue 50 to West 160th Street, thence northwesterly along said street to Saint 51 Nicholas Avenue, thence northwesterly along said avenue to Amsterdam 52 Avenue, thence northeasterly along said avenue to West 165th Street, 53 thence northwesterly along said street to Fort Washington Avenue, thence northeasterly along said avenue to West 168th Street, thence southeast-55 erly along said street to Broadway, thence northeasterly along said way



21

22

23

24

25

26

27

28

29

30

31

to Saint Nicholas Avenue, thence northeasterly along said avenue to West 1 172nd Street, thence northwesterly along said street to Broadway, thence northeasterly along said way to West 187th Street, thence northwesterly 3 along said street to Overlook Terrace, thence northeasterly along said terrace to West 190th Street, thence northwesterly along said street to Fort Washington Avenue, thence northeasterly along said avenue to Cabri-6 ni Boulevard, thence northeasterly along said boulevard to a line 7 extended southeasterly to Bennett Avenue, thence southeasterly along 8 said avenue to Broadway, thence northeasterly along said way to Dyckman 9 Street, thence northwesterly along said street to Payson Avenue, thence 10 southwesterly along said avenue to Riverside Drive, thence northwesterly 11 along said drive to Henry Hudson Parkway, thence northeasterly along 12 said parkway to Riverside Drive, thence southwesterly along said drive 13 to Henry Hudson Parkway, thence northeasterly along said parkway to 14 Dyckman Street, thence northwesterly along said street to a line 15 extended northwesterly to the New Jersey/New York State line, thence 16 northeasterly along said line to where the New Jersey/New York State 17 line meets the New York/Bronx County line, the point and place of begin-18 19

73. Seventy-third district. In the county of New York, that part of the borough of Manhattan bounded by a line described as follows: beginning at a point where East 92nd Street and 5th Avenue meet, thence southeasterly along said street to Madison Avenue, thence northeasterly along said avenue to East 93rd Street, thence southeasterly along said street to Park Avenue, thence northeasterly along said avenue to East 95th Street, thence southeasterly along said street to Lexington Avenue, thence southwesterly to East 94th Street, thence southeasterly along said street to 1st Avenue, thence southwesterly along said avenue to East 92nd Street, thence northwesterly along said street to 2nd Avenue, thence southwesterly along said avenue to East 88th Street, thence northwesterly along said street to 3rd Avenue, thence southwesterly along said avenue to East 80th Street, thence southeasterly along said 32 street to 2nd Avenue, thence southwesterly along said avenue to East 33 78th Street, thence northwesterly along said street to 3rd Avenue, 34 thence southwesterly along said avenue to East 67th Street, thence 35 southeasterly along said street to 2nd Avenue, thence southwesterly 36 along said avenue to East 66th Street, thence northwesterly along said 37 street to 3rd Avenue, thence southwesterly along said avenue to East 38 61st Street, thence southeasterly along said street to FDR Drive, thence 39 southwesterly along said drive to the 1st Avenue on-ramp, thence 40 northwesterly along said on-ramp to 1st Avenue, thence southwesterly 41 along said avenue to East 46th Street, thence northwesterly along said 42 street to 2nd Avenue, thence southwesterly along said avenue to East 43 44th Street, thence northwesterly along said street to 3rd Avenue, 44 thence southwesterly along said avenue to East 43rd Street, thence 45 southeasterly along said street to 2nd Avenue, thence southwesterly 46 along said avenue to East 32nd Street, thence northwesterly along said 47 street to 3rd Avenue, thence northeasterly along said avenue to East 48 34th Street, thence northwesterly along said street to Park Avenue, 49 thence northeasterly along said avenue to East 36th Street, thence 50 northwesterly along said street to Madison Avenue, thence southwesterly 51 along said avenue to East 35th Street, thence northwesterly along said 52 street to 5th Avenue, thence northeasterly along said avenue to East 53 47th Street, thence southeasterly along said street to Madison Avenue, 54 thence northeasterly along said avenue to East 48th Street, thence 55 northwesterly along said street to 5th Avenue, thence northeasterly along said avenue to East 55th Street, thence southeasterly along said

street to Madison Avenue, thence northeasterly along said avenue to East

56th Street, thence northeasterly along said avenue to East 92nd Street,

the point of beginning.

74. Seventy-fourth district. In the county of New York, that part of
the borough Manhattan bounded by a line described as follows: Beginning
at a point where East 44th Street meets Third Avenue, thence southeasterly along said street to Second Avenue, thence northeasterly along said
avenue to East 46th Street, thence southeasterly along said street to

First Avenue, thence northeasterly along said avenue to East 48th

7 8 9 10 Street, thence southeasterly along said street to the point where it 11 intersects the FDR Drive ramp, thence northeasterly along said drive to 12 the East 51st Street Pedestrian crossing, thence southeasterly along said crossing to the shore of the East River, thence southwesterly along 14 said shore to a line extended northwesterly from the point where the New 15 York/Queens counties border intersects Interstate 495 to East 40th 16 Street, thence southeasterly along said line to the New York/Queens 17 counties border, thence southerly along said border to the point where 18 the New York, Queens, and Kings counties borders intersect, thence 19 southerly along the New York/Kings counties border to a line extended 20 southeasterly from the East River Promenade to the shoreline of the East 21 River, thence northwesterly along said line to the shore of the East 22 River, thence northeasterly along said shoreline to the Williamsburg 23 Bridge, thence northwesterly along said bridge to Columbia Street, thence northeasterly along said street to a line extended southeasterly 25 from Stanton Street to Columbia Street, thence northwesterly along said 26 line extended to Stanton Street, thence northwesterly along said street 27 to a line extended northeasterly from Willet Street along the property 28 line of the Grand Street Settlement to Stanton Street, thence southwes-29 terly along said line extended to Willet Street, thence southwesterly along said street to Delancey Street North, thence northwesterly along 31 said street to Pitt Street, thence northeasterly along said street to Rivington Street, thence northwesterly along said street to Ridge 33 Street, thence northeasterly along said street to Stanton Street, thence northwesterly along said street to Norfolk Street, thence northeasterly along said street to East Houston Street, thence northeasterly along said street to Avenue B, thence northeasterly along said avenue to East 37 5th Street, thence northwesterly along said street to Avenue A, thence 38 southwesterly along said avenue to East 2nd Street, thence northwesterly along said street to First Avenue, thence northeasterly along said avenue to East 13th Street, thence northwesterly along said street to Second Avenue, thence northeasterly along said avenue to East 14th 42 Street, thence northwesterly along said street to Union Square West, thence northeasterly along Union Square West to Broadway, thence northwesterly along Broadway to East 18th Street, thence southeasterly 45 along said street to Park Avenue South, thence northeasterly along said 46 avenue to East 20th Street, thence northwesterly along said street to 47 Broadway, thence northeasterly along Broadway to East 21st Street, 48 thence southeasterly along said street to Park Avenue South, thence 49 northeasterly along said avenue to East 24th Street, thence southeasterly along said street to Lexington Avenue, thence southwesterly along 51 said avenue to East 23rd Street, thence southeasterly along said street to Third Avenue, thence northeasterly along said avenue to East 30th 53 Street, thence southeasterly along said street to Second Avenue, thence 54 northeasterly along said avenue to East 43rd Street, thence northwester-



A. 9525

55

56

ly along said street to Third Avenue, thence northeasterly along said avenue to East 44th Street, the point of beginning. 2 75. Seventy-fifth district. In the county of New York, that portion 3 of the borough of Manhattan bounded by a line described as follows: 4 Beginning at a point where Columbus Avenue intersects West 70th Street, 5 thence southeasterly along said street to Central Park West, thence northeasterly along said park to West 72nd Street, thence southeasterly 7 along said street to Terrace Drive, thence southeasterly along said 8 drive to 5th Avenue, thence southwesterly along said avenue to East 56th 9 Street, thence southeasterly along said street to Madison Avenue, thence 10 southwesterly along said avenue to East 55th Street, thence northwester-11 ly along said street to 5th Avenue, thence southwesterly along said 12 avenue to East 48th Street, thence southeasterly along said street to 13 Madison Avenue, thence southwesterly along said avenue to East 47th 14 Street, thence northwesterly along said street to 5th Avenue, thence 15 southwesterly along said avenue to East 35th Street, thence southeaster-16 ly along said street to Madison Avenue, thence northeasterly along said 17 avenue to East 36th Street, thence southeasterly along said street to 18 Park Avenue, thence southwesterly along said avenue to East 34th Street, 19 thence southeasterly along said street to 3rd Avenue, thence southwes-20 terly along said avenue to East 32nd Street, thence southeasterly along 21 said street to 2nd Avenue, thence southwesterly along said avenue to 22 East 30th Street, thence northwesterly along said street to 3rd Avenue, 23 thence southwesterly along said avenue to East 23rd Street, thence 24 northwesterly along said street to Lexington Avenue, thence northeaster-25 ly along said avenue to East 24th Street, thence northwesterly along 26 said street to Park Avenue, thence southwesterly along said avenue to 27 East 21st Street, thence northwesterly along said street to Broadway, 28 thence southwesterly along Broadway to East 20th Street, thence south-29 easterly along said street to Park Avenue South, thence southwesterly 30 along said avenue to the intersection of Broadway and East 14th Street, 31 thence northwesterly along said street to Union Square West, thence 32 northeasterly along said square to East 16th Street, thence northwester-33 ly along said street to 5th Avenue, thence southwesterly along said 34 avenue to 14th Street, thence northwesterly along said street to 8th 35 Avenue, thence northeasterly along said avenue to West 16th Street, 36 thence northwesterly along said street to 10th Avenue, thence northeast-37 erly along said avenue to West 17th Street, thence northwesterly along 38 said street to 11th Avenue, thence southeasterly along said avenue to a 39 line extended southeasterly from the New York/New Jersey border, thence 40 northwesterly along said line extended to said border, thence northeast-41 erly along said border to a line extended northwesterly from West 42nd 42 Street, thence southeasterly along said line to 12th Avenue, thence 43 southwesterly along said avenue to West 41st Street, thence southeaster-44 ly along said street to llth Avenue, thence northeasterly along said 45 avenue to West 42nd Street, thence southeasterly along said street to 46 train tracks, thence northeasterly along said tracks to West 43rd 47 Street, thence southeasterly along said street to 10th Avenue, thence 48 northeasterly along said avenue to 50th Street, thence northwesterly 49 along said street to train tracks, thence northeasterly along said 50 tracks to West 51st Street, thence southeasterly along said street to 51 7th Avenue, thence northeasterly along said avenue to West 57th Street, 52 thence northwesterly along said street to 8th Avenue, thence northeast-53 54 erly along said avenue to Columbus Circle, thence northwesterly around



said circle to Broadway, thence northwesterly along Broadway to West

62nd Street, thence northwesterly along said street to Columbus Avenue,

thence northwesterly along said avenue to West 65th Street, thence 1 southeasterly along said street to Columbus Avenue, thence northeasterly along said avenue to West 70th Street, the point and place of beginning. 76. Seventy-sixth district. In the county of New York, that part of the borough of Manhattan bounded by a line described as follows: begin-5 ning at the point where 2nd Avenue meets East 92nd Street, thence south-6 easterly along said street to York Avenue, thence northeasterly along 7 said avenue to the FDR Drive ramp, thence northerly along said ramp to 8 FDR Drive, thence northeasterly along said drive to East 96th Street, 9 thence along a line extended northwesterly from the Queens/NY county 10 line to 96th Street, thence southeasterly along said line to the 11 Queens/NY county line, thence southerly along said line to a line 12 extended southeasterly from East 40th Street to the Queens/New York 13 county line, thence northwesterly along said line extended to the shore-14 line of the East River, thence northeasterly along said shoreline to the 15 East 51st Street Pedestrian Crossing, thence northwesterly along said 16 crossing to FDR Drive, thence northeasterly along said drive to East 17 61st Street, thence northwesterly along said street to 3rd Avenue, 18 thence northeasterly along said avenue to East 66th Street, thence 19 southeasterly along said street to 2nd Avenue, thence northeasterly 20 along said avenue to East 67th Street, thence northwesterly along said 21 street to 3rd Avenue, thence northeasterly along said avenue to East 22 78th Street, thence southeasterly along said street to 2nd Avenue, 23 thence northeasterly along said avenue to East 80th Street, thence 24 northwesterly along said street to 3rd Avenue, thence northeasterly 25 along said avenue to East 88th Street, thence southeasterly along said 26 street to 2nd Avenue, thence northeasterly along said avenue to East 27 92nd Street, the point of beginning.

28 77. Seventy-seventh district. In the county of the Bronx, that part of 29 the borough of the Bronx bounded by a line described as follows: Begin-30 ning at a point where a line extended northwesterly from the inter-31 section of West 179th Street and Osbourne Place meets the New York/Bronx 32 County line, thence southeasterly along said line to the shoreline, 33 thence northeasterly along the Amtrak railroad tracks to the Major 34 Deegan Expressway, thence northerly along said expressway to a line 35 36 extended westerly from Sedgewick Avenue along the southern border of the 37 University Woods Parky thence easterly along said line extended to Sedgewick Avenue, thence southerly along said avenue to West Tremont 38 Avenue, thence southeasterly along said avenue to Montgomery Avenue, 39 thence southwesterly along said avenue to West 176th Street, thence 40 easterly along said street to Dr. Martin Luther King Jr. Boulevard, 41 thence northeasterly along said boulevard to Morton Place, thence south-42 easterly along said place to Harrison Avenue, thence southerly along 43 said avenue to West Tremont Avenue, thence northeasterly along said 44 avenue to East Tremont Avenue, thence southeasterly along said avenue to 45 Walton Avenue, thence southerly along said avenue to East 174th Street, 46 47 thence northeasterly along said street to Selwyn Avenue, thence souther-48 ly along said avenue to East 173rd Street, thence easterly along said street to Morris Avenue, thence southerly along said avenue to Mount 49 50 Eden Parkway, thence southeasterly along said parkway to Eastburn 51 Avenue, thence northerly along said avenue to Mount Eden Parkway, thence 52 easterly along said parkway to Weeks Avenue, thence southerly along said avenue to Mount Eden Parkway, thence easterly along said parkway to 53 pedestrian pathway, thence easterly along said pathway to Clay Avenue, 54 thence southerly along said avenue to Belmont Street, thence southeast-55 erly along said street to Webster Avenue, thence southwesterly along 56

said avenue to Claremont Parkway, thence southeasterly along said parkway to Brook Avenue, thence southwesterly along said avenue to East 171st Street, thence northwesterly along said street to Webster Avenue, 3 thence southwesterly along said avenue to East 168th Street, thence southeasterly along said street to Brook Avenue, thence southwesterly 5 along said avenue to East 167th Street, thence northwesterly along said street to Webster Avenue, thence southwesterly along said avenue to Park 7 Avenue, thence southwesterly along said avenue to East 163rd Street, thence northwesterly along said street to Morris Avenue, thence 9 northeasterly along said avenue to East 166th Street, thence northwes-10 terly along said street to Grant Avenue, thence southwesterly along said 11 avenue to East 164th Street, thence northwesterly along said street to 12 Sherman Avenue, thence northeasterly along said avenue to East 165th 13 Street, thence northwesterly along said street to Sheridan Avenue, 14 thence southwesterly along said avenue to Concourse Village West, thence 15 southwesterly along said village to East 158th Street, thence northwes-16 terly along said street to Grand Concourse, thence northeasterly along 17 said concourse to East 161st Street, thence northwesterly along said 18 street to Walton Avenue, thence northeasterly along said avenue to East 19 167th Street, thence southeasterly along said street to Grand Concourse, 20 thence northeasterly along said concourse to East 169th Street, thence 21 southeasterly along said street to Sheridan Avenue, thence northeasterly 22 along said avenue to Marcy Place, thence northwesterly along said place 23 to Grand Concourse, thence northwesterly along said concourse to Elliot 24 Place, thence northwesterly along said place to Walton Avenue, thence 25 northeasterly along said avenue to East 170th Street, thence northwes-26 terly along said street to West 170th Street, thence southwesterly along 27 said street to Edward L. Grant Highway, thence southeasterly along said 28 highway to West 169th Street, thence northwesterly along said street to 29 Shakespeare Avenue, thence southeasterly along said avenue to Anderson 30 Avenue, thence southwesterly along said avenue to West 166th Street, 31 thence southeasterly along said street to Jerome Avenue, thence south-32 westerly along said avenue to Anderson Avenue, thence northeasterly 33 along said. avenue to West 165th Street, thence northwesterly along said 34 street to Woodycrest Avenue, thence northeasterly along said avenue to 35 West 166th Street, thence northwesterly along said street to Summit 36 Avenue, thence southwesterly along said avenue to pedestrian walkway, 37 thence westerly along said walkway to Sedgwick Avenue, thence southerly 38 along said avenue to the entrance ramp of Macombs Dam Bridge, thence 39 southeasterly along said ramp to Macombs Dam Bridge, thence easterly 40 along said bridge to a line extended from the western border of Macombs 41 Dam Park, thence southerly along said line extended to the western 42 border of said park, thence along western boarder of said park to the 43 intersection with East 157th Street, thence westerly along said street 44 to a point on a line extended easterly from the Metro North Railroad 45 tracks, thence westerly along said line extended to said tracks, thence 46 southeasterly along said tracks to Walton Avenue, thence southwesterly 47 along said avenue to East 150th Street, thence northwesterly along said 48 street to the Major Deegan Expressway, thence southerly along said 49 expressway to the 145th Street Bridge, thence westerly along said bridge 50 to the Manhattan County/Bronx County Border, thence northeasterly along 51 said border to a line extended northwesterly from the intersection of 52 West 179th Street and Osbourne Place, the point of beginning. 53 78. Seventy-eighth district. In the county of Bronx, the part of the 54

78. Seventy-eighth district. In the county of Bronx, the part of the borough of Bronx bounded by a line described as follows: Beginning at a point where Paul Avenue intersects with West 205th Street, thence south-



S. 6696

A. 9525

easterly along said street to Jerome Avenue, thence northeasterly along said avenue to Van Cortlandt Avenue East, thence northeasterly along said avenue to the Grand Concourse, thence northeasterly along said concourse to East Mosholu Parkway South, thence southeasterly along said parkway to Van Cortlandt Avenue East, thence southeasterly along said 5 avenue to East Mosholu Parkway South, thence southeasterly along said parkway to Bainbridge Avenue, thence southwesterly along said avenue to 7 East 201st Street, thence southeasterly along said street to Marion 8 Avenue, then northeasterly along said avenue to East Mosholu Parkway 9 South, thence southeasterly on said parkway to Webster Avenue, thence 10 northeasterly along said avenue to Mosholu Parkway, thence southeasterly 11 to the point where the parkway intersects with Dr. Theodore Kazimiroff 12 Boulevard on the ramp, thence southeasterly along said ramp to Dr. Theo-13 dore Kazimiroff Boulevard, thence southwesterly along said boulevard to the entrance of the New York Botanical Garden, thence southeasterly 15 through said entrance to Bronx Park Road, thence northeasterly along said road to a point where it intersects with the Bronx River, thence 17 northeasterly along said river to Dr. Theodore Kazimiroff Boulevard, thence southeasterly along said boulevard to Bronx Park East, thence 19 southerly along said park to Waring Avenue, thence easterly along said 20 avenue to Boston Road, thence southwesterly along said road to Bronx 21 Park East, thence southerly along said park to Boston Road, thence southwesterly along said road to Bronx Park South, thence northwesterly 23 along said park to Crotona Parkway, thence northeasterly along said 24 parkway to Nereid Avenue, thence northwesterly along said avenue to Dr. 25 Theodore Kazimiroff Boulevard, thence northeasterly along said boulevard 26 to East 183rd Street, thence northwesterly along said street to Prospect 27 Avenue, thence southerly along said avenue to East 182nd Street, thence 28 northwesterly along said street to Clinton Avenue, thence southwesterly 29 along said avenue to East 180th Street, thence northwesterly along said 30 street to Hughes Avenue, thence northeasterly along said avenue to East 31 182nd Street, thence northwesterly along said street to Adams Place, 32 thence northeasterly along said place to East 183rd Street, thence 33 northwesterly along said street to Arthur Avenue, thence southwesterly 34 along said avenue to Quarry Road, thence southwesterly along said road to East 181st Street, thence northwesterly along said street to Bathgate 36 Avenue, thence northeasterly along said avenue to East 182nd Street, 37 thence northwesterly along said street to Washington Avenue, thence 38 northeasterly along said avenue to East 183rd Street, thence northwes-39 terly along said street to Park Avenue Southbound, thence northeasterly 40 along said avenue to East 187th Street, thence northwesterly along said 41 street to Marion Avenue, thence northeasterly along said avenue to East 42 188th Street, thence northwesterly along said street to Elm Place, 43 thence southwesterly along said place to East 187th Street, thence 44 northwesterly along said street to Tiebout Avenue, thence northeasterly 45 along said avenue to East 188th Street, thence northwesterly along said 46 street to the Grand Concourse, thence northeasterly from said concourse 47 to East Fordham Road, thence southwesterly along said road to Creston 48 Avenue, thence northwesterly along said avenue to East 190th Street, 49 thence northwesterly along said street to Jerome Avenue, thence south-50 westerly along said avenue to West Fordham Road, thence southwesterly 51 along said road to Davidson Avenue, thence southwesterly along said 52 avenue to West 184th Street, thence northwesterly along said street to 53 Grand Avenue, thence northeasterly along said avenue to West Fordham 54 Road, thence southwesterly along said road to Sedgwick Avenue, thence northerly along said avenue to Bailey Avenue, thence northerly from said



avenue to Heath Avenue, thence northeasterly along said avenue to Kings-1 2 bridge Terrace, thence northeasterly along said terrace to West Kingsbridge Road, thence northwesterly along said road to Bailey Avenue, 3 thence northeasterly along said avenue to West 229th Street, thence 5 southeasterly along said street to a line extended northwesterly from Sedgwick Avenue, thence southeasterly along said line to Sedgwick Avenue, thence northeasterly along said avenue to Reservoir Avenue, 7 thence southerly along said avenue to Webb Avenue, thence southwesterly along said avenue to West 190th Street, thence southeasterly along said 9 10 street to University Avenue, thence northeasterly along said avenue to West Kingsbridge Road, thence southeasterly along said road to Reservoir 11 Avenue, thence northeasterly along said avenue to West 195th Street, 12 13 thence southeasterly along said street to Jerome Avenue, thence 14 northeasterly along said avenue to Paul Avenue, thence northeasterly 15 along said avenue to its intersection with West 205th Street, the point 16 of beginning.

17 79. Seventy-ninth district. In the county of the Bronx, that part of the borough of Bronx bounded by a line described as follows: Beginning 18 19 at a point where East 183rd Street meets Southern Boulevard/Dr. Theodore 20 Kazimiroff Boulevard, thence southerly along Southern Boulevard to East 21 179th Street, thence easterly along said street to the Crotona Parkway, thence southerly along said parkway to the Cross Bronx Expressway, 22 23 thence southeasterly along said expressway to a line on a point extended 24 southeasterly from said expressway to the intersection of East 176th Street and Bryant Avenue, thence along said line extended to Bryant 25 26 Avenue, thence southwesterly along said avenue to East 174th Street, 27 thence southeasterly along said street to Boone Avenue, thence southwesterly along said avenue to East 172nd Street, thence northwesterly along 28 29 said street to Vyse Street, thence southwesterly along said street to 30 Freeman Street, thence westerly along said street to Intervale Avenue, 31 thence southwesterly along said avenue to Kelly Street, thence south-32 easterly along said street to East 167th Street, thence westerly along 33 said street to Intervale Avenue, thence southerly along said avenue to 34 East 165th Street, thence easterly along said street to the intersection of Kelly Street and a line extended southerly from Hall Place to Intervale Avenue, thence southerly along said avenue to Westchester Avenue, thence southwesterly along said avenue to Hewitt Place, thence southerly along said place to Longwood Avenue, thence northwesterly along said avenue to Prospect Avenue, thence southwesterly along said avenue to 40 Thurman Munson Way, thence northwesterly along said way to Westchester Avenue, thence southwesterly along said avenue to Saint Anns Avenue, thence northeasterly along said avenue to Rae Street, thence westerly along said street to a point on a line extended southeasterly from East 153rd Street, thence northwesterly along said line extended to East 153rd Street, thence northwesterly along said street to 3rd Avenue, thence northeasterly along said avenue to East 154th Street, thence northwesterly along said street to Elton Avenue, thence northeasterly along said avenue to Thurman Munson Way, thence northwesterly along said parkway to Courtlandt Avenue, thence southwesterly along said avenue to East 154th Street, thence northwesterly along a line extended from East 154th Street to a point from a line extended northeasterly from East 153rd Street, thence southwesterly along said line to East 153rd Street, thence northwesterly along said street to Morris Avenue, thence northeasterly along said avenue to Concourse Village East, thence southwesterly along said concourse to East 153rd Street, thence southeasterly to a point on a line extended from the intersection of East 153rd Street

35

36

37

38

39

41 42

43

44 45

46

47

48

49

50

51

52

53

54

55

56



and Concourse Village West, thence northwesterly along said line to the intersection of East 153rd Street and Concourse Village West, thence northwesterly along said line to Concourse Village West, thence 3 northeasterly along said avenue to Sheridan Avenue, thence northeasterly along said avenue to East 165th Street, thence southeasterly along said street to Sherman Avenue, thence southwesterly along said avenue to East 164th Street, thence southeasterly along said street to Grant Avenue, 7 thence northeasterly along said street to East 166th Street, thence southeasterly along said street to Morris Avenue, thence southwesterly 9 along said avenue to East 163rd Street, thence southeasterly along said 10 street to Park Avenue, thence northeasterly along said avenue to Webster 11 Avenue, thence northeasterly along said avenue to East 167th Street, 12 thence southeasterly along said street to Brook Avenue, thence 13 northeasterly along said avenue to East 168th Street, thence northwes-14 terly along said street to Webster Avenue, thence northeasterly along 15 said avenue to East 171st Street, thence southeasterly along said street 16 to Brook Avenue, thence northeasterly along said avenue to the Claremont 17 Parkway, thence northwesterly along said parkway to Webster Avenue, 18 thence northeasterly along said avenue to East 174th Street, thence 19 southeasterly along said street to the south bound side of Park Avenue, 20 thence southwesterly along said avenue to East 173rd Street, thence 21 southeasterly along said street to the north bound side of Park Avenue, 22 thence southeasterly along said avenue to East 172nd Street, thence southeasterly along said street to Washington Avenue, thence northeast-24 erly along said avenue to the Cross Bronx Expressway Service Road, 25 thence easterly along said service road to Crotona Park North, thence 26 southeasterly along Crotona Park North to Arthur Avenue, thence 27 northeasterly along said avenue to East Tremont Avenue, thence northwes-28 terly on East Tremont Avenue to Arthur Avenue, thence northeasterly 29 along said avenue to East 179th Street, thence southeasterly along said 30 street to Hughes Avenue, thence northeasterly along said avenue to East 31 180th Street, thence southeasterly along said street to Clinton Avenue, 32 thence northeasterly along said avenue to East 182nd Street, thence 33 southeasterly along said street to Prospect Avenue, thence northeasterly 34 along said avenue to 183rd Street, thence southeasterly along said 35 street to Southern Boulevard/Dr. Theodore Kazimiroff Boulevard, the 36 37 point of beginning. 80. Eightieth district. In the county of Bronx, that part of the 38 borough of Bronx bounded by a line as follows: Beginning at a point 39 where Mosholu Parkway meets West Gun Hill Road, thence southeasterly 40 along said road to Dekalb Avenue, thence southwesterly along said avenue 41 to Kossuth Avenue, thence southwesterly along said avenue to East 210th 42 Street, thence southeasterly along said street to Steuben Avenue, thence 43 southwesterly along said avenue to East 208th Street, thence southeast-44 erly along said street to Rochambeau Avenue, then southwesterly along 45 said avenue to Van Cortlandt Avenue East, thence northeasterly along 46 said avenue to Bainbridge Avenue, thence southeasterly along said avenue 47 to East 207th Street, thence southeasterly along said street to Hull 48 Avenue, thence northeasterly along said avenue to East 209th Street, 49 thence northwesterly along said street to Perry Avenue, thence 50 northeasterly along said avenue to East Gun Hill Road, thence southeast-51 erly along said road to Decatur Avenue, thence northeasterly along said 52 avenue to East 211th Street, thence northeasterly along said street to a line extended southwesterly from Amtrak Railroad, thence northeasterly along said line extended to said railroad, thence southerly along said 55 railroad to East Gun Hill Road, thence southeasterly along said road to



Willett Avenue, thence southeasterly along said avenue, which becomes 1 White Plains Road to Magenta Street, thence northwesterly along said street to Olinville Avenue, thence southerly along said avenue to Rosewood Street, thence southeasterly along said street which becomes North Oak Drive, thence southeasterly along said drive to South Oak Drive, thence easterly along said drive to Barnes Avenue, thence southwesterly 6 along said avenue to Adee Avenue, thence easterly along said avenue to Paulding Avenue, thence southerly along said avenue to Boston Road, 8 thence northeasterly along said road to Adee Avenue, thence easterly 9 along said avenue to Lurting Avenue, thence southerly along said avenue 10 to Arnow Avenue, thence easterly along said avenue to Wilson Avenue, 11 thence northerly along said avenue to Adee Avenue, thence easterly along 12 said avenue to Sexton Place, thence northeasterly along said place to 13 East Gun Hill Road, thence southeasterly along said road to Dewitt Place, thence southwesterly along said place to Seymour Avenue, thence 15 southerly along said avenue to Arnow Avenue, thence northeasterly along said avenue to Eastchester Road, thence southwesterly along said road to 17 Schorr Place, thence southeasterly along said place to Woodhull Avenue, 18 thence northerly along said avenue to Arnow Avenue, thence northeasterly 19 along said avenue to East Gun Hill Road, thence southwesterly along said 20 road to Stillwell Avenue, which becomes Eastchester Road to Morris Park 21 Avenue, thence southwesterly along said avenue to Tenbroeck Avenue, thence northwesterly along said avenue to Rhinelander Avenue, thence 23 southwesterly along said avenue to Yates Avenue, thence southeasterly along said avenue to Morris Park Avenue, thence southwesterly along said 25 avenue to Radcliff Avenue, thence southeasterly along said avenue to Van 26 Nest Avenue, thence southwesterly along said avenue to Bogart Avenue, 27 thence southeasterly along said avenue to Pierce Avenue, thence southwesterly along said avenue to Bronxdale Avenue, thence southeasterly along said avenue to Amtrak Rail Road, thence southwesterly along said 30 railroad to Unionport Road, thence northwesterly along said road to Van 31 Nest Avenue, thence northeasterly on said avenue to Victor Street, 32 thence northwesterly along said street to Rhinelander Avenue, thence 33 southwesterly along said avenue to Amethyst Street, thence northeasterly 34 along said street to Sagamore Street, thence northwesterly along said 35 street to Birchall Avenue, thence northeasterly along said avenue to 36 Bronx Park East, thence northerly along Bronx Park East which becomes 37 Boston Road to Waring Avenue, thence westerly along said avenue to Bronx 38 Park East, thence northwesterly along Bronx Park East to Dr. Theodore Kazimiroff Boulevard, thence northwesterly along said boulevard to the 40 Bronx River, thence southerly along said river to Bronx Park Road, 41 thence southwesterly along said road to the entrance to the New York 42 Botanical Gardens that lies therein between Bronx Park Road and Dr. Theodore Kazimiroff Boulevard, thence northerly along said entrance to 44 Dr. Theodore Kazimiroff Boulevard, thence northeasterly along said 45 boulevard to Mosholu Parkway, thence northwesterly along said parkway to Webster Avenue, thence southwesterly along said avenue to East Mosholu 47 Parkway South, thence northwesterly along said parkway to Marion Avenue, thence southwesterly along said avenue to East 201st Street, thence 49 northeasterly along said street to Bainbridge Avenue, thence northeasterly along said avenue to East Mosholu Parkway South, thence northwes-51 terly along said parkway to Van Corltandt Avenue East, thence northwes-52 terly along said avenue to East Mosholu Parkway South, thence 53 northwesterly along said parkway to Grand Concourse, thence southwester-54 ly along said concourse to Van Cortlandt Avenue East, thence southwes-55 terly along said avenue to Jerome Avenue, thence southwesterly along



3

5

said avenue to West 205th Street, thence northwesterly along said street to Paul Avenue, thence northeasterly along said avenue to West Mosholu Parkway South, thence northwesterly along said parkway to Goulden Avenue, thence southeasterly along said avenue to Mosholu Parkway, thence northwesterly along said parkway to West Gun Hill Road, being the point and place of the beginning.

81. Eighty-first district. In the county of Bronx, the part of the 7 borough of Bronx bounded by a line described as follows: Beginning at the point where the Bronx/New York county border meets West 225th 9 Street, thence northwesterly along said border to the New Jersey/New 10 York state line, thence northeasterly along said line to the 11 Westchester/Bronx county border, thence southeasterly along said border 12 to Barnes Avenue, thence southerly along said avenue to Cranford Avenue, 13 thence easterly along said avenue to Hoxie Street, thence southwesterly 14 on said street to the intersection of East 241st Street and Baychester 15 Avenue, thence southeasterly along said avenue to Bissel Avenue, thence 16 southwesterly along said avenue to Barnes Avenue, thence southwesterly 17 along said avenue to East 236th Street, thence northwesterly along said 18 street to Byron Avenue, thence southwesterly along said avenue to East 19 233rd Street, thence northwesterly along said street to White Plains 20 Road, thence southwesterly along said road to East 230th Street, thence 21 northwesterly along said street to Carpenter Avenue, thence southwester-22 ly along said avenue to East 229th Street, thence northwesterly along 23 said street to Bronx Boulevard, thence southwesterly along said boule-24 vard to East Gun Hill Road, thence northwesterly along said road to the 25 Amtrak train tracks, thence northeasterly along said tracks to a point 26 intersected by a line extended northeasterly from the intersection of 27 Webster Avenue and East 211th Street, thence southwesterly along said 28 line to Decatur Avenue, thence southwesterly along said avenue to East 29 Gun Hill Road, thence westerly along said road to Perry Avenue, thence 30 southwesterly along said avenue to East 209th Street, thence southeasterly along said street to Hull Avenue, thence southwesterly along said 32 avenue to East 207th Street, thence northwesterly along said street to 33 Bainbridge Avenue, thence northwesterly along said avenue to Van Cort-34 landt Avenue East, thence southwesterly along said avenue to Rochambeau 35 Avenue, thence northerly along said avenue to East 208th Street, thence 36 northwesterly along said street to Steuben Avenue, thence northeasterly 37 along said avenue to East 210th Street, thence northwesterly along said 38 street to Kossuth Avenue, thence northeasterly along said avenue to 39 Dekalb Avenue, thence northeasterly along said avenue to West Gun Hill 40 Road, thence northwesterly along said road to Mosholu Parkway, thence 41 southeasterly along said parkway to Sedgwick Avenue, thence northwester-42 ly along said avenue to West Mosholu Parkway South, thence southeasterly 43 along said parkway to Paul Avenue, thence southwesterly along said 44 avenue to West 195th Street, thence northwesterly along said street to 45 Reservoir Avenue, thence southwesterly along said avenue to West Kings-46 bridge Road, thence northwesterly along said road to University Avenue, 47 thence southwesterly along said avenue to West 190th Street, thence 48 northwesterly along said street to Webb Avenue, thence northeasterly 49 along said avenue to Reservoir Avenue, thence northerly along said 50 avenue to Sedgwick Avenue, thence southwesterly along said avenue to 51 West 229th Street along the pedestrian walkway, thence northwesterly 52 along said line to West 229th Street, thence northwesterly along said 53 street to Bailey Avenue, thence southwesterly along said avenue to West 54 225th Street, thence northwesterly along said street to the New 55 York/Bronx county line, the point of beginning.



S. 6696 113 A. 9525

82. Eighty-second district. In the county of Bronx, that part of the borough of Bronx bounded by a line described as follows: Beginning at a 2 point where Boston Road intersects with the Bronx-Westchester County line, thence southeasterly along said county line to the Bronx-Nassau 4 County line, thence southerly along said county line to the Bronx-Queens 5 County line, thence westerly along said county line to Westchester 6 Creek, thence northerly along said creek to a point on a line extended 7 easterly from Watson Avenue, thence westerly along said line extended to 8 Watson Avenue, thence westerly along said avenue to Zerega Avenue, 9 thence northerly along said avenue to Powell Avenue, thence westerly 10 along said avenue to Castle Hill Avenue, thence northerly along said 11 avenue to Gleason Avenue, thence easterly along said avenue to Havemeyer 12 Avenue, thence northerly along said avenue to Waterbury Avenue, thence 13 westerly along said avenue to Glebe Avenue, thence northerly along said 14 avenue to Starling Avenue, thence westerly along said avenue to Castle 15 Hill Avenue, thence northerly along said avenue to Manning Street, 16 thence easterly along said street to Glebe Avenue, thence northerly 17 along said avenue to Glover Street, thence northwesterly along said 18 street to St. Raymonds Avenue, thence northeasterly along said avenue to 19 Parker Street, thence southeasterly along said street to Glebe Avenue, 20 thence northeasterly along said avenue to Zerega Avenue, thence 21 northwesterly along said avenue to Dorsey Street, thence northeasterly 22 along said street to Seddon Street, thence northwesterly along said 23 street to Maclay Avenue, thence northeasterly along said avenue to Over-24 ing Street, thence northwesterly along said street to East Tremont 25 Avenue, thence westerly along said avenue to Lurting Avenue, thence 26 northerly along said avenue to a point on a line extended southerly from 27 Lurting Avenue, thence northerly along said line extended to Sackett 28 Avenue, thence southwesterly along said avenue to Paulding Avenue, 29 thence northwesterly along said avenue to Sackett Avenue, thence south-30 westerly along said avenue to Bronxdale Avenue, thence northwesterly 31 along said avenue to Pierce Avenue, thence northeasterly along said 32 avenue to Bogart Avenue, thence northwesterly along said avenue to Van 33 Nest Avenue, thence northeasterly along said avenue to Radcliff Avenue, 34 thence northwesterly along said avenue to Morris Park Avenue, thence 35 northeasterly along said avenue to Yates Avenue, thence northwesterly 36 along said avenue to Rhinelander Avenue, thence northeasterly along said 37 avenue to Tenbroeck Avenue, thence southeasterly along said avenue to 38 Morris Park Avenue, thence easterly along said avenue to Eastchester 39 Road, thence northerly along said road to Stillwell Avenue, thence 40 northerly along said avenue to East Gun Hill Road, thence northwesterly 41 along said road to Gunther Avenue, thence northwesterly along said 42 avenue to Bartow Avenue, thence northeasterly along said avenue to New 43 England Thruway, thence northerly along said thruway to the Hutchinson River, thence northerly along the western bank of said river to the 45 Bronx-Westchester County line, thence northerly then southeasterly along 46 said county line to Boston Road, the point of the beginning. 47 83. Eighty-third district. In the county of Bronx, that part of the 48 49

83. Eighty-third district. In the county of Bronx, that part of the borough of Bronx bounded by a line described as follows: Beginning at the Bronx/Westchester county line, thence southeasterly along said line to the Hutchinson River, thence southerly along said river to its intersection with I-95, thence southwesterly along said interstate to Bartow Avenue, thence southwesterly along said avenue to Gunther Avenue, thence southerly along said avenue to East Gun Hill Road, thence northwesterly along said road to Arrow Avenue, thence westerly along said avenue to Woodhull Avenue, thence southerly along said avenue to Schorr Place,

50

52

53

54

55

56



thence westerly along said place to Eastchester Road, thence northerly along said road to Arnow Avenue, thence westerly along said avenue to Seymour Avenue, thence northerly along said avenue to Dewitt Place, thence northeasterly along said place to East Gun Hill Road, thence northwesterly along said road to Sexton Place, thence southwesterly along said place to Adee Avenue, thence westerly along said avenue to Wilson Avenue, thence southerly along said avenue to Arnow Avenue, 7 thence westerly along said avenue to Lurting Avenue, thence northerly 8 along said avenue to Adee Avenue, thence westerly along said avenue to 9 Boston Road northbound lane, thence southwesterly along said lane to 10 Paulding Avenue, thence northerly along said avenue to Adee Avenue, thence westerly along said avenue to Barnes Avenue, thence northerly 12 along said avenue to South Oak Drive, thence westerly along said drive 13 to North Oak Drive, thence northwesterly along said drive to Rosewood 14 Street, thence westerly along said street to Olinville Avenue, thence 15 northerly along said avenue to Magenta Street, thence easterly along 16 said street to Willett Avenue, thence northerly along said avenue to 17 East Gun Hill Road, thence westerly along said road to Bronx Boulevard, 18 thence northerly along said boulevard to East 229th Street, thence 19 southeasterly along said street to Carpenter Avenue, thence northeaster-20 ly along said avenue to East 230th Street, thence southeasterly along 21 said street to White Plains Road, thence northeasterly along said road to East 233rd Street, thence southeasterly along said street to Byron 23 Avenue, thence northeasterly along said avenue to East 236th Street, 24 thence southeasterly along said street to Barnes Avenue, thence 25 northeasterly along said avenue to Bissel Avenue, thence northeasterly along said avenue to Baychester Avenue, thence easterly along said 27 avenue to East 241st Street, thence northeasterly along said street to 28 Hoxie Street, thence northerly along said street to Cranford Avenue, 29 thence westerly along said avenue to Barnes Avenue, thence northerly 30 along said avenue to the Bronx/Westchester county line, the point and 31 32 place of beginning. 84. Eighty-fourth district. In the county of Bronx, that part of the 33 borough of Bronx bounded by a line described as follows: Beginning at 34 the intersection of Lafayette Avenue and Edgewater Road and a line 35 extended southwesterly from the bank of the Bronx River to said inter-36 section, thence northeasterly along said line extended to said riverbank, thence southerly along said riverbank to the bank of the East 38 River, thence westerly along said riverbank to the Bronx/New York County 39 lines, thence northerly along said line to the 145th Street Bridge, 40 thence easterly along 145th Street to Interstate 87, thence northwesterly along said interstate to East 150th Street, thence southeasterly 42 along said street to Walton Avenue, thence northeasterly along said 43 avenue to the MTA train tracks, thence northwesterly along said tracks 44 45

to a point on a line extended northwesterly from East 157th Street to MTA train tracks, thence southeasterly along said line extended to 46 East 157th Street, thence southeasterly along said street to the western 47 border of Macombs Dam Park, thence northerly along said park border to Macombs Dam Bridge, thence southwesterly along said bridge to a point on 49 a line extended southwesterly from Jerome Avenue, midway between Inter-50 state 87 and the parking garage to Macombs Dam Bridge, thence northeast-51 erly along said line extended to Jerome Avenue, thence northeasterly 52 along said avenue to Sedgwick Avenue, thence northwesterly along said 53 avenue to a point on a line extended westerly from West 161st Street to 54 Sedgwick Avenue, thence easterly along said line extended to the intersection of West 161st Street and Summit Avenue, thence northeasterly



along said avenue to West 166th Street, thence southeasterly along said 1 street to Woodycrest Avenue, thence southwesterly along said avenue to West 165th Street, thence southeasterly along said street to Anderson 3 Avenue, thence southwesterly along said avenue to Jerome Avenue, thence northeasterly along said avenue to West 166th Street, thence northwes-5 terly along said street to Anderson Avenue, thence northeasterly along 6 7 said avenue to Shakespeare Avenue, thence northerly along said avenue to 8 West 169th Street, thence southeasterly along said street to the Edward Grant Highway, thence northerly along said highway to West 170th 9 Street, thence northeasterly along said street to East 170th Street, 10 11 thence easterly along said street to Walton Avenue, thence southerly along said avenue to Eliot Place, thence southeasterly along said place 12 to the Grand Concourse, thence southwesterly along Grand Concourse to 13 Marcy Place, thence southeasterly along said place to Sheridan Avenue, 14 thence southwesterly along said avenue to East 169th Street, thence 15 northwesterly along said street to Grand Concourse, thence southerly 16 along Grand Concourse to East 167th Street, thence northeasterly along 17 said street to Walton Avenue, thence southwesterly along said avenue to 18 East 161st Street, thence southeasterly along said street to Grand Conc-19 20 ourse, thence southwesterly along Grand Concourse to East 158th Street, 21 thence southeasterly along said street to Concourse Village West, thence 22 southwesterly along Concourse Village West to a point on a line extended 23 southwesterly from East 153rd Street to Concourse Village West, thence 24 northeasterly along said line extended to the MTA railroad tracks, 25 thence northwesterly along said tracks to Concourse Village East, thence southeasterly along Concourse Village East to East 153rd Street, thence 26 southeasterly along said street to the westernmost pedestrian pathway 27 28 between East 153rd Street and East 156th Street, thence northeasterly 29 along said pathway to the southernmost pedestrian pathway between Morris Avenue and Courtlandt Avenue, thence southeasterly along said pathway to 30 Courtlandt Avenue, thence northeasterly along said avenue to Thurman 31 32 Munson Way, thence southeasterly along said way to Elton Avenue, thence 33 southwesterly along said avenue to East 154th Street, thence easterly 34 along said street to 3rd Avenue, thence southwesterly along said avenue 35 to East 153rd Street, thence southeasterly along said street to a point 36 on a line extended northwesterly from Rae Street to the intersection of 37 Brook Avenue and East 153rd Street, thence southeasterly along said line 38 extended to Rae Street, thence southeasterly along said street to St. 39 Ann's Avenue, thence southwesterly along said avenue to Westchester 40 Avenue, thence northeasterly along said avenue to Thurman Munson Way, 41 thence southeasterly along said way to Prospect Avenue, thence northerly 42 along said avenue to Longwood Avenue, thence southeasterly along said 43 avenue to Beck Street, thence southwesterly along said street to Leggett 44 Avenue, thence southeasterly along said avenue to the Bruckner Express-45 way, thence northeasterly along said Expressway to Lafayette Avenue, 46 thence northeasterly along said avenue to Edgewater Road, the point of 47 the beginning. 48

85. Eighty-fifth district. In the county of Bronx, that part of the borough of Bronx bounded by a line described as follows: Beginning at a point where a line extended northeasterly from Bryant Avenue intersects with the Cross Bronx Expressway, thence southeasterly along said expressway to Bronx River Avenue, thence southwesterly along said avenue to Bronx River Avenue Access Road Eastbound, thence easterly along said road to Harrod Avenue, thence southerly along said avenue to East 174th Street, thence easterly along said street to a line extended southwesterly from the Bronx River Parkway, thence northeasterly along said line

49

50

51

52

53

54

55



54

55

extended to said parkway, thence to a line extended northwesterly from 1 Metcalf Avenue, thence southeasterly along said line extended to said avenue, thence southerly along said avenue to Westchester Avenue, thence 3 northeasterly along said avenue to Noble Avenue, thence southerly along said avenue to Gleason Avenue, thence easterly along said avenue to 5 Rosedale Avenue, thence southerly along said avenue to Watson Avenue, 6 thence northeasterly along said avenue to Underhill Avenue, thence 7 southerly along said avenue to Bruckner Boulevard, thence northeasterly 8 along said boulevard to White Plains Road, thence southeasterly along 9 said road to Lafayette Avenue, thence southwesterly along said avenue to 10 Taylor Avenue, thence southeasterly along said avenue to Seward Avenue, 11 thence northeasterly along said avenue to Leland Avenue, thence south-12 easterly along said avenue to Randall Avenue, themce northeasterly along 13 said avenue to Underhill Avenue, thence southeasterly along said avenue 14 to Lacombe Avenue, thence northeasterly along said avenue to Screvin 15 Avenue, thence southeasterly along said avenue to Norton Avenue, thence 16 easterly along said avenue to Howe Avenue, thence northerly along said 17 avenue to Lacombe Avenue, thence northeasterly along said avenue to 18 Zerega Avenue, thence southwesterly along said avenue to Turner Avenue, 19 thence along a line extended northwesterly from the middle of the West-20 chester Creek, thence southeasterly along said line extended from said 21 creek, thence to a line extended northeasterly from the Bronx-Queens 22 county line, thence southwesterly along said line extended to said coun-23 ty line, thence westerly along said county line to the Bronx-New York county line, thence northwesterly along said county line to the point 25 where said county line meets the shoreline of the East River, thence northeasterly along said shoreline, to a line extended northeasterly 27 from Lafayette Avenue, thence southwesterly along said line extended to said avenue, thence westerly along said avenue to Bruckner Expressway, 29 thence southwesterly along said expressway to Leggett Avenue, thence 30 northwesterly along said avenue to Beck Street, thence northeasterly 31 along said street to Longwood Avenue, thence northwesterly along said avenue to Hewitt Place, thence northerly along said place to Westchester 33 Avenue, thence northeasterly along said avenue to Intervale Avenue, 34 thence northerly along said avenue to a line extended southwesterly from 35 the intersection of Kelly Street and East 165th Street, thence 36 northeasterly along said line extended to said intersection, thence 37 westerly along said street to Intervale Avenue, thence northerly along 38 said avenue to East 167th Street, thence easterly along said street to 39 Kelly Street, thence northwesterly along said street to Intervale 40 Avenue, thence northeasterly along said avenue to Freeman Street, thence 41 easterly along said street to Vyse Avenue, thence northeasterly along 42 said avenue to East 172nd Street, thence southeasterly along said street 43 to Boone Avenue, thence northeasterly along said avenue to East 174th 44 Street, thence northwesterly along said street to Bryant Avenue, thence 45 northeasterly along said avenue to a line extended southwesterly from 46 the Cross Bronx Expressway, the point of beginning. 47 86. Eighty-sixth district. The county of Bronx, that part of the borough of Bronx, bounded by a line described as follows: where 48 49 Bronx/New York County line meets West 225th Street, thence southeasterly 50 along said street to the point where it becomes West Kingsbridge Road, 51 52

thence southeasterly along said road to Kingsbridge Terrace, thence southwesterly along said terrace to Heath Avenue, thence southwesterly along said avenue to Bailey Avenue, thence southerly along said avenue to the point where it becomes Sedgwick Avenue, thence southerly along said avenue to West Fordham Road, thence northeasterly along said road



to Grand Avenue, thence southwesterly along said avenue to West 184th 1 Street, thence southeasterly along said street to Davidson Avenue, 2 thence northeasterly along said avenue to East Fordham Road, thence 3 northeasterly along said road to Jerome Avenue, thence northeasterly 4 along said avenue to East 190th Street, thence southeasterly along said 5 street to Creston Avenue, thence southwesterly along said avenue to East 6 Fordham Road, thence northeasterly along said road to Grand Concourse, 7 thence southwesterly along Grand Concourse to East 188th Street, thence 8 southeasterly along said street to Tiebout Avenue, thence southwesterly 9 along said avenue to East 187th Street, thence southeasterly along said 10 street to Elm Place, thence northeasterly along said place to East 188th 11 Street, thence southeasterly along said street to Marion Avenue, thence 12 southwesterly along said avenue to East 187th Street, thence southeast-13 erly along said street to Park Avenue, thence southwesterly along said 14 avenue to East 183rd Street, thence southeasterly along said street to 15 Washington Avenue, thence southwesterly along said avenue to East 182nd 16 Street, thence southeasterly along said street to Bathgate Avenue, 17 thence southwesterly along said avenue to East 181st Street, thence 18 southeasterly along said street to Quarry Road, thence northeasterly 19 along said road to Arthur Avenue, thence northeasterly along said avenue 20 to East 183rd Street, thence southeasterly along street to Adams Place, 21 thence southwesterly along said place to East 182nd Street, thence 22 southeasterly along said street to Hughes Avenue, thence southwesterly 23 along said avenue to East 179th Street, thence northwesterly along said 24 street to Arthur Avenue, thence southwesterly along said avenue to East 25 Tremont Avenue, thence easterly along said avenue to Arthur Avenue, 26 thence southwesterly along said avenue to Crotona Park North, thence 27 northwesterly along said park to the point where it becomes Cross Bronx 28 Expressway Service Road, thence westerly along said road to Washington 29 Avenue, thence southwesterly along said avenue to 172nd Street, thence 30 northwesterly along said street to Park Avenue, thence northeasterly 31 along said avenue to East 173rd Street, thence northwesterly along said 32 street to Park Avenue, thence northeasterly along said avenue to 174th 33 Street, thence northwesterly along said street to Webster Avenue, thence 34 southwesterly along said avenue to Belmont Street, thence northwesterly 35 along said street to Clay Avenue, thence northerly along said avenue to 36 a line extended easterly from Mount Eden Parkway, thence westerly along 37 said line to Mount Eden Parkway, thence westerly along said parkway to 38 Weeks Avenue, thence northerly along said avenue to Mount Eden Parkway, 39 thence westerly along said parkway to Eastburn Avenue, thence southerly 40 along said avenue to Mount Eden Parkway, thence northwesterly along said 41 parkway to Morris Avenue, thence northerly along said avenue to East 42 173rd Street, thence westerly along said street to Selwyn Avenue, thence 43 northerly along said avenue to East 174th Street, thence westerly along 44 said street to Walton Avenue, thence northeasterly along said avenue to 45 East Tremont Avenue, thence southwesterly along said avenue to Harrison 46 Avenue, thence northeasterly along said avenue to Morton Place, thence 47 northwesterly along said place to Dr. Martin Luther King Jr. Boulevard, 48 thence southwesterly along said boulevard to West 176th Street, thence 49 northwesterly along said street to Montgomery Avenue, thence northeast-50 erly along said avenue to West Tremont Avenue, thence northwesterly 51 along said avenue to Sedgwick Avenue, thence northeasterly along said 52 avenue to a line extended southeasterly from Interstate 87, thence 53 northwesterly along said line to Interstate 87, thence southwesterly 54 along said interstate to the Roberto Clemente State Park boundary, 55 thence westerly along said boundary to the Bronx/New York County border, 56

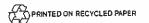


thence northeasterly along said border to its intersection with West 225th Street, the point of beginning.

87. Eighty-seventh district. In the county of Bronx, the part of the 3 borough of Bronx bounded by a line described as follows: Beginning at a 4 point where Boston Road meets Bronx Park East, thence southeasterly along said parkway to Birchall Avenue, thence southerly along said 6 avenue to Sagamore Street, thence easterly along said street to Amethyst 7 Street, thence southerly along said street to Rhinelander Avenue, thence 8 easterly along said avenue to Victor Street, thence southerly along said 9 street to a point where Victor Street intersects Van Nest Street, a line 10 extended southeasterly from said point to Unionport Road, thence south-11 erly along said road to railroad tracks, thence easterly along said 12 tracks to Bronxdale Avenue, thence northwesterly along said avenue to 13 Sackett Avenue, thence northeasterly along said avenue to Paulding 14 Avenue, thence southerly along said avenue to Sackett Avenue, thence easterly along said avenue to a point where Lurting Avenue intersects 16 with a line extending northeasterly from Lurting Avenue, thence souther-17 ly along said line to Lurting Avenue, thence southerly along said avenue 18 to East Tremont Avenue, thence easterly along said avenue to Overing 19 Street, thence southeasterly along said street to Maclay Avenue, thence 20 southwesterly along said avenue to Seddon Street, thence southeasterly 21 along said street to Dorsey Street, thence southwesterly along said 22 street to Zerega Avenue, thence southeasterly along said avenue to Glebe 23 Avenue, thence southwesterly along said avenue to Parker Street, thence 24 northwesterly along said street to St. Raymonds Avenue, thence south-25 westerly along said avenue to Glover Street, thence southeasterly along 26 said street to Glebe Avenue, thence southerly along said avenue to 27 Manning Street, thence westerly along said street to Castle Hill Avenue, 28 thence southerly along said avenue to Starling Avenue, thence easterly 29 along said avenue to Doris Street, thence southeasterly along said 30 street to Lyon Avenue, thence southwesterly along said avenue to Glebe 31 Avenue, thence southerly along said avenue to Westchester Avenue, thence easterly along said avenue to Waterbury Avenue, thence easterly along 33 said avenue to Havemeyer Avenue, thence southerly along said avenue to Gleason Avenue, thence westerly along said avenue to Castle Hill Avenue, 35 thence southerly along said avenue to Powell Avenue, thence easterly along said avenue to Zerega Avenue, thence southerly along said avenue 37 to Watson Avenue, thence easterly along said avenue to the Westchester 38 Creek, thence northerly to a point along said creek, thence southerly 39 along said creek to a point, thence westerly from said point to Zerega 40 Avenue, thence northeasterly along said avenue to Lacombe Avenue, thence 41 northwesterly along said avenue to Howe Avenue, thence southerly along 42 said avenue to Norton Avenue, thence westerly along said avenue to Scre-43 vin Avenue, thence northerly along said avenue to Lacombe Avenue, thence 44 westerly along said avenue to Underhill Avenue, thence northerly along 45 46 said avenue to Randall Avenue, thence westerly along said avenue to Leland Avenue, thence northerly along said avenue to Seward Avenue, 47 thence westerly along said avenue to Taylor Avenue, thence northerly 48 along said avenue to Lafayette Avenue, thence easterly along said avenue 49 to White Plains Road, thence northwesterly along said road - to Bruckner 50 51 Boulevard, thence westerly along said boulevard to Underhill Avenue, thence northerly along said avenue to Watson Avenue, thence westerly along said avenue to Rosedale Avenue, thence northerly along said avenue 53 to Gleason Avenue, thence westerly along said avenue to Noble Avenue, thence northerly along said avenue to Westchester Avenue, thence south-55 westerly along said avenue to Metcalf Avenue, thence northerly along



said avenue to East 174th Street, thence westerly along said street to Harrod Avenue, thence northerly along said avenue to Cross Bronx Expressway Service Road, thence westerly along said road to Bronx River 3 Avenue, thence northeasterly along said avenue to Cross Bronx Expressway, thence northwesterly along said expressway to Cortona Parkway, 5 thence northerly along said parkway to East 179th Street, thence wester-6 ly along said street to Southern Boulevard, thence northerly along said 7 boulevard to Dr. Theodore Kazimiroff Boulevard, thence northerly along 8 said boulevard to East 182nd Street, thence southeasterly along said 9 street to Crotona Parkway, thence southerly along said parkway to Bronx 10 Park South, thence southeasterly along said park to Boston Road, thence 11 northeasterly along said road to Bronx Park East, the point of begin-12 13 88. Eighty-eighth district. In the county of Westchester, the towns of 14 Eastchester, Pelham, Scarsdale and a portion of the city of New Rochelle bounded by a line described as follows: Beginning at the intersection of 16 New Rochelle city line and East Main Street, thence southwesterly along 17 said street to Sunhaven Drive, thence northwesterly along said drive to 18 Plaza Circle, thence northwesterly along said circle to Harding Drive, thence southwesterly along said drive to a line extended northeasterly 20 from Stonelea Place to Harding Drive, thence southeasterly along said 21 line extended to Stonlea Place, thence southeasterly along said place to 22 a line extended northeasterly from Merton Street, thence southwesterly 23 along said line extended to Merton Street, thence southwesterly along 24 said street to Petersville Road, thence northwesterly along said road to 25 a line extended northeasterly midway between Dearborn Street and Halli-26 gan Street, thence southwesterly along said line extended to Lispenard 27 Avenue, thence southeasterly along said avenue to Jefferson Street, 28 thence southwesterly along said street to Stephenson Boulevard, thence 29 northwesterly along said boulevard to Adams Street, thence southwesterly 30 along said street to Rhodes Street, thence northwesterly along said 31 street to Monroe Street, thence northeasterly along said street to 32 Rhodes Street, thence northwesterly along said street to Homestead 33 Place, thence southwesterly along said place to a line extended 34 northeasterly from Palmer Avenue to the terminus of Homestead Place, 35 thence southwesterly along said line to Palmer Avenue, thence southwes-36 terly along said avenue to River Street, thence northwesterly along said 37 street to the Penn Central Railroad tracks, thence southwesterly along said tracks to Cedar Street, thence southeasterly along said street to 39 Huguenot Street, thence southwesterly along said street to North Avenue, 40 thence northwesterly along said avenue to Memorial Highway, thence 41 northwesterly along said highway to Norman Rockwell Boulevard, thence 42 westerly along said boulevard to the traffic circle, thence southwester-43 ly along said traffic circle to a line extended northeasterly from Guion 44 Place to where the traffic circle meets the southbound lane of Norman Rockwell Boulevard, thence southwesterly along said line extended to 46 Guion Place, thence southeasterly along said place to Sickles Avenue, 47 thence southwesterly along said avenue to Prince Street, thence 48 northwesterly along said street to Remington Place, thence southwesterly 49 along said place to a line extended northeasterly from Storer Avenue 50 between Glenwood Place and Maul Place to the terminus of Remington 51 Place, thence southwesterly along said line extended to Storer Avenue, thence southwesterly along Storer Avenue to the Pelham/New Rochelle 53 border, thence northwesterly along said border to the Eastchester/New 54 Rochelle border, thence northeasterly along said border to the 55 Mamaroneck/New Rochelle border, thence southeasterly along said border



to East Main Street, the point of beginning. Furthermore that portion of 1 the city of White Plains bounded by a line described as follows: Begin-2 ning at the point where the Scarsdale/Greenburgh/White Plains town/city 3 lines meet, thence northwesterly along the White Plains city line to the intersection of Aqueduct Road and Russell Street, thence southwesterly 5 along Aqueduct Road to Wilson Street, thence southeasterly along said 6 street to Central Avenue, thence northeasterly along said avenue to 7 Harding Avenue, thence southeasterly along said avenue to Chatterton 8 Avenue, thence easterly along said avenue to Harmon Street, thence 9 southeasterly along said street to Battle Avenue, thence northeasterly 10 along said avenue to the eastbound lane of Tarrytown Road/Route 119, 11 thence easterly along said road to main street, thence easterly along 12 said street to South Lexington Avenue, thence southerly along said 13 avenue to Martine Avenue, thence westerly along said avenue to Bank 14 Street, thence southerly along said street to Quarropas Street, thence 15 northeasterly along said street to Court Street, thence southeasterly 16 along said street to East Post Road, thence northeasterly along said 17 road to Mamaroneck Avenue, thence southeasterly along said avenue to 18 Maple Avenue, thence northeasterly along said avenue to Waller Avenue, 19 thence northwesterly along said avenue to Lion Place, thence easterly 20 along said place to Maple Avenue, thence westerly along said avenue to 21 Dekalb Avenue, thence southeasterly along said avenue to Carheart Avenue, thence southwesterly along said avenue to South Broadway, thence 23 southwesterly along Broadway to Mamaroneck Avenue, thence southeasterly 24 along said avenue to Shapham Place, thence southwesterly along said 25 place to Nosband Avenue, thence southerly along said avenue to Bryant 26 Avenue, thence northeasterly along said avenue to North Street, thence 27 southeasterly along said street to the border of the city of White 28 Plains and the town of Harrison, thence southwesterly along said border 29 to the Scarsdale/White Plains border, thence northwesterly along said 30 border to the point where the Scarsdale/Greenburgh/White Plains 31 town/city lines meet, the point of beginning. 32

89. Eighty-ninth district. In the county of Westchester, all of the 33 city of Mount Vernon and that part of the city of Yonkers bounded by a 34 line described as follows: Beginning at a point where the Westchester 35 County line meets a line extended westerly from Warburton Avenue, thence 36 easterly along said line to Warburton Avenue, thence southerly along 37 said avenue to Shonnard Terrace, thence easterly along said terrace, 38 thence northeasterly along said terrace, thence southerly along said 39 terrace, thence southeasterly along said terrace to Hudson Terrace, 40 thence northeasterly along said terrace to a line extended northwesterly 41 from Patti Lane, thence southeasterly along said line to Patti Lane, 42 thence southeasterly along said lane to North Broadway, thence southwes-43 terly along said way to Shonnard Place, thence southeasterly along said 44 place to Palisade Avenue, thence southwesterly along said avenue to 45 Ashburton Avenue, thence westerly along said avenue to Warburton Avenue, 46 thence southwesterly along said avenue to Riverdale Avenue, thence 47 southerly along said avenue to Vark Street, thence easterly along said 48 street to Jackson Street, thence southwesterly along said street to 49 Highland Avenue, thence southeasterly along said avenue to South Broad-50 way, thence southerly along said way to McLean Avenue, thence southeast-51 erly along said avenue to Cornell Avenue, thence southeasterly along 52 said avenue to Prospect Drive, thence northwesterly along said drive to 53 Canyon Circle, thence easterly along said circle to Park Hill Avenue, 54 thence southeasterly along said avenue to Wendover Road, thence northeasterly along said road to a line extended northwesterly from



South County Trailway, thence southeasterly along said line to South 1 County Trailway, thence southerly along said trailway to a line extended 2 westerly from Jervis Road, thence easterly along said line to Jervis 3 Road, thence southeasterly along said road to the property line of houses on western side of Jervis Road, thence easterly along said property 5 line to the southwest border of Old Croton Trailway State Park, thence 6 southerly along said border to a line extended westerly from Hall Place, 7 thence easterly along said line to Midland Avenue, thence northerly 8 along said avenue to Wendover Road, thence easterly along said road, 9 thence southeasterly along said road to St. Johns Avenue, thence south-10 erly along said avenue to a line extended northerly from the New York 11 State Thruway, thence southerly along said line to the New York State 12 Thruway, thence southwesterly along said thruway to Hillview Avenue, 13 thence southeasterly along said avenue to Kimball Avenue, thence 14 northeasterly along said avenue to Villa Avenue, thence southeasterly 15 along said avenue to Vernon Avenue, thence southwesterly along said 16 avenue to Sherwood Avenue, thence southeasterly along said avenue to 17 Crescent Place, thence southeasterly along said place to Sherwood 18 Avenue, thence northeasterly along said avenue to Yonkers-Mount Vernon 19 town line, thence southwesterly along said town line to the Bronx-West-20 chester County line, thence southwesterly along said county line to a 21 line extended westerly from Warburton Avenue, the point of beginning. 22 90. Ninetieth district. In the county of Westchester, that part of the 23 city of Yonkers bounded by a line described as follows: Beginning at a 24 point where the Yonkers City/Greenburgh Town Line meets the New York/New 25 Jersey State Line, thence easterly along the city/town line to Yonkers 26 City/Scarsdale town line, thence southerly along said line to the Yonk-27 ers city/Eastchester town line, thence southerly along said line to the 28 Yonkers City/Mount Vernon City line to Oak Street, thence westerly along 29 said street to Sherwood Avenue, thence westerly along said avenue to 30 Vernon Avenue, thence northerly along said avenue to Villa Avenue, 31 thence westerly along said avenue to Kimball Avenue, thence southwester-32 ly along said avenue to Hillview Avenue, thence northeasterly along said 33 avenue to Southbound Interstate Route 87, thence northerly along said interstate to a line extending southerly from St. Johns Avenue, thence 35 northerly along said line to St. Johns Avenue, thence northerly along 36 said avenue to Wendover Road, thence westerly along said road to Midland 37 Avenue, thence southerly along said avenue to Hall Place, thence wester-38 ly along said place to a line extended southeasterly from Jervis Road, 39 thence northwesterly along said line to Jervis Road, thence westerly 40 along said road to a line extended easterly from South County Trailway, 41 thence westerly along said line to South County Trailway, thence north-42 erly along said trailway to a line extended easterly from Wendover Road, 43 thence westerly along said line to Wendover Road, thence westerly along 44 said road to Park Hill Avenue, thence northwesterly along said avenue to Canyon Circle, thence westerly along said circle to Prospect Drive, 46 thence southerly along said drive to Cornell Avenue thence northwesterly 47 along said avenue to South Broadway, thence northerly along said way to 48 Highland Avenue, thence westerly on along said avenue to Jackson street, 49 thence northerly along said street to Vark Street, thence westerly along 50 said street to Riverdale Avenue, thence northerly along said avenue to 51 Warburton Avenue, thence northerly along said avenue to Ashburton 52 Avenue, thence easterly along said avenue to Palisade Avenue, thence 53 northerly along said avenue to Shonnard Place, thence westerly along 54 said place to North Broadway, thence northerly along said way to Patti 55 Lane, thence westerly along said lane to a line extended southeasterly 56



122 S. 6696

2

4

5

7

8

9

10

11

12

13

14

15

16

17

19

20

21

22

23

24

25

26

27

28

30

31

32

35

36

39

49

52

to Hudson Terrace, thence northwesterly along said line to Hudson Terrace, thence southerly along said terrace to Shonnard Terrace, thence westerly along said terrace to Warburton Avenue, thence northerly along said avenue to a line extended easterly from the New York/New Jersey state line, thence westerly along said line to the New York/New Jersey state line, thence northerly along said line to the point and place of beginning.

91. Ninety-first district. In the county of Westchester, the towns of Mamaroneck and Rye, and that part of the city of New Rochelle bounded by a line described as follows: Beginning at a point where the New Rochelle / Pelham town line interescts the Westchester / Bronx county line, thence northerly along said town line to Harmon Avenue, thence northerly along said avenue to Storer Avenue, thence northerly on said avenue to a line extended to the intersection of Webster Avenue and Remington Place, thence easterly along said place to Prince Street, thence southerly along said street to Sickles Avenue, thence easterly along said avenue to Guion Place, thence northerly along said place to a point on a line extended westerly from the southernmost section of the Norman Rockwell Boulevard / Memorial Highway traffic circle, thence easterly along said line to said traffic circle, thence northerly on said traffic circle to Memorial Highway, thence easterly along said highway to North Avenue, thence southerly along said avenue to Euguenot Street, thence northeasterly along said street to Cedar Street, thence northwesterly along said street to the railroad tracks that run parallel to Garden Street, thence northerly along said railroad tracks to River Street, thence southeasterly along said street to Palmer Avenue, thence northeasterly along said avenue to a point where the north and southbound lanes of Palmer Avenue are parallel, thence easterly across the median between lanes of Palmer Avenue to the northbound lane of Palmer Avenue, thence northerly along said avenue to a line extended from said avenue to Homestead Place, thence northeasterly along said place to Rhodes Street, thence southeasterly along said street to Monroe Street, thence westerly along said street to Rhodes Street, thence southeasterly along said street to Adams Street, thence northeasterly along said 34 street to Stephenson Boulevard, thence southeasterly along said boulevard to Jefferson Street, thence northeasterly along said street to Lispenard Avenue, thence northerly along said avenue to Halligan Street, 37 thence northeasterly along said street to Petersville Road, thence 38 southeasterly along said road to Merton Street, thence northeasterly along said street to Stonelea Place, thence northwesterly along said 40 place to a point on a line extended southeast from the terminus of Hard-41 ing Drive, thence northeasterly along said line to Harding Drive, thence 42 northeasterly along said drive to Plaza Traffic Circle, thence 43 northeasterly across said circle to Harding Drive, thence southerly along the Plaza Traffic Circle to Sunhaven Drive, thence southerly along 45 said drive to Boston Post Road, thence northeasterly along said road to 46 East Main Street, thence northeasterly along said street to the town 47 line between New Rochelle / Mamaroneck, thence southerly along said 48 boarder to the point where said town line intersects the Westchester / Bronx county line, thence westerly along said county line to the point 50 and place of beginning; and the city of Rye. 51

92. Ninety-second district. In the county of Westchester, the towns of 53 Greenburgh and Mount Pleasant.

93. Ninety-third district. In the County of Westchester, the towns of 54 Bedford, Harrison, Lewisboro, Mount Risco, New Castle, North Castle, 55 North Salem, Pound Ridge and a portion of the city of White Plains 56



38

39

40

41

42

43 44

45 46

47

48

49

50

51 52

53

54 55

bounded by a line described as follows: Beginning at a point where the Greenburgh town line meets the North Castle/White Plains town/city line, thence easterly along the White Plains city line to the Harrison/White Plains town/city line, thence southerly along said line to North Street, thence northwesterly along said street to Bryant Avenue, thence westerly 5 along said avenue to Nosband Avenue, thence northerly along said avenue 7 to Shapham Place, thence northeasterly along said place to Mamaroneck Avenue, thence northwesterly along said avenue to South Broadway, thence 8 northwesterly along said broadway to Carhart Avenue, thence northeaster-9 ly along said avenue to Dekalb Avenue, thence northerly along said 10 11 avenue to Maple Avenue, thence easterly along said avenue to a ramp, 12 thence northwesterly along said ramp to South Broadway, thence northerly 13 along said broadway to Lyon Place, thence westerly along said place to Waller Avenue, thence southeasterly along said avenue to Maple Avenue, 14 thence southwesterly along said avenue to Mamaroneck Avenue, thence 15 16 northwesterly along said avenue to East Post Road, thence southwesterly along said road to Court Street, thence northwesterly along said street 17 18 to Quarropas Street, thence southwesterly along said street to Fisher 19 Avenue, thence westerly along said avenue to the sidewalk northwesterly 20 of Fisher Avenue, thence northwesterly along said sidewalk to Bank Street, thence northerly along said street to Martine Avenue, thence 21 22 easterly along said avenue to South Lexington Avenue, thence northerly 23 along said avenue to Route 119/Main Street, thence westerly along said street to Battle Avenue, thence westerly along said avenue to Harmon 24 25 Street, thence northwesterly along said street to Chatterton Avenue, 26 thence westerly along said avenue to Harding Avenue, thence northwester-27 ly along said avenue to Central Avenue, thence southwesterly along said avenue to Wilson Street, thence northerly along said street to Aqueduct 28 Road, thence northeasterly along said road to the White Plains/North 29 30 Castle city/town line, thence northerly along said line to the point of 31 beginning.

94. Ninety-fourth district. In the county of Putnam, the towns of Carmel, Patterson, Putnam Valley, and Southeast; in the county of West-chester, the towns of Somers and Yorktown.

95. Ninety-fifth district. In the county of Putnam, the towns of Kent and Philipstown; in the county of Westchester, the towns of Cortlandt, Ossining and the city of Peekskill.

96. Ninety-sixth district. In the county of Rockland, the towns of Clarkstown, Haverstraw, and a portion of the town of Ramapo bounded by a described as follows: Beginning at the point where the Clarkstown/Ramapo Town Line intersects the New Square/New Hempstead Village Line, thence southwesterly along said village line to Bristol Lane, thence northwesterly along said lane to Jennifer Court, thence northerly along said court to Pascack Brook, thence northwesterly along said brook to its intersection with Janet Drive, thence southwesterly along said drive to Bristol Lane, thence westerly along said lane to Sunny Ridge Road, thence southwesterly along said road to a point just before the bend on said road, thence westerly from said point along a line extending to a point at the intersection of Bonnie Court and Schettig Court, thence southwesterly on Bonnie Court to Durante Court, thence westerly along said court to a point at the end of said court, thence southwesterly from said point to Hempstead Road, thence southeasterly along Hempstead Road to Seabird Avenue, thence westerly along said avenue to 4 WD Road, thence southwesterly along said road to West Ecker-Road, thence southwesterly from said road to Zuba Lane, thence northeasterly along said lane to Viola Road, thence southeasterly along



23

24

25

26

27

28

29

30

31

32

33

34

35

36

37

38

40

41

42

43

44

45

46

47

48

49

50

51

52

53

54

55

said road to the New Hempstead Village Line, thence northwesterly along 1 said village line to Southgate Drive, thence northerly along said drive 2 to Manchester Drive, thence northwesterly along said drive to Fessler 3 Drive, thence westerly along said drive to State Highway 306, thence northwesterly along said highway to a point where said highway inter-5 sects Mariner Way, thence northeasterly from said point along a line 6 extended easterly to a point between Highway 306 and the southern end of 7 Ashlawn Avenue, thence northwesterly along a line extended from said 8 point to Grandview Avenue, thence westerly along said avenue to 9 Cambridge Road, thence northerly along said road to Moccasin Place, 10 thence northwesterly along said place to Glenbrook Road, thence south-11 westerly along said road to Forshay Road, thence northwesterly along 12 said road to Willow Tree Road, thence northeasterly along said road to 13 State Highway 306, thence northwesterly along said highway to Haverstraw 14 Road, thence southwesterly along said road to Ladentown Road, thence 15 northeasterly along said road to Mohawk Lane, thence northerly along 16 said lane to the Haverstraw/Ramapo Town Line, thence easterly along said 17 town line to the Clarkstown/Ramapo Town Line, thence southerly along 18 said town line to the New Square/New Hempstead Village Line, the point 19 and place of beginning. 20 21

97. Ninety-seventh district. In the county of Rockland, the town of Orangetown, and that part of the town of Ramapo bounded by a line described as follows: Beginning at a point where the New Square Village line meets the Ramapo/Clarkstown town line, thence southerly along said town line, thence westerly along said town line, thence southerly along said town line to the Orangetown/Ramapo town line, thence southerly along said town line, thence westerly along said town line to the New York/New Jersey state line, thence northwesterly along said state line to the Hillburn Village line, thence northeasterly along said village line, thence southeasterly along said village line, thence northeasterly along said village line, thence easterly along said village line, thence southwesterly along said village line to the Suffern village line, thence northeasterly along said village line, thence southeasterly along said village line to Haverstraw Road, thence northeasterly along said road to Viela Road, thence easterly along said road to Spook Rock Road, thence southeasterly along said road to Viola/Montebello village line, thence southeasterly along said village line, thence southwesterly along said village line, thence southerly along said village line to Highview Road, thence southeasterly along said road to West Maple Avenue, thence southeasterly along said avenue to a line extended northerly from the midpoint of Hershel Terrace and Challenger Court to a point where Briarcliff Lane meets a line extended easterly from Cloverdale Lane, thence northerly along said line to Briarcliff Lane, thence southerly along said lane to Cameo Ridge Road, thence easterly along said road to Hilltop Lane, thence southeasterly along said lane to a line extended northwesterly from Hopal Lane, thence southeasterly along said line to Hopal Lane, thence easterly along said lane to Blauvelt Road, thence southerly along said road to Maple Avenue, thence easterly along said avenue to Ellish Parkway, thence northerly along said parkway to a line extended westerly from 1st Street, thence easterly along said line to 1st Street, thence easterly along said street to North Cole Avenue, thence southerly along said avenue to the Spring Valley Village line, thence easterly along said village line, thence northeasterly along said village line, thence easterly along said village line to Franka Place, thence easterly along said place to Twin Avenue, thence northerly along said avenue to Elm Street, thence easterly along said street to Union

54

55

Road, thence northwesterly along said road to West Eckerson Road, thence 1 easterly along said road to a line extended westerly from West Eckerson Road, thence easterly along said line to West Eckerson Road, thence 3 easterly along said road to a line extended southwesterly from Seabird Avenue, thence along said line to Seabird Avenue, thence easterly along said avenue to. Hempstead Road, thence northerly along said road to a 6 line extended southwesterly from Durante Court, thence northeasterly 7 along said line to Durante Court, thence easterly along said court to 8 Bonnie Court, thence northeasterly along said court to a line extended 9 westerly from Sunny Ridge Road, thence easterly along said line to Sunny 10 Ridge Road, thence northeasterly along said road to Bristol Lane, thence easterly along said lane to Janet Drive, thence northerly along said 12 drive, thence easterly along said drive to a lipe extended westerly from 13 Jennifer Court, to a line extended northwesterly from said line, to a 14 line extended northerly from said line to Janet Drive, thence southwes-15 terly along said lines to Jennifer Court, thence southerly along said 16 court to Bristol Lane, thence easterly along said lane to North Main 17 Street, thence northerly along said street to New Square village line, 18 thence easterly along said village line to the point where the New 19 Square village line meets the Ramapo/ Clarkstown town line, the point of 20 21 beginning. 22 98. Ninety-eighth district. In the county of Orange, the towns of Deerpark, Greenville, Minisink, Monroe, Tuxedo and Warwick and the city 23

of Port Jervis; in the county of Rockland, that part of the town of Ramapo bounded by a line described as follows: Beginning at a point 25 where Mohawk Lane meets Ramapo/Haverstraw town line, thence southerly 26 along said lane to Ladentown Road, thence southwesterly along said road 27 to Haverstraw Road, thence northeasterly along said road to State High-28 306, thence southerly along said highway to Willowtree Road, thence 29 southwesterly along said road to Forshay Road, thence southeasterly along said road to Glenbrook Road, thence easterly along said road to 31 Moccasin Place, thence southeasterly along said place to Cambridge Road, thence southerly along said road to Grandview Avenue, thence easterly 33 along said avenue to the point where in intersects a line extended 35 southerly halfway between State Highway 306 and Ashland Avenue, thence southerly along said line to a point where it intersects a line extend-36 ing easterly from Mariner Way, thence westerly along said line to State 37 Highway 306, thence southeasterly along said highway to Fessler Drive, 38 thence easterly along said drive to Manchester Drive, thence southerly 39 along said drive to Southgate Drive, thence southerly along said drive 40 to Viola Road, thence southeasterly along said road to Jonathan Place, thence easterly along said place to a line extended southeasterly from 42 43 Union Road to said place thence northwesterly along said line extended Union Road to the New Hempstead village line, thence along said 44 village line to where it intersects Viola Road, thence northerly along 45 road to Zuba Lane, thence southerly along said lane to Eckerson 46 Road, thence westerly along said road to Union Road, thence southeaster-47 ly along said road to Elm Street, thence westerly along said street to 49 Twin Avenue, thence southerly along said avenue to Franka Place, thence southwesterly along said place to the Monsey/Spring Valley.village line 50 thence southwesterly along said village line to North Cole Avenue, 51 thence northwesterly along said avenue to 1st Street, thence southwesterly along said street to Herrick Avenue, thence westerly along said 53 avenue to a line extended easterly from Ellish Parkway, thence westerly along said line to Ellish Parkway, thence southwesterly along said parkway to Maple Avenue, thence westerly along said avenue to Blauvelt Road,



thence northwesterly along said road to Hopal Lane, thence northwesterly along said lane to its end, thence northwesterly along a line extended from Hopal Lane to Hilltop Lane, thence northerly along said lane to Cameo Ridge Road, thence westerly along said road to Briarcliff Drive, thence northerly along said drive to a point where a line extended northerly from a point on West Maple Avenue half way between Hershell Terrace and Challenger Court intersects a line extended easterly from Cloverdale Lane, thence southerly along said line to West Maple Avenue, thence northwesterly along said avenue to Highview Road, thence northwesterly along said road until it meets the Monsey/Suffern village line, thence northerly along said village line until it meets Spook Rock, Road, thence northwesterly along said road to Viola Road, thence wester-ly along said road to US Route 202, thence southwesterly along said route until it meets the Montebello/Suffern village line, thence south-westerly along said village line to its intersection with Hillburn/Suffern village line, thence westerly along the Hillburn village line until it meets the Ramapo town line, thence northerly along said town line until it meets Mohawk Lane, the point of beginning. 

99. Ninety-ninth district. In the county of Orange the towns of Blooming Grove, Chester, Cornwall, Goshen, Hamptonburgh, Highlands, New Windsor, Wawayanda and Woodbury; in the county of Rockland the town of Stoney Point.

100. One hundredth district. In the county of Orange, the towns of Mount Hope, Wallkill, and the city of Middletown; in the county of Sullivan, the towns of Bethel, Callicoon, Cochecton, Delaware, Fallsburg, Forestburgh, Freemont, Highland, Liberty, Lumberland, Mamakating, Rockland, Thompson and Tusten.

101. One hundred first district. In the county of Delaware, the towns of Andes, Bovina, Davenport, Delhi, Hamden, Meredith; in the county of Herkimer the towns of Columbia, German Flatts, Litchfield, Little Falls, Warren, Winfield and the city of Little Falls; in the county of Oneida, the towns of Paris, New Hartford; in the county of Orange, the towns of Crawford and Montgomery; in the county of Otsego the towns of Maryland, Middlefield, Springfield and Westford; in the county of Sullivan, the town of Neversink; in the county of Ulster, the towns of Denning, Hardenburgh, Shawangunk and Wawarsing.

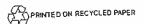
of Coeymans, Rensselaerville and Westerlo; in the county of Columbia, the towns of Stockport and Stuyvesant; in the county of Delaware, the towns of Harpersfield, Kortright, Middletown, Roxsbury, and Standford; the county of Greene; in the county of Otsego, the towns of Cherry Valley, Decatur, Roseboom, and Worcester; the county of Schoharie; in the county of Ulster, the town of Saugerties.

103. One hundred third district. In the county of Dutchess, the towns of Red Hook and Rhinebeck; in the county of Ulster, the towns of Esopus, Gardiner, Hurley, Kingston, Marbletown, New Paltz, Olive, Plattekill, Rochester, Rosendale, Shandaken, Ulster, Woodstock and the city of Kingston.

48 ston.
49 104. One hundred fourth district. In the county of Dutchess, the
50 cities of Beacon and Poughkeepsie; in the county of Orange, the town of
51 Newburgh and the city of Newburgh; in the county of Ulster, the towns of
52 Lloyd and Marlborough.

Lloyd and Marlborougn.

105. One hundred fifth district. In the county of Dutchess, the towns
of Beekman, Dover, East Fishkill, Fishkill, LaGrange, Pawling, Union
Vale, Wappinger and Washington.



2

3

5

6

7

8

9

10

11

13

14

15

16

17

18

19

20

21

22

23

24

25

26

27 28

29

30

31

32

33

34

35

36

37 38

39

40

41 42

43

44

45 46

47 48

49

50

51

52

53

54 55 106. One hundred sixth district. In the county of Columbia, the towns

of Ancram, Claverack, Copake, Clermont, Gallatin, Germantown, Ghent, Greenport, Livingston, Taghkanic and the city of Hudson; furthermore, in the county of Dutchess, the towns of Amenia, Clinton, Hyde Park, Milan, North East, Pine Plains, Pleasant Valley, Poughkeepsie, and Stanford. 107. One hundred seventh district. In the county of Columbia, the towns of Austerlitz, Canaan, Chatham, Hillsdale, Kinderhook, and New Lebanon; in the county of Rensselaer, the towns of Berlin, Brunswick, East Greenbush, Grafton, Hoosick, Nassau, Petersburgh, Pittstown, Poestenkill, Sand Lake, Schaghticoke, Schodack, Stephentown, and that part of the city of Troy bounded by a line described as follows: Beginning at a point where the Waterford/Schaghticoke municipal border meets the Troy city line, thence southeasterly along said city line to Pinewoods Avenue, thence northwesterly along said avenue to Larch Avenue, thence southerly along said avenue to Collins Avenue, thence southwesterly along said avenue to Pawling Avenue, thence northwesterly along said avenue to Congress Street, thence northwesterly along said street to Brunswick Road, thence easterly along said road to a line extended southerly from Bleecker Avenue, thence northerly along said line extended to Bleecker Avenue, thence northerly along said avenue to Tibbits Avenue, thence northwesterly along said avenue to Bouton Road, thence northwesterly along said road to Fifteenth Street, thence northeasterly along said street to Jacob Street, thence southeasterly along said street to 17th Street, thence northeasterly along said street to Hoosick Street, thence southeasterly along said street to Lavin Court, thence northeasterly along said court to a line extended southerly from Lavin Court, thence northerly along said line extended to Lavin Court, thence northeasterly along said court to Frear Park Road, thence northwesterly along said road to Oakwood Avenue, thence northeasterly along said avenue to a line extended easterly from Garden Court, thence westerly along said line extended to the Uncle Sam Bikeway, thence northeasterly along said bikeway to a line extended southeasterly from One Hundred Second Street, thence northwesterly along said line extended to One Hundred Second Street, thence northwesterly along said street to the Rensselaer County line, thence northeasterly along said line to the Troy city line to the point where the Waterford/Schaghticoke municipal border meets, the point of beginning; in the county of Washington, the towns of Cambridge and White Creek.

108. One hundred eighth district. In the county of Albany, the cities of Cohoes, Green Island, and Watervliet, and that portion of the city of Albany bounded by a line described as follows: Beginning at a point where the Everett Road Extension intersects Watervliet Avenue, thence southeasterly along said avenue to Commerce Avenue, thence southeasterly along said avenue to a line extended northwesterly from the dead end of Prospect Avenue Extension, thence southeasterly along said line to said dead end, thence to a line extended northwesterly from the border of Tivoli Park to said dead end, thence southeasterly along said line to said border, thence northeasterly along said border to the Penn Central Railroad (CSX), thence easterly along said tracks to Northern Boulevard, thence northeasterly along said boulevard to Shaker Road, thence northwesterly along said road to Old Hickory Drive, thence northeasterly along said drive to Loudon Road, thence northwesterly along said road to the Colonie-Albany town/city line, thence southeasterly along said line to the Albany City/Rensselaer county line, thence southerly along said line to the City of Albany/Bethlehem town line, thence northwesterly along said line to New York State Thruway 87, thence northwesterly along



said thruway to a line extended southwesterly from Holmes Court, thence northeasterly along said line to Holmes Court, thence northeasterly along said court to Whitehall Road, thence southeasterly along said road 3 to Marwill Street, thence northeasterly along said street to Hackett Boulevard, thence northeasterly along said boulevard to Holland Avenue, 5 thence northwesterly along said avenue to a line extended southwesterly 6 from Myrtle Avenue between Knox Street and Lark Street to Cornell Drive, 7 thence northeasterly along said line extended to said avenue, thence 8 northwesterly along said avenue to Robin Street, thence northeasterly 9 along said street to Dana Avenue, thence southeasterly along said avenue 10 to Delaware Avenue, thence northeasterly along said avenue to Jefferson 11 Street, thence southeasterly along said street to Dove Street, thence 12 northeasterly along said street to Madison Avenue, thence southeasterly 13 along said avenue to Museum Road, thence southwesterly along said road 14 to Park Avenue, thence southeasterly along said avenue to Eagle Street, 15 thence northeasterly along said street to Madison Place, thence south-16 easterly along said place to Philip Street, thence northeasterly along 17 said street to Hamilton Street, thence southeasterly along said street 18 to Grand Street, thence northeasterly along said street to South Mall 19 Arterial, thence southeasterly along said arterial to South Pearl 20 Street, thence northeasterly along said street to Clinton Avenue, thence 21 northwesterly along said avenue to Chapel Street, thence southwesterly 22 along said street to Columbia Street, thence northwesterly along said 23 street to a line southwesterly from North Hawk Street to Columbia 24 Street, thence northeasterly along said line extended to Sheridan 25 Avenue, thence northwesterly along said avenue to South Swan Street, 26 thence southwesterly along said street to Elk Street, thence northwes-27 terly along said street to Lark Street, thence southwesterly along said street to Washington Avenue, thence northwesterly along said avenue to 29 Central Avenue, thence northwesterly along said avenue to Henry Johnson Boulevard, thence southwesterly along said boulevard to Washington 31 Avenue, thence northwesterly along said avenue to Cortland Place, thence 32 southwesterly along said place to State Street thence northwesterly 33 along said street to Ontario Street, thence northeasterly along said 34 street to Benson Street, thence northwesterly along said street to North 35 Main Street, thence northeasterly along said street to Manning Boule-36 vard, thence northwesterly along said boulevard to North Allen Street, 37 thence northeasterly along said street to Central Avenue, thence 38 northwesterly along said avenue to Everett Road Extension, thence 39 northeasterly along said extension to Watervliet Avenue Extension, the 40 point of beginning; furthermore in the county of Rensselaer, the town of 41 North Greenbush, the City of Rensselaer, and that portion of the city of 42 Troy bounded by a line described as follows: Beginning at a point where 43 the Rensselaer county line and Albany county line is intersected by a 44 line extended westerly from 102nd Street, thence easterly along said 45 line to 102nd Street, thence easterly along said street to 9th Avenue to 46 a line extended westerly from Boston-Marie Railroad, thence easterly 47 along said line extended to said railroad, thence southwesterly along 48 said railroad to a line extended westerly from Oakwood Avenue to Garden 49 Court, thence easterly along said line to Oakwood Avenue, thence south-50 westerly along said avenue to Frear Avenue, thence easterly along said 51 avenue to Frear Park Road, thence easterly along said road to Lavin Court, thence southerly along said court to a line extending northerly 53 from Lavin Court, thence southerly along said line to Lavin Court, 54 thence southerly along said court to Hoosick Street, thence westerly 55 along said street to 17th Street, thence southwesterly along said street



to Jacob Street, thence northwesterly along said street to 15th Street, thence southwesterly along said street to Bouton Road, thence southeasterly along said road to Tibbits Avenue, thence southeasterly along said avenue to Bleeker Avenue, thence southwesterly along said avenue to a line extending northerly from Brunswick Road to Bleeker Avenue, thence 5 southerly along said line to Brunswick Road, thence westerly along said road to Congress Street, thence southeasterly along said street to Pawl-7 ing Avenue, thence southeasterly along said avenue to Collins Avenue, 8 thence northeasterly along said avenue to Larch Avenue, thence 9 northeasterly along said avenue to Pinewoods Avenue, thence southeaster-10 ly along said avenue to the Troy/Brunswick city-town line, thence south-11 erly along said line to the Troy/North Greenbush city/town line, thence 12 westerly along said line to the Albany/Rensselaer county line, thence 13 northerly along said line to 102nd Street to the point where the Rensselaer County line and Albany County line is intersected by a line 15 extended westerly from 102nd Street, the point of beginning; furthermore 16 in the county of Saratoga, the town and village of Waterford. 17 18

19

20

21

22

23

24

25

26

27

28

30

31

32

34

35

36

37

38

39

40

41

42

43

44

45

46

47

48

49

50

51

52

53

54

55

56

109. One hundred ninth district. In the county of Albany, the towns of Bethlehem, Guilderland, New Scotland and that part of the city of Albany bounded by a line described as follows: Beginning at a point where Shaker Road intersects the Albany/Colonie city/town line, thence easterly along said line to New Loudon Road, thence southwesterly along said road to Old Hickory Drive, thence southwesterly along said drive to Shaker Road, thence southeasterly along said road to Northern Boulevard, thence southwesterly along said boulevard to Penn Central Railroad (CSX), thence northwesterly along said tracks to a line extended northerly from the border of Trivoli Park, thence westerly along said park border to a line extended southeasterly from Prospect Street to Trivoli Park, thence northwesterly along said line extended to a point on Commerce Avenue, thence northwesterly along said avenue to Watervliet Avenue Extension, thence northwesterly along said extension to Everett Road Extension, thence southwesterly along said extension to Central Avenue, thence southeasterly along said avenue to North Allen Street, thence southwesterly along said street to Manning Boulevard, thence southeasterly along said boulevard to North Main Avenue, thence southwesterly along said avenue to Benson Street, thence southeasterly along said street to Ontario Street, thence southwesterly along said street to State Street, thence southeasterly along said street to Cortland Place, thence northwesterly along said place to Washington Avenue, thence southeasterly along said avenue to Washington Avenue, thence southeasterly along said avenue to Henry Johnson Boulevard, thence northeasterly along said boulevard to Central Avenue, thence southeasterly along said avenue to Lark Street, thence northeasterly along said street to Elk Street, thence southeasterly along said street to South Swan Street, thence northeasterly along said street to a line extended southwesterly from Sheridan Avenue to the intersection of South Swan Street and Elk Street, thence northeasterly along said line extended to Sheridan Avenue, thence southeasterly along Sheridan Avenue to a line extended northeasterly from the end of Columbia Street to Sheridan Avenue, thence southwesterly along said line extended to Columbia Street, thence southeasterly along said street to Chapel Street, thence northeasterly along said street to Clinton Avenue, thence southeasterly along said avenue to North Pearl Street, thence southwesterly along said street to South Pearl Street, thence, southwesterly along said street to the South Mall Arterial, thence northwesterly along said arterial to Grand Street, thence southwesterly along said street to Hamilton Street, thence northwesterly



51

52

53

along said street to Phillip Street, thence southwesterly along said 1 street to Madison Place, thence northwesterly along said place to Eagle Street, thence southwesterly along said street to Park Avenue, thence 3 northwesterly along said avenue to Museum Road, thence northeasterly along said road to Madison Avenue, thence northwesterly along said 5 avenue to Dove Street, thence southwesterly along said street to Jeffer-6 son Street, thence northwesterly along said street to Delaware Avenue, 7 thence southwesterly along said avenue to Dana Avenue, thence northwes-8 terly along said avenue to Robin Street, thence southwesterly along said 9 street to Myrtle Avenue, thence southeasterly along said avenue to a 10 point on a line extended northeasterly from the intersection of Cornell 11 Drive and Holland Avenue, thence southwesterly along said line extended 12 to said intersection, thence southeasterly along said avenue to Hackett Boulevard, thence southwesterly along said boulevard to Marwill Street, 14 thence southwesterly along said street to Whitehall Road, thence 15 northwesterly along said road to Holmes Court, thence southwesterly 16 along said court to its end, thence a line extended northeasterly from 17 Interstate 87 to the end of Holmes Court, thence southwesterly along 18 said line extended to Interstate 87, thence southeasterly along said 19 interstate to the border of the city of Albany and the town of Bethle-20 hem, thence northwesterly along said border to the Albany/Guilderland 21 line, thence northwesterly along said border, thence 22 northeasterly along said border, thence southeasterly along said border 23 to the Albany/Colonie city/town line, thence southeasterly along said 24 border to Shaker Road, the point and place of beginning. 25

110. One hundred tenth district. In the county of Albany, the town of 26 Colonie; in the county of Schenectady, the town of Niskayuna; and that 27 part of the city of Schenectady bounded by a line described as follows: 28 beginning at the intersection of the towns of Colonie and Rotterdam and 29 the city of Schenectady, thence easterly along the Rotterdam/Schenectady 30 city/town line to Watt Street, thence southeasterly along said street to 31 Jerry Street, thence northeasterly along said street to Dartmouth 32 Street, thence northeasterly along said street to Albany Street, thence 33 northwesterly along said street to Frank Street, thence northeasterly 34 along said street to State Street, thence northwesterly along said 35 street to Spruce Street, thence northeasterly along said street to 36 Central Park Road, thence southeasterly along said road to Fehr Avenue, 37 thence northeasterly along said avenue to Duck Pond Drive, thence 38 northwesterly along said drive to Central Park Road, thence northwester-39 ly along said road to Bradley Boulevard, thence northwesterly along said 40 boulevard to Bradley Street, thence northwesterly along said street to 41 North Brandywine Avenue, thence northeasterly along said avenue to Union 42 Street, thence northwesterly along said street to Washington Avenue, 43 thence southerly along said avenue to State Street, thence northwesterly 44 along said street to Schenectady city line, thence northeasterly along 45 said city line to Schenectady/Niskayuna city/town line, thence southerly 46 along said city/town line to the Albany/Schenectady county line, thence 47 westerly along said line to the intersection of the towns of Colonie and 48 Rotterdam and the city of Schenectady, the point of beginning. 49

111. One hundred eleventh district. In the county of Albany, the towns of Berne and Knox; in the county of Schenectady, the towns of Duanesburg, Princetown, Rotterdam, and that portion of the city of Schenectady bounded by a line described as follows: Beginning at a point where Rotterdam town city line meets State Street, thence southeasterly along said street to Washington Avenue, thence northerly along said avenue to Union Street, thence southeasterly along said street to North Brandywine



Avenue, thence southwesterly along said avenue to Bradley Street, thence southeasterly along said street to a point where it becomes Bradley Boulevard, thence southeasterly along said boulevard to a point where it 3 becomes Central Park Road, thence southeasterly along said road to a point where it becomes Duck Pond Drive, thence southeasterly along said drive to Fehr Avenue, thence southwesterly along said avenue to Central 6 Park Road, thence northwesterly along said road to Spruce Street, thence 7 southwesterly along said street to State Street, thence southeasterly along said street to Frank Street, thence southwesterly along said 9 street to Albany Street, thence southeasterly along said street to Dart-10 mouth Street, thence southwesterly along said street to Jerry Street, 11 thence northwesterly along said street to Watt Street, thence northwes-12 terly along said street to the Rotterdam/Schenectady city line, thence 13 northwesterly along said line to State Street, the point of beginning; 14 and the county of Montgomery. 15 16

112. One hundred twelfth district. In the county of Saratoga the towns of Ballston, Charlton, Clifton Park, Galway, Greenfield, Halfmoon, Milton, Providence; in the county of Schenectady the town of Glenville.

17

18

28

29

30

37

39

40

41

42 43

44

45

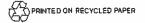
46

47

48

49 50

- 19 113. One hundred thirteenth district. In the county of Saratoga the
  20 towns of Malta, Moreau, Northumberland, Saratoga, Stillwater, and
  21 Wilton, the cities of Saratoga Springs and Mechanicville; in the county
  22 of Washington the towns of Argyle, Easton, Fort Edward, Greenwich, Hart23 ford, Jackson, Kingsbury and Salem.
- 114. One hundred fourteenth district. The county of Essex; the county of Warren; in the county of Saratoga the towns of Corinth, Day, Edin-burg, Hadley; in the county of Washington the towns of Dresden, Fort Ann, Granville, Hampton, Hebron, Putnam and Whitehall.
  - 115. One hundred fifteenth district. The county of Clinton; the county of Franklin; in the county of St. Lawrence, the towns of Brasher, Hopkinton, Lawrence and Piercefield.
- 116. One hundred sixteenth district. In the county of Jefferson, the
  towns of Alexandria, Antwerp, Brownville, Cape Vincent, Clayton, Hounsfield, Lyme, Orleans, Pamelia, Philadelphia, Theresa, and the city of
  Watertown; in the county of St. Lawrence the towns of Canton, De
  Peyster, Hammond, Lisbon, Louisville, Macomb, Massena, Morristown, Oswegatchie, Potsdam, Rossie, Waddington, and all of the city of Ogdensburg.
  - 117. One hundred seven Eeenth district. In the county of Jefferson the towns of Adams, Champion, Henderson, Le Ray, Lorraine, Rodman, Rutland, Watertown, Wilna, and Worth; the county of Lewis; in the county of Oneida, the towns of Annsville, Ava, Camden, Forestport, Florence, Kirkland, Remsen, Verona, Vienna, and Westmoreland; and in the county of St. Lawrence, the towns of De Kalb, Edwards, Fowler, Gouverneur, Hermon, Pitcairn, and Russell.
  - 118. One hundred eighteenth district. The county of Fulton; the county of Hamilton; in the county of Herkimer, the towns of Danube, Fairfield, Herkimer, Manheim, Newport, Norway, Ohio, Russia, Salisbury, Schuyler, Stark, and Webb; in the county of Oneida, the towns of Boonville, Deerfield, Lee, Steuben, Trenton, and Western; in the county of St. Lawrence, the towns of Clare, Clifton, Colton, Fine, Madrid, Norfolk, Parishville, Pierrepont, and Stockholm.
- 51 119. One hundred nineteenth district. In the county of Herkimer, the 52 town of Frankfort; in the county of Oneida the towns of Floyd, Marcy, 53 Whitestown and the cities of Rome and Utica.
- 120., One hundred twentieth district. In the county of Jefferson the town of Ellisburg; in the county of Onondaga the town of Lysander; in the county of Oswego the towns of Albion, Amboy, Boylston, Constantia,



11

12

13

14

15

16

17

18

21

22

23

24

25

26

37

56

- Granby, Hastings, Mexico, New Haven, Orwell, Palermo, Parish, Redfield, Richland, Sandy Creek, Schroeppel, Scriba, Volney, West Monroe, 2 Williamstown, and the cities of Fulton and Oswego. 3
- 121. One hundred twenty-first district. In the county of Oneida the towns of Augusta, Bridgewater, Marshall, Sangerfield, Vernon, and the 5 city of Sherrill; in the county of Otsego the towns of Burlington, Edme-6 ston, Exeter, Hartwick, Laurens, Milford, New Lisbon, Oneonta, Otego, 7 Otsego, Pittsfield, Plainfield, Richfield and the city of Oneonta; and 8 the county of Madison. 9
  - 122. One hundred twenty-second district. In the county of Broome, the towns of Barker, Binghamton, Chenango, Colesville, Conklin, Dickinson, Fenton, Kirkwood, Lisle, Nanticoke, Sanford, Triangle and Windsor; in the county of Chenango, the city of Norwich and the towns of Afton, Bainbridge, Coventry, German, Greene, Guilford, New Berlin, North Norwich, Norwich, Oxford, Preston and Smithville; in the county of Delaware, the towns of Colchester, Deposit, Franklin, Hancock, Masonville, Sidney, Tompkins and Walton; in the county of Otsego, the towns of Butternuts, Morris, and Unadilla.
- 123. One hundred twenty-third district. In the county of Broome, the 19 towns of Union, Vestal and the city of Binghamton. 20
  - 124. One hundred twenty-fourth district. In the county of Broome the town of Maine; in the county of Chemung, the towns of Ashland, Baldwin, Big Flats, Chemung, Elmira, Horseheads, Southport and the city of Elmira; and the county of Tioga.
  - 125. One hundred twenty-fifth district. The county of Tompkins; in the county of Cortland, the towns of Cortlandville, Harford, Lapeer, Virgil, and the city of Cortland.
- 27 126. One hundred twenty-sixth district. In the county of Cayuga, the 28 towns of Fleming, Genoa, Ledyard, Locke, Moravia, Niles, Owasco, Scipio, 29 Sempronius, Springport, Summerhill, Throop, and Venice and the city of 30 Auburn; in the county of Chenango, the towns of Columbus, Lincklaen, 31 McDonough, Otselic, Pharsalia, Pitcher, Plymouth, Sherburne and Smyrna; 32 in the county of Cortland, the towns of Cincinnatus, Cuyler, Freetown, 33 Homer, Marathon, Preble, Scott, Solon, Taylor, Truxton, and Willet; in 34 the county of Onondaga, the towns of Camillus, Elbridge, LaFayette, 35 Marcellus, Otisco, Skaneateles, and Spafford. 36
  - 127. One hundred twenty-seventh district. In the county of Onondaga, the towns of Clay, Cicero, Fabius, Manlius, Pompey and Tully.
- 38 128. One hundred twenty-eighth district. In the county of Onondaga, 39 the entirety of the towns of Dewitt, Onondaga and Salina and the Ononda-40 ga Indian Reservation, and that part of the city of Syracuse bounded by 41 a line as described as follows: Beginning at the point where the Syra-42 cuse City/Dewitt Town line, meets the intersection of Nottingham Road 43 and Spaid Avenue, thence northerly along said road to Cumberland Place, 44 thence northwesterly along said place to Meadowbrook Drive, thence 45 southwesterly along said drive to Westmoreland Avenue, thence southerly 46 along said avenue to Broad Street, thence westerly along said street to 47 Meadowbrook Drive, thence northeasterly along said drive to Miles 48 Avenue, thence northwesterly along said avenue to Meadowbrook Drive, 49 thence southwesterly along said drive to Broad Street, thence westerly 50 along said street to Kensington Place, thence northerly along said place 51 to Kensington Road, thence northeasterly along said road to Westminster 52 Avenue, thence northwesterly along said avenue to Maryland Street, 53 thence northerly along said street to Euclid Avenue, thence easterly 54 along said avenue to Westcott Street, thence northerly along said street 55 to Clarendon Street, thence westerly along said street to Greenwood



Place, thence northerly along said place Judson Street, thence from a line extended easterly from a point on the Thornden Park Line to \_ Judson Street, thence westerly along said Line extended to said Line, thence northwesterly along said line to Thornden Park Place, thence northwest terly from said line along the woods edge to Thornden Park Place, thence northeasterly along said place to South Beech Street, thence northwes-6 terly along said street to East Genesee Street, thence westerly along 7 said street to Pine Street, thence northerly along said street to 8 Ashworth Place, thence westerly along said place to University Avenue, 9 thence southerly along said avenue to East Genesee Street, thence 10 westerly along said street to Irving Avenue, thence southerly along said 11 avenue to Madison Street, thence westerly along said street to Inter-12 state 81, thence southerly along said interstate to Monroe Street, 13 thence easterly along said street to Renwick Avenue, thence southwesterly along said avenue to East Taylor Street, thence westerly along said 15 street to South McBride Street, thence southerly along said street to 17 Van Buren Street, thence easterly along said street to a line extended westerly from Interstate Route 81 to Van Buren Street thence easterly 18 along said line to said interstate, thence southerly along said inter-19 state to southbound exit 17 ramp, thence southerly along said ramp to 20 South State Street, thence southerly along said street to Interstate 21 Route 81, thence southerly along said interstate to Hobart Avenue, 22 thence westerly along said avenue to South Salina Street, thence south-23 24 erly along said street to Bennington Drive, thence easterly along said drive to Menlo Drive, thence southerly along said drive to Filmore 25 Avenue, thence westerly along said avenue to South Salina Street, thence 26 southwesterly along said street to East Florence Avenue, thence easterly 27 28 along said avenue to Stevens Avenue, thence southeasterly along said avenue to East Glen Avenue, thence easterly along said avenue to North 29 30 Monticello Drive, thence southerly along said drive to Orlando Avenue, 31 thence westerly along said avenue to Seneca Drive, thence southerly along said drive to West Seneca Turnpike, thence westerly along said 32 33 turnpike to South Salina Street, thence northerly along said street to 34 Minerva Street, thence westerly along said street to Ferndale Drive, 35 thence southerly along said drive to Floral Parkway, thence westerly along said parkway to Midland Avenue, thence southerly along said avenue 36 to West Seneca Turnpike, Thence westerly along said turnpike to Valley 37 Drive, thence northerly along said drive to Griffin Street, thence 38 39 westerly along said street to the St. Agnes Cemetary line, thence 40 northwesterly along said line to South Avenue, thence southwesterly 41 along said avenue to Lynch Avenue, thence westerly along said avenue to 42 Edgewood Avenue, thence northerly along said avenue to Elmwood Avenue, 43 thence northeasterly along said avenue to Craddock Street, thence 44 northeasterly along said street to Glenwood Avenue, thence northwesterly 45 along said avenue to Summit Avenue, thence northerly along said avenue 46 to Ruskin Avenue, thence westerly along said avenue to Clairmonte 47 Avenue, thence northerly along said avenue to Bellevue Avenue, thence 48 westerly along said avenue to Roberts Avenue, thence southerly along 49 said avenue to Will Avenue, thence westerly along said avenue to Page 50 Avenue, thence northwesterly along said avenue to Grant Avenue, thence 51 westerly along said avenue to Duane Street, thence northerly along said street to Bellevue Avenue, thence easterly along said avenue to Arthur 52 53 Street, thence northerly\_along said street to West Onondaga Street, thence, westerly along said street to Lydell Street, thence northerly 54 55 along said street to Grand Avenue, thence easterly along said avenue to Herriman Street, thence southerly along said street to Fitch Street, 56



thence easterly along said street to Cadwell Street, thence northerly along said street Grand Avenue, thence northeasterly along said avenue to Delaware Street, thence northwesterly along said street to the inter-3 section of Amy Street and Delaware Street, thence to a line extended southwesterly from a point on a Seymour Street to said intersection, thence northwesterly along said line to Seymour Street, thence easterly 6 along said street to South Geddes Street, thence northeasterly along 7 said street to West Fayette Street, thence northeasterly along said 8 street to Seneca Street, thence southeasterly along said street to Otis-9 co Street, thence northeasterly along said street to Oswego Street, 10 thence northwesterly along said street to Marcellus Street, thence 11 northeasterly along said street to Niagara Street, thence southeasterly 12 along said street to Otisco Street, thence northeasterly along said 13 street to Wyoming Street, thence southeasterly along said street to 14 Gifford Street, thence westerly along said street to Niagara Street, 15 thence southerly along said street to Shonnard Street, thence easterly 16 along said street to South West Street, thence northerly along said 17 street to Seymour Street, thence easterly along said street to West 18 Onondaga Street, thence southwesterly along said street to Midland 19 Avenue, thence southeasterly along said street to Temple Street, thence 20 to a line extended southwesterly from the intersection of Temple Street 21 and South Clinton Street to the dead end of Temple Street, thence 22 northeasterly along said line extended to said intersection, thence 23 northeasterly along said Temple Street to South Salina Street, thence 24 northwesterly along said street to South Warren Street, thence northerly 25 along said street to Harrison Street, thence easterly along said street 26 to Montgomery Street, thence northerly along said street to East Ononda-27 ga Street, thence northeasterly along said street to South State Street, thence northerly along said street to East Fayette Street, thence east-29 erly along said street to Forman Avenue, thence northerly along said avenue to East Water Street, thence westerly along said street to Almond 31 Street, thence northerly along said street to the northerly most lane going westbound along Interstate 690, thence easterly along said inter-33 state to where said interstate crosses over North Crouse Avenue, thence from a line extended northerly from the midpoint of the eastbound lane 35 of Interstate 690, thence southerly along said line extended to said 36 interstate, thence easterly along said interstate to Teall Avenue, 37 thence southerly along said avenue to Erie Boulevard East, thence northeasterly along said boulevard to a line extended southwesterly from 39 Kidd Avenue where said boulevard meets a parking lot to 1990 New York 5, 40 thence northeasterly along said line extended to the terminus of Kidd 41 Avenue, thence northeasterly along said avenue to Peat Street, thence 42 northerly along said street to Canal Street Extension, thence easterly 43 along said street to South Midler Avenue, thence southerly along said 44 avenue to Erie Boulevard East, thence easterly along said boulevard to 45 Lime Street, thence southerly along said street to Polk Street, thence 46 easterly along said street to Smith Street, thence northerly along said 47 street to Erie Boulevard East, thence easterly along said boulevard to 48 Headson Drive, thence southeasterly along said drive to the intersection 49 of Headson Drive and the Dewitt Town/Syracuse city border, thence south-50 easterly along the Dewitt Town/Syracuse City border to its intersection 51 with Nottingham Road and Spaid Avenue, the point of beginning. 52 129. One hundred twenty-ninth district. In the county of Onondaga, the 53 towns of Geddes and Van Buren, and that part of the city of Syracuse 54 bounded by a line described as follows: Beginning at the intersection of 55 Thompson Road and Headson Drive, thence westerly along said drive to



Smith Street, thence southerly along said street to Polk Street, thence westerly along said street to Lime Street, thence northerly along said street to Erie Boulevard East, thence westerly along said boulevard to 3 Seeley Road, thence northerly along said road to Canal Street Extension, thence westerly on said extension to Peat Street, thence southerly along said street to Kidd Avenue, thence southwesterly along said avenue to a 6 line extending northeasterly from a point on Erie Boulevard halfway 7 between Teall Avenue and Peat Street, thence southwesterly along said line extended from Erie Boulevard, thence along said boulevard to Teall 9 Avenue, thence northerly along said avenue to Interstate 690, thence 10 westerly along said interstate to North Crouse Avenue, thence northerly 11 along said avenue to Burnet Avenue, thence westerly along said avenue to 12 Almond Street, thence southerly along said street to East Fayette 13 Street, thence westerly along said street to South State Street, thence 14 southerly along said street to East Onondaga Street, thence southwester-15 ly along said street to Montgomery Street, thence southerly along said 16 street to Harrison Street, thence westerly along said street to South 17 Warren street, thence southerly along said street to South Salina 18 Street, thence southeasterly along said street to Temple Street, thence southwesterly along said street to a line extending northeasterly from 20 Temple Street, thence southwesterly along said line extended to Temple 21 Street, thence southwesterly along said street to a line extending 22 northeasterly from Temple Street, thence southwesterly along said line 23 extended to Temple Street, thence southwesterly along said street to 24 Midland Avenue, thence northwesterly along said avenue to West Onondaga 25 Street, thence northeasterly along said street to Seymour Street, thence 26 westerly along said street to South West Street, thence southerly along 27 said street to Shonnard Street, thence westerly along said street to 28 Niagara Street, thence northerly along said street to Gifford Street, 29 thence easterly along said street to Wyoming Street, thence northwester-30 ly along said street to Otisco Street, thence southwesterly along said 31 street to Niagara Street, thence northwesterly along said street to 32 Marcellus Street, thence southwesterly along said street to Oswego 33 Street, thence southeasterly along said street to Otisco Street, thence southwesterly along said street to Seneca Street, thence northwesterly 35 along said street to West Fayette Street, thence southwesterly along 36 said street to South Geddes Street, thence southwesterly along said 37 street to Seymour Street, thence westerly along said street to a line 38 extending northeasterly from the intersection of Amy Street and Delaware 39 Street to a point on Seymour Street halfway between south Wilbur Avenue 40 and Amy Street, thence southwesterly along said line extended from the 41 intersection of Amy Street and Delaware Street, thence southeasterly 42 along said street to Grand Avenue, thence southwesterly along said 43 avenue to Cadwell Street, thence southerly along said street to Fitch 44 Street, thence westerly along said street to Herriman Street, thence 45 northerly along said street to Grand Avenue, thence westerly along said 46 avenue to Lydell Street, thence southerly along said street to West 47 Onondaga Street, thence easterly along said street to Arthur Street, 48 thence southerly along said street to Bellevue Avenue, thence westerly 49 along said avenue to Duane Street, thence southerly along said street to 50 Grant Avenue, thence easterly along said avenue to Page Avenue, thence 51 easterly along said avenue to Roberts Avenue, thence northerly along said avenue to Bellevue Avenue, thence easterly along said avenue to 53 Clairmonte Avenue, thence southerly along said avenue to Ruskin Avenue, 54 thence easterly along said avenue to Summit Avenue, thence southerly 55 along said avenue to Glenwood Avenue, thence southeasterly along said 56



avenue to Craddock Street, thence southerly along said street to Elmwood Avenue, thence southwesterly along said avenue to Edgewood Avenue, 2 thence southerly along said avenue to Lynch Avenue, thence easterly along said avenue to South Avenue, thence northeasterly along said avenue to the St. Agnes Cemetery property line, thence southeasterly 5 along said property line to Griffin Street, thence easterly along said street to Valley Drive, thence southerly along said drive to the West 7 Seneca Turnpike, thence easterly along said turnpike to Midland Avenue, 8 thence northerly along said avenue to Floral Parkway, thence easterly 9 along said parkway to Ferndale Drive, thence northerly along said drive 10 to a line extended westerly from Minerva Street, thence easterly along 11 said line extended to said street, thence easterly along said street to 12 South Salina Street, thence southerly along said street to East Seneca 13 Turnpike, thence easterly along said turnpike to Seneca Drive, thence northerly along said drive to Orlando Avenue, thence easterly along said 15 avenue to North Monticello Drive, thence northerly along said drive to 16 East Glen Avenue, thence westerly along said avenue to Stevens Avenue, 17 thence northerly along said avenue to East Florence Avenue, thence 18 westerly along said avenue to South Salina Street, thence northerly 19 along said street to Filmore Avenue, thence easterly along said avenue 20 to Menlo Drive, thence northerly along said drive to Bennington Drive, 21 thence westerly along said drive to South Salina Street, thence norther-22 ly along said street to Hobart Avenue, thence easterly along said avenue 23 to a line extended westerly from Interstate Route 81, thence easterly 24 along said line extended from said Interstate, thence northerly along said interstate to South State Street, thence northerly along said 26 street to the intersection of McClure Avenue and the Interstate 81 exit 27 17 off ramp, thence northerly along said ramp to Interstate Route 81, 28 thence northerly along said interstate to a line extended southeasterly from Van Buren Street, thence northwesterly along said line extended to 30 said street, thence westerly along said street to South McBride Street, thence northerly along said street to East Taylor street, thence easter-32 ly along said street to Renwick Avenue, thence northeasterly along said avenue to Monroe Street, thence westerly along said street to Interstate 34 Route 81, thence northerly along said interstate to Madison Street, 35 thence easterly along said street to Irving Avenue, thence northerly 36 along said avenue to East Genesee Street, thence easterly along said 37 street to University Avenue, thence northerly along said avenue to 38 Ashworth Place, thence easterly along said place to Pine Street, thence 39 southerly along said street to East Genesee Street, thence easterly along said street to South Beech Street, thence southerly along said 41 street to a line extended northeasterly from the intersection of Thorn-42 den Park Place and Glenwood Place, thence westerly along said line 43 extended to Thornden Park line, thence southeasterly along said line to 44 a line extended westerly from the intersection of Judson Street and 45 Greenwood Place, thence easterly along said line to said place, thence 46 southerly along said place to Clarendon Street, thence easterly along 47 said street to Westcott Street, thence southerly along said street to 48 Euclid Avenue, thence westerly along said avenue to Maryland Avenue, 49 thence southerly along said avenue to Westminster Avenue, thence south-50 easterly along said avenue to Kensington Road, thence southwesterly along said road to Kensington Place, thence southerly along said place 52 to Broad Street, thence easterly along said street to Meadowbrook Drive, 53 thence northerly along said drive to Miles Avenue, thence easterly along 54 said avenue to Meadowbrook Drive, thence southerly along said drive to 55 Broad Street, thence easterly along said street to Westmoreland Avenue,



thence northerly along said avenue to Meadowbrook Drive, thence northeasterly along said drive to Cumberland Place, thence southerly along said place to Nottingham Road, thence southerly along said road to the Dewitt/Syracuse city/town border to the Onondaga/Syracuse city/town 4 border to the Geddes/Syracuse city/town border, thence along said border to the Salina/Syracuse city/town border, thence along said border to the Dewitt/Syracuse town/city border, thence along said border to the intersection of Thompson Road and Headson Drive, the point of beginning.

5

6

7

9

10

11

12

13

14

15

16

17

18

19

20

21

22

23

24

25

26

27

28

29

30

31

32

33

34

36

37

38

39

40

41

42

45

46

47

48

49

50

51

52

53

54

55

56

130. One hundred thirtieth district. In the county of Cayuga the towns of Aurelius, Brutus, Cato, Conquest, Ira, Mentz, Montezuma, Sennett, Sterling and Victory; in the county of Oswego the towns of Hannibal, Minetto and Oswego; and the county of Wayne.

131. One hundred thirty-first district. The County of Ontario; and in the County of Seneca, the towns Fayette, Junius, Seneca Falls, Tyre, Varick, and Waterloo. And furthermore, that part of the city of Geneva in the County of Seneca.

132. One hundred thirty-second district. In the county of Chemung, the towns of Caitlin, Erin, Van Etten and Veteran; the county of Schuyler; in the County of Seneca, the towns of Covert, Lodi, Ovid, Romulus; in the county of Steuben, the towns of Addison, Avoca, Bath, Bradford, Cameron, Campbell, Canisteo, Caton, Corning, Erwin, Fremont, Hartsville, Hornby, Howard, Lindley, Pulteney, Rathbone, Thurston, Tuscarora, Urbana, Wayne, Wheeler, Woodhull, and the city of Corning; and the county of Yates.

133. One hundred thirty-third district. In the county of Livingston, the towns of Avon, Caledonia, Conesus, Geneseo, Groveland, Leicester, Lima, Livonia, Mount Morris, North Dansville, Nunda, Ossian, Portage, Sparta, Springwater, West Sparta, and York; in the county of Monroe, the towns of Mendon, Pittsford, Rush, and Wheatland; in the county of Steuben, the towns of Cohocton, Dansville, Hornellsville, Prattsburgh, Wayland, and the city of Hornell.

134. One hundred thirty-fourth district. In the county of Monroe, the towns of Greece, Ogden, Parma, and that portion of Lake Ontario bounded by a line described as follows: Beginning at the point where the Parma-Greece town line meets Lake Ontario and a line extended southerly from the United States-Canada border to said intersection, thence northerly along said line extended to the United States-Canada border, thence easterly along said border to a line extended northerly from where the Rochester-Irondequoit city line meets Lake Ontario to the United States-Canada border, thence southerly along said line extended to said intersection, thence northwesterly along the shore of Lake Ontario to the Parma-Greece town line, the point of the beginning.

135. One hundred thirty-fifth district. In the county of Monroe, the 43 towns of East Rochester, Penfield, Perrinton and Webster. 44

136. One hundred thirty-sixth district. In the county of Monroe, the towns of Brighton, and Irondequoit and the part of the city of Rochester bounded by a line described as follows: Beginning at a point where the town of Brighton, town of Irondequoit and the city of Rochester meet, thence southwesterly along the Rochester/Brighton city/town line to Mayflower Drive, thence northeasterly along said drive to Highland Avenue, thence easterly along said avenue to Cobbs Hill Drive, thence northeasterly along said drive to Hillside Avenue, thence easterly along said avenue to South Winton Road, thence northeasterly along said road to Blossom Road, thence westerly along said road to Marion Street, thence northeasterly along said street to Atlantic Avenue, thence westerly along said avenue to Akron Street, thence northeasterly along



said street to Main Street East, thence northeasterly along said street 1 to Luella Street, thence northeasterly along said street to Merchants Road, thence northwesterly along said road to Fairfax Road, thence northeasterly along said road to the city of Rochester/Irondequoit town line, thence easterly along said line to a point where the town of Brighton, town of Irondequiot and the city of Rochester meet, the point of beginning. Furthermore the part of the city of Rochester: Beginning 7 at a point where Merchants Road meets Melville Street, thence westerly 8 along said street to Culver Road, thence northerly along said road to 9 Vermont Street, thence westerly along said street to McKinster Street, 10 thence northerly along said street to Ferris Street, thence easterly 11 along said street to Varden Street, thence northerly along said street 12 to Bay Street, thence westerly along said street to Longview Terrace, 13 thence northerly along said terrace to Clifford Avenue, thence easterly 14 along said avenue to Woodman Park, thence northerly along said park to 15 easterly along said road to Seymour Road, thence 16 Rochester/Irondequoit city/town line, thence southerly along 17 city/town line to where Melville Street meets Merchants Road, the point 18 of beginning; the part of the city of Rochester: beginning at a point 19 where the northern portion of Charwood Circle meets the 20 Rochester/Irondequoit city/town line, thence northeasterly along said 21 city/town line to the Irondequoit Bay, the Rochester city line, thence 22 northerly across Densmore Creek and westerly along said city line to the 23 Rochester/Irondequoit city/town line at a point between Costich Road and 24 Charwood Circle, thence southerly, across Densmore Creek to the northern 25 portion of Charwood Circle, the point and place of beginning; further-26 more, the part of the city of Rochester: Beginning at a point where 27 Bursen Street intersects with the Rochester/Irondequoit city/town line, 28 thence northerly along said city/town line to Durand Eastman Park, 29 thence southerly along said city/town line to a point where a line 30 extended from Bursen Street meets the Rochester/Irondequoit city/town 31 line, thence easterly along said city/town line to Bursen Street, the point and place of beginning; furthermore, the part of the city of 33 Rochester: Beginning at a point where Portland Avenue meets the 34 Rochester/Irondequoit city/town line, thence northwesterly along Roches-35 ter Hospital Drive to New York 104 Service Road, thence southwesterly 36 along said service road to Carter Street, thence northerly along said 37 street to Keeler Street Expressway, thence westerly along said express-38 way to Ridge Road West, thence northwesterly along said road to Bridge 39 View Drive, thence southwesterly along said drive to Gorsline Street, 40 thence westerly along said street to Lake Avenue, thence southwesterly 41 along said avenue to Lexington Avenue, thence westerly along said avenue 42 to Dewey Avenue, thence northerly along said avenue to Driving Park 43 Avenue, thence westerly along said avenue to Finch Street, thence south-44 erly along said street to Glenwood Avenue, thence westerly along said 45 avenue to Linnet Street, thence southeasterly along said street to a 46 line extend northwesterly from Santee Street to Linnet Street, thence 47 southeasterly along said line extended to Santee Street, thence westerly 48 along said street to Kestrel Street, thence southerly along said street 49 to Emerson Street, thence easterly along said street to Santee Street, 50 thence southerly along said street to a line extended easterly from 51 Curlew Street midway between Emerson Street and Curtis Street, thence 52 westerly along said line extended to Curlew Street, thence southerly 53 along said street to Villa Street, thence easterly along said street to Dix Street, thence southerly along said street to Otis Street, thence 55 easterly along said street to Warner Street, thence southerly along said



street to Lyell Avenue, thence westerly along said avenue to Wetmore Park, thence northerly along said park to a line extended southerly from CSX railroad tracks to said park, thence northerly along said line 3 extended to said railroad tracks, thence northwesterly along said rail road to Mt. Reed Boulevard, thence southerly along said boulevard to 5 Lyell Avenue, thence westerly along said avenue to the Rochester city 6 line, thence northeasterly along said line to where the Lake Ontario 7 border meets said city line, thence southeasterly along Lake Ontario 8 border to the Rochester/Irondequoit city/town line, thence southeasterly 9 along said line to a point where Portland Avenue meets the 10 Rochester/Irondequoit city/town line, the point and place of beginning. 11 137. One hundred thirty-seventh district. In the county of Monroe, the 12 town of Gates, and that part of the city of Rochester bounded by a line 13 described as follows: Beginning at a point where St. Paul Street meets 14 Norton Street, thence easterly along Norton Street to Mitchell Street, 15 thence southerly along said street to Dickinson Street, thence easterly 16 along said street to Portland Avenue, thence southwesterly along said 17 avenue to Sylvester Street, thence easterly along said street to Midland 18 Avenue, thence southerly along said avenue to Corwin Avenue, thence 19 easterly along said avenue to Goodman Street North, thence southerly 20 along said street to Gray Street, thence easterly along said street to 21 Travers Circle, thence northeasterly along said circle to Waring Road, 22 thence southeasterly along said road to Northland Avenue, thence south-23 westerly along said avenue to Goodman Street North, thence southerly 24 along said street to Clifford Avenue, thence easterly along said avenue 25 to Alford Street, thence southwesterly along said street to Rocket 26 Street, thence easterly along said street to Salisbury Street, thence 27 southerly along said street to Bay Street, thence westerly along said 28 street to Iroquois Street, thence southerly along said street to Park-29 side Avenue, thence westerly along said avenue to Alexis Street, thence 30 southerly along said street to Rosewood Terrace, thence westerly along 31 said terrace to Denver Street, thence southerly along said street to 32 Hazelwood Terrace, thence easterly along said terrace to Greeley Street, 33 thence southerly along said street to Grand Avenue, thence easterly 34 along said avenue to Culver Road, thence southwesterly along said road 35 to Garson Avenue, thence easterly along said avenue to Clark Street, 36 thence southerly along said street to a point on a line extended north-37 erly from a point on Cedarwood Terrace to the terminus of Clark Street, 38 thence southerly along said line extended to Cedarwood Terrace, thence 39 southeasterly along said terrace to Berry Street, thence southwesterly 40 along said street to Main Street East, thence westerly along said street 41 to Ohio Street, thence southwesterly along said street to Atlantic 42 Avenue, thence southwesterly along said avenue to University Avenue, 43 thence northwesterly along said avenue to North Union Street, thence 44 northeasterly along said street to Main Street West, thence southwester-45 ly along said street to Innerloop Expressway, thence southwesterly along .46 said expressway to I490, thence southeasterly along said interstate to 47 Alexander Street, thence westerly along said street to South Avenue, 48 thence southeasterly along said avenue to Averill Avenue, thence wester-49 ly along said avenue to Ashland Street, thence southerly along said 50 street to Gregory Street, thence westerly along said street to Poplar 51 Street, thence southerly along said street to Linden Street, thence 52 westerly along said street to Mount Hope Avenue, thence southerly along 53 said avenue to McLean Street, thence westerly along said street to 54 Wilson Boulevard, thence southwesterly along said boulevard to Intercam-55 pus Road, thence southwesterly along said road to Elmwood Avenue, thence



S. 6696 140

22

23

24

25

26

27

28

29

30

31

33

34

35

37

38

39

40

41

42

43

44

46

47

48

49

50

51

52

53

55

56

northwesterly along said avenue to the Genesee River, thence southwes-1 terly along said river to the Rochester City line, thence northwesterly 2 along said line to Lyell Avenue, thence easterly along said avenue to 3 Mount Read Boulevard, thence northerly along said boulevard to CSX Railroad, thence southeasterly to Wetmore Park, thence southerly along said 5 park to Lyell Avenue, thence easterly along said avenue to Amber Place, 6 thence southerly along said place to a line extending northerly from the 7 railroad tracks, thence southerly along said line extended to the rail-8 road tracks, thence westerly along said tracks to railroad tracks, 9 thence southeasterly along said tracks to Smith Street, thence 10 northeasterly along said street to Lake Avenue, thence northwesterly 11 along said avenue to White Street, thence northeasterly along said 12 street to Cliff Street, thence northwesterly along said street to Spenc-13 er Street, thence northeasterly along said street to its terminus and 14 the point where it meets a line extended westerly from the Genesee 15 River, thence easterly along said line to the Genesee River, thence 16 northerly along said river to a point where St. Paul Street intersects 17 with Brewer Street, thence northerly along St. Paul Street to the point 18 where it intersects Norton Street, the point of beginning; furthermore 19 that area known as the Monroe County Airport circumscribed by city 20 limits noncontiquous to those aforementioned. 21

138. One hundred thirty-eighth district. In the county of Monroe, the towns of Chili and Henrietta; that part of the city of Rochester bounded by a line described as follows: Beginning at a point where Culver Road intersects the Rochester City/ Irondequoit Town Line, thence southerly along said town line to Sharwood Circle, thence easterly along said circle back to the Rochester City/Irondequoit Town Line, thence southerly along said town line to Seymour Road, thence westerly along said road to Woodman Park, thence southerly along said park to Clifford Avenue, thence westerly along said avenue to Long View Terrace, thence southwesterly along said terrace to Bay Street, thence easterly along said street to Varden Street, thence southerly along said street to Ferris Street, thence westerly along said street to McKinster Street, thence southerly, along said street to Vermont Street, thence easterly along said street to Culver Road, thence southwesterly along said road to Melville Street, thence southeasterly along said street to Fairfax Road, thence southwesterly along said road to Merchants Road, thence southeasterly along said road to Luella Street, thence southwesterly along said street to East Main Street, thence southwesterly along said street to Akron Street, thence southerly along said street to Atlantic Avenue, thence easterly along said avenue to Marion Street, thence southwesterly along said street to Blossom Road, thence easterly along said road to South Winton Road, thence southwesterly along said road to Hillside Avenue, thence westerly along said avenue to Cobbs Hill Drive, thence southerly along said drive to Highland Avenue, thence westerly along said avenue to Mayflower Drive, thence southerly along said drive to the Rochester city/Brighton town line, thence westerly along said line, thence southwesterly along said line to the eastern shoreline of the Genesee River, thence northeasterly along said shoreline to Elmwood Avenue, thence southeasterly along said avenue to Intercampus Road, thence northeasterly along said road to Joseph C. Wilson Boulevard, thence northeasterly along said boulevard to McLean Street, thence easterly along said street to Mount Hope Avenue, thence northerly along said avenue to Linden Street, thence easterly along said street to Poplar Street, thence northerly along said street to Gregory Street, thence easterly along said street to Ashland Street, thence northerly along



said street to Averill Avenue, thence easterly along said avenue to South Avenue, thence northerly along said avenue to Alexander Street, 2 thence easterly along said street to Interstate 490, thence northwester-3 ly along said interstate to the Clinton Avenue exit, thence northwester-4 ly along said exit to South Clinton Avenue, thence southerly along said avenue to Interstate 490, thence northwesterly along said interstate to 6 the Inner Loop, thence northwesterly along said Loop to East Main 7 Street, thence northeasterly along said street to North Union Street, 8 thence southwesterly along said street to University Avenue, thence 9 southeasterly along said avenue to Atlantic Avenue, thence easterly 10 along said avenue to Ohio Street, thence northeasterly along said street 11 to East Main Street, thence easterly along said street to Berry Street, 12 thence northerly along said street to Cedarwood Terrace, thence westerly 13 along said terrace to a point extended southerly from the terminus of 14 15 Clark Street, thence northerly along line extended to Clark Street, thence northerly along said street to Garson Avenue, thence westerly 16 along said avenue to Culver Road, thence northerly along said road to 17 Grand Avenue, thence westerly along said avenue to Greeley Street, 18 thence northerly along said street to Hazelwood Terrace, thence westerly 19 along said terrace to Denver Street, thence northerly along said street 20 to Rosewood Terrace, thence easterly along said terrace to Alexis 21 Street, thence northerly along said street to Park Side Avenue, thence 22 easterly along said avenue to Iroquois Street, thence northerly along 23 said street to Bay Street, thence easterly along said street to Salis-24 bury Street, thence northerly along said street to Rocket Street, thence 25 westerly along said street to Alford Street, thence northeasterly along 26 said street to Clifford Avenue, thence westerly along said avenue to 27 North Goodman Street, thence northerly along said street to Northland 28 Avenue, thence easterly along said avenue to Waring Road, thence 29 30 northwesterly along said road to Traver Circle, thence southwesterly along said circle to Gray Street, thence westerly along said street to 31 North Goodman Street, thence northerly along said street to Corwin 32 Avenue, thence westerly along said avenue to Midland Avenue, thence 33 northerly along said avenue to Sylvester Street, thence westerly along 34 said street to Portland Avenue, thence northerly along said avenue to Dickinson Street, thence westerly along said street to Mitchell Street, 36 thence northerly along said street to Norton Street, thence westerly 37 along said street to Saint Paul Street, thence southwesterly along said 38 39 street to Brewer Street, thence southwesterly along said street to a 40 point along the shoreline to a line extended northwesterly along the shoreline from Spencer Street, thence southeasterly along said line to 41 Spencer Street, thence southwesterly along said street to Cliff Street, 42 43 thence southerly along said street to White Street, thence southwesterly 44 along said street to Lake Avenue, thence southeasterly along said avenue 45 to Smith Street, thence southwesterly along said street to a line extended southeasterly from Conrail Railroad, thence northwesterly along 46 said line to Conrail Railroad, thence easterly along said railroad to a 47 line extended southerly from Amber Place, thence northerly along said 48 49 line to Amber Place, thence northeasterly along said place to Lyell Avenue, thence westerly along said avenue to Warner Street, thence 50 northerly along said street to Otis Street, thence westerly along said 51 street to Dix Street, thence northerly along said street to Villa 52 Street, thence westerly along said street to Curlew Street, thence northerly along said street to a line extended to Santee Street in 54 between Curtis Street and Emerson Street, thence northerly along Santee 55 Street to Emerson Street, thence westerly along said street to Kestrel 56



18

19

Street, thence northerly along said street to a point at the end of said street to a line extended northeasterly to a point at the beginning of Linnet Street to Glenwood Avenue, thence easterly along said street to Finch Street, thence northerly along said street to Driving Park Avenue, thence easterly along said avenue to Dewey Avenue, thence southerly along said avenue to Lexington Avenue, thence easterly along said avenue 6 to Lake Avenue, thence northeasterly along said avenue to Gorsline 7 Street, thence northeasterly along said street to Bridge View Drive, thence southeasterly along said drive to Clinton Avenue North, thence 9 northeasterly along said avenue to New York Service Road 104, thence 10 northeasterly along said road to Carter Street, thence south along said 11 street to New York Service Road 104, thence southeasterly along said road to a line extended to Rochester General Hospital Drive, thence 13 southwesterly along said drive to a point where said drive intersects 14 with the Rochester/Irondequoit city/town line, thence southeasterly 15 along said city/town line to Culver Road, the point of beginning. 16

139. One hundred thirty-ninth district. The county of Genesee; in the county of Monroe the towns of Clarkson, Hamlin, Riga, and Sweden; in the county of Orleans the towns of Albion, Barre, Carlton, Claredon, Gaines, Kendall, Murray, Ridgeway, and Yates.

20 140. One hundred fortieth district. In the county of Erie, the town of 21 Tonawanda and the portion of the city of Buffalo beginning at the inter-22 section of the Tonawanda/Buffalo town/city line at Delaware Avenue, 23 thence southerly along said avenue to Villa Avenue, thence easterly 24 along said avenue to Markham Place, thence southerly along said place to 25 Sanders Road, thence westerly along said road to Delaware Avenue, thence 26 southerly along said avenue to Hertel Avenue, thence westerly along said 27 avenue to Page Street, thence northerly along said street to Holmes 28 Street, thence westerly along said street to a line extended easterly from Jasper Parish Drive, thence westerly along said extended line to 30 Jasper Parish Drive, thence westerly along said drive to Laforce Place, 31 thence southerly along said place to Hertel Avenue, thence southwesterly 32 along said avenue to Deer Street, thence northerly along said street to 33 Gladstone. Avenue, thence westerly along said avenue to Foundry Street, 34 thence southerly along said street to Hertel Avenue, thence southwester-35 ly along said avenue to Penn Central Railroad Tracks, thence to a point 36 where a line extending northwesterly from Tonawanda Street, thence 37 southeasterly along said line to Tonawanda Street, thence southerly 38 along said street to Scajaquada Creek, thence southwesterly along said 39 creek to Interstate Highway I-190, thence northwesterly along said high-40 way to Erie-Lackawanna Railroad tracks, thence southwesterly along said 41 railroad to western shore of Squaw Island Park, thence northerly along said shore to United States/Canada border, thence northwesterly along 43 said border to Tonawanda/Buffalo town/city line, thence easterly along 44 said line, to the Tonawanda/Buffalo town/city line at Delaware Ave, the 45 point and place of beginning; furthermore, in the county of Niagara, the 46 part of the city of North Tonawanda and the city of Tonawanda; that part 47 of the city of North Tonawanda, beginning at the intersection of the 48 Penn Central Railroad and North Tonawanda city/Wheatfield town line, 49 thence southeasterly along said line to Erie/Niagara county line, thence 50 westerly along said line to Grand Island town/North Tonawanda city line, thence northerly along said line to a line extending easterly from the 52 Tonawanda Island shoreline, thence westerly along said line to Tonawanda Island shoreline, thence westerly along said shoreline to a line extend-54 ing westerly from Archer Street, thence easterly along said line to 55 Archer Street, thence northerly along said street to Bridge Street,



thence easterly along said street to Michigan Avenue, thence northerly 1 along said avenue to Taylor Drive, thence easterly along said drive to 2 Thompson Street, thence northwesterly along said street to River Road, 3 thence northeasterly along said road to Robinson Street, thence easterly 4 along said street to Penn Central Railroad, thence northerly along said 5 railroad to Niagara Bridge, thence easterly along said bridge to Erie-6 Lackawanna Railroad, thence northerly along said railroad to a line 7 extending westerly from Penn Central Railroad, thence easterly along 8 said line to Penn Central Railroad, thence northerly along said railroad 9 to Fredericka Street, thence easterly along said street to Erie-Lacka-10 wanna Railroad, thence northwesterly along said railroad to Felton 11 Street, thence northeasterly along said street to Henry Street, thence 12 southeasterly along said street to Fredericka Street, thence northeast-13 erly along said street to Oliver Street, thence southeasterly along said 14 street to Linwood Avenue, thence northeasterly along said avenue to 15 Payne Avenue, thence southeasterly along said avenue to Greenwood 16 Circle, thence easterly along said circle to Payne Avenue, thence south-17 erly along said avenue to Meadow Drive, thence easterly along said drive 18 to Bowen Drive, thence northerly along said drive to Bowen Drive West, 19 thence northwesterly along said drive to Selkirk Drive, thence easterly 20 along said drive to Doebler Drive, thence northeasterly along said drive 21 to Wurlitzer Drive, thence easterly along said drive to Nash Road, 22 thence southerly along said road to Pioneer Drive, thence easterly along 23 said drive to Guy Drive, thence northerly along said drive to Wurlitzer 24 Drive, thence southeasterly along said drive to Fairmont Avenue, thence 25 northeasterly along said avenue to a line extending southwesterly from 26 Penn Central Railroad, thence northeasterly along said line to the Penn 27 Central Railroad, thence to the intersection of the Penn Central Rail-28 road and North Tonawanda city/Wheatfield town line, the point and place 29 30 of beginning.

141. One hundred forty-first district. In the county of Erie, that part of the city of Buffalo bounded by a line described as follows: Beginning at a point where Kenmore Avenue meets Main Street, thence northeasterly along the Buffalo city line to its intersection at Ludington Street, thence westerly along said street to Green Street, thence southerly along said street to Ludington Street, thence westerly along said street to Bailey Avenue, thence southerly along said avenue to a point where a line extended northeasterly from the end of the Erie Lackawanna railroad tracks meets Bailey Avenue, thence southwesterly along said line to said tracks, thence southwesterly along said tracks to a point on a line extended northeasterly from the end of Scoville Avenue, thence southwesterly along said line to Scoville Avenue, thence southwesterly along said avenue to Clinton Street, thence northwesterly along said street to Babcock Street, thence southwesterly along said street to said railroad tracks, thence northwesterly along said tracks to a point where said tracks meets a line extended northwesterly from Wasson Street, thence southeasterly along said line to Wasson Street, thence southwesterly along said street to Seneca Street, thence northwesterly along said street to railroad tracks, thence southwesterly along said tracks to Interstate 190, thence northwesterly along said interstate to Smith Street, thence southwesterly along said street to Fulton Street, thence northwesterly along said street to railroad tracks, thence southwesterly along said tracks to Elk Street, thence northwesterly along said street to a line extended southeasterly from said railroad tracks along the southern border of the Tyson Plant, thence northwesterly along said line to said tracks, thence northwesterly along said tracks to a

31

32

33

34 35

36

37

38

39 40

41

42 43

44

45

46

47

48 49

51 52

53

55



line extended southeasterly from Perry Street, thence northwesterly along said line to Perry Street, thence northwesterly along said street to Red Jacket Street, thence southwesterly along said street to Fulton 3 Street, thence northwesterly along said street to Hamburg Street, thence southwesterly along said street to Coatsworth Alley, thence northwester-5 ly along said alley to Alabama Street, thence southwesterly along said street to South Park Avenue, thence northwesterly along said avenue to 7 Louisiana Street, thence southwesterly along said street to a point on a 8 line extended southeasterly to Chicago Street, thence northwesterly 9 along said line to Chicago Street, thence southwesterly along said 10 street to a point on a line extended southeasterly to Chicago Street, 11 thence northwesterly along said line to Chicago Street, thence southerly 12 along said street to Miami Street, thence westerly along said street to 13 Michigan Avenue, thence northerly along said avenue to South Park 14 Avenue, thence northwesterly along said avenue to Main Street, thence 15 northerly along said street to West Swan Street, thence northwesterly 16 along said street to Pearl Street, thence northerly along said street to 17 South Division Street, thence easterly along said street to Main Street, 18 thence northerly along said street to East Chippewa Street, thence 19 westerly along said street to Delaware Avenue, thence northeasterly 20 along said avenue to Barker Street, thence westerly along said street to 21 Linwood Avenue, thence northeasterly along said avenue to West Ferry 22 Street, thence westerly along said street to Delaware Avenue, thence 23 northeasterly along said avenue to Gates Circle, thence northeasterly 24 along said circle to Delaware Avenue, thence northeasterly along said 25 avenue to Scajaquada Expressway, thence southeasterly along said 26 expressway to a point on a line extended southwesterly from Meadow 27 Drive, thence northeasterly along said line to Meadow Drive, thence 28 northeasterly along said drive to Parkside Avenue, thence northerly 29 along said avenue to Depew Avenue, thence westerly along said avenue to 30 Linden Avenue, thence westerly along said avenue to Sterling Avenue, 31 thence northerly along said avenue to Hertel Avenue, thence westerly 32 along said avenue to Norwalk Avenue, thence northerly along said avenue 33 to Tacoma Avenue, thence westerly along said avenue to Delaware Avenue, 34 thence northerly along said avenue to Sanders Road, thence easterly 35 along said road to Markham Place, thence northerly along said place to 36 Villa Avenue, thence westerly along said avenue to Delaware Avenue, 37 thence northerly along said avenue to Kenmore Avenue, thence easterly along said avenue to Main Street, the point and place of beginning. 39 142. One hundred forty-second district. In the county of Erie, the 40 towns of Orchard Park and West Seneca, and that part of the city of 41 Buffalo bounded by a line described as follows: Beginning at point where 42 Ludington Street meets the Buffalo/Cheektowaga city/town line, thence 43 southerly along said line to where the city of Buffalo, town of Cheekto-44 waga, and town of West Seneca meet, thence westerly along the 45 Buffalo/Lackawanna city/town line to the intersection of the railroad 46 tracks, thence northeasterly along said tracks to the northern shoreline 47 of the Buffalo River, thence northwesterly along said shoreline to Ohio 48 Street, thence northwesterly along said street to Louisiana Street, 49 thence northeasterly along said street to South Street, thence northwes-50 terly along said to street to Ohio Street, thence northwesterly along 51 said street to Chicago Street, thence northeasterly along said street to 52 Miami Street, thence southeasterly along said street to Louisiana 53 Street, thence northeasterly along said street to South Park Avenue, 54 thence southeasterly along said avenue to Alabama Street, thence 55 northeasterly along said street to Coatsworth Alley, thence southeaster-



ly along said alley to Hamburg Street, thence northeasterly along said street to Fulton Street, thence southeasterly along said street to Red Jacket Street, thence northeasterly along said street to Perry Street, 4 thence southeasterly along said street to a line extended westerly from the railroad tracks, thence easterly along said line to the railroad 6 tracks, thence southerly along said tracks to South Park Avenue, thence southeasterly along said avenue to the Erie/Lackawanna Railroad, thence 7 northeasterly along said railroad to Fulton Street, thence southeasterly along said street to Smith Street, thence northeasterly along said 9 street to Interstate 190, thence southeasterly along said interstate to 10 11 rail road tracks, thence northeasterly along said tracks to Seneca Street, thence southeasterly along said street to Wasson Street, thence 12 northeasterly along said street to a line extended southeasterly from 13 rail road tracks, thence northeasterly along said line to rail road 14 15 tracks, thence southeasterly along said tracks to Babcock Street, thence northeasterly along said street to Clinton Street, thence southeasterly 16 17 along said street to Scoville Avenue, thence northeasterly along said avenue to a line extended southwesterly from rail road tracks, thence 18 northeasterly along said line to railroad tracks, thence northeasterly 19 along said tracks to a line extended southwesterly from Bailey Avenue, 20 21 thence northwesterly along said line to Bailey Avenue, thence northerly along said avenue to Ludington Street, thence easterly along said street 22 to Greene Street, thence northerly along said street to Ludington 23 Street, thence easterly along said street to the Buffalo/Cheecktowaga 24 city/town line, the point of beginning. Furthermore, that part of the 25 26 city of Lackawana bounded by a line described as follows: Beginning at 27 point where the city of Buffalo, city of Lackawana, and town of West 28 Seneca meet, thence southeasterly along said line to where the city of 29 Lackawana, town of Orchard Park, and town of West Seneca meet, thence 30 westerly along the Lackawana/Orchard Park city line to where the city of 31 Lackawana, town of Hamburg and town of Orchard Park meet, thence wester-32 ly along the Lackawana/Hamburg city line to rail road tracks, thence 33 northwesterly along said tracks to the Buffalo/Lackawana city line, 34 thence easterly along said line to where the city of Buffalo, city of 35 Lackawana, and town of West Seneca meet, the point of beginning.

36 <u>143. One hundred forty-third district. In the county of Erie, the</u> 37 towns of Cheektowaga and Läncaster.

38

39

40

41

42

43

44

45

46 47

48

49

50

51

53

54

55

144. One hundred forty-fourth district. In the county of Erie the towns of Alden, Clarence, Newstead and that portion of the Tonawanda Indian Reservation situated therein; in the county of Orleans the town of Shelby; in the county of Niagara the towns of Hartland, Lockport, Newfane, Porter, Royalton, Somerset, Wilson, the city of Lockport, and that portion of the Tonawanda Indian Reservation situated therein.

145. One hundred forty-fifth district. In the county of Erie, the town of Grand Island; In the county of Niagara, the towns of Cambria, Lewiston, Niagara, Wheatfield, the Tuscarora Nation, the city of Niagara Falls and that portion of the city of North Tonawanda bounded by a line described as follows: Beginning at a point where Nash Road intersects the North Tonawanda city line, thence easterly along said city line to the railroad tracks between Ohio Street and Melody Lane, thence southwesterly along said railroad tracks to a line extended southeasterly from Greenbrier Lane, thence northwesterly along said line extended to Greenbrier Lane, thence easterly along said lane to Fairmont Avenue, thence southwesterly along said avenue to Wurlitzer Drive, thence northwesterly along said drive to Guy Drive, thence southerly along said drive to Pioneer Drive, thence westerly along said drive to Nash Road,



A. 9525 146 S. 6696

thence northerly along said road to Wurlitzer Drive, thence westerly along said road to Doebler Drive, thence southeasterly along said drive to Selkirk Drive, thence westerly along said drive to Bowen Drive West, 3 thence southeasterly along said drive to Bowen Drive, thence southerly along said drive to Meadow Drive, thence westerly along said drive to 5 Payne Avenue, thence northwesterly along said avenue to Greenwood 6 Circle, thence northwesterly along said circle to Payne Avenue, thence 7 northwesterly along said avenue to Linwood Avenue, thence southwesterly 8 along said avenue to Oliver Street, thence northwesterly along said 9 street to Fredericka Street, thence southwesterly along said street to 10 Henry Street, thence northwesterly along said street to Felton Street, 11 thence southwesterly along said street to railroad tracks running paral-12 lel between River Road and Oliver Street, thence southeasterly along 13 said railroad tracks to a line extended from the northernmost tip of the 14 eastern side tracks, thence northeasterly along said line extended to 15 the eastern side tracks, thence southeasterly along said tracks to 16 Robinson Street, thence southwesterly along said street to River Road, 17 thence southeasterly along said road to Thompson Street, thence westerly 18 along said street to Taylor Drive, thence westerly along said drive to Michigan Street, thence southwesterly along said street to Bridge 20 Street, thence westerly along said street to Archer Street, thence 21 southerly along said street to a line extended northeasterly from the 22 shore of the Niagara River, thence southwesterly along said shore line 23 to the point where it intersects with the North Tonawanda city line, 24 thence northerly and easterly along said city line to the point where 25 Nash Road intersects the North Tonawanda city line, the point of begin-26 27

146. One hundred forty-sixth district. In the county of Erie, the town of Amherst; in the county of Niagara, the town of Pendleton.

28

29

30

31

32

33

34

35

36

37

147. One hundred forty-seventh district. In the county of Erie the towns of Aurora, Boston, Brant, Colden, Collins, Concord, Eden, Elma, Evans, Holland, Marilla, North Collins, Sardinia, and Wales, and that portion of the Cattaraugus Indian Reservation situated therein, the county of .Wyoming.

148. One hundred forty-eighth district. The county of Allegany; the county of Cattaraugus; in the county of Steuben, the towns of Greenwood, Jasper, Troupsburg, West Union.

149. One hundred forty-ninth district. In the county of Erie, the town of Hamburg; that part of the city of Buffalo bounded by a line described 39 as follows: Beginning at a point where Holmes Street and Page Street 40 intersect, thence southerly along Page Street to Hertel Avenue, thence 41 easterly along said avenue to Delaware Avenue, thence northerly along 42 said avenue to Tacoma Avenue, thence easterly along said avenue to 43 Norwalk Avenue, thence southerly along said avenue to Hertel Avenue, 44 thence easterly along said avenue to Sterling Avenue, thence southerly 45 along said avenue to Linden Avenue, thence easterly along said avenue to 46 Parkside Avenue, thence southwesterly along said avenue to Meadow Drive, 47 thence northwesterly along said drive to a line extended northeasterly 48 from the Scajaquada Expressway to Meadow Drive, thence southwesterly 49 along said line extended to said expressway, thence northwesterly along 50 said expressway to Delaware Avenue, thence southerly along said avenue 51 to Gates Circle, thence along said circle to Delaware Avenue, thence 52 southwesterly along said avenue to West Ferry Street, thence easterly 53 along said street to Linwood Avenue, thence southwesterly along said 54 avenue to Barker Street, thence westerly along said street to Delaware 55 Avenue, thence southerly along said avenue to West Chippewa Street,



thence easterly along said street to Main Place, thence southerly along said place to Church Street, thence westerly along said street to Pearl Street, thence southwesterly along said street to West Swan Street, 3 thence southeasterly along said street to Main Street, thence southerly along said street to South Park Avenue, thence easterly along said 5 avenue to Michigan Avenue, thence southerly along said avenue to Ohio Street, thence southeasterly along said street to Miami Street, thence 7 southeasterly along said street to Chicago Avenue, thence southerly 8 along said avenue to Ohio Street, thence southeasterly along said street 9 to South Street, thence easterly along said street to Louisiana Street, 10 thence southerly along said street to Ohio Street, thence southerly 11 along said street to the Buffalo River, thence easterly along said river 12 to the Erie-Lackawanna Railroad tracks, thence southerly along said 13 tracks to Tifft Street, thence southwesterly along said street to the 14 railroad tracks, thence southerly along said railroad 15 Buffalo/Lackawanna border, thence westerly along said border to the 16 Canadian border, thence northerly along said border to a line extended 17 southwesterly from Farmer Street, thence northeasterly along said line 18 extended to the shore line, thence southeasterly along said shoreline to 19 a line extended southwesterly along Parish Street, thence northeasterly 20 along said line extended to Interstate 190, thence southeasterly along 21 said interstate to the exit ramp, thence easterly along said ramp to 22 Tonawanda Street, thence northerly along said street to Dearborn Street, 23 thence northwesterly along said street to Erie-Lackawanna Railroad, 24 thence northerly along said railroad to Hertel Avenue, thence northeast-25 erly along said avenue to Foundry Street, thence northerly along said 26 street to Gladstone Street, thence easterly along said street to Deer 27 Street, thence southerly along said street to Hertel Avenue, thence 28 northeasterly along said avenue to Laforce Place, thence northerly along 29 said place to a line extended westerly from Holmes Street, thence east-30 erly along said line extended to Holmes Street, thence easterly along 31 said street to Page Street, the point of beginning; furthermore that 32 part of the city of Lackawanna bounded by a line described as follows: 33 Beginning at a point where the Erie-Lackawanna Railroad intersects the 34 Buffalo/Lackawanna border, thence southerly along said tracks to the 35 Lackawanna/Hamburg border, thence westerly along said border to the border of Lackawanna and county subdivision not defined, that portion of 37 Lake Erie in Erie county, thence northerly along said border to the 38 border of Buffalo and Lackawanna, thence easterly along said border to 39 the point of beginning. Furthermore, that part of the county of Erie 40 consisting of Lake Erie south of the Buffalo/Lackawanna border and north 41 of the Chautauqua county border. 42

150. One hundred fiftieth district. The county of Chautaugua.

§ 122. Separability of assembly districts. Each assembly district created by this title shall be deemed a separate district for the purpose of dividing the entire state into assembly districts. If one or more assembly districts created by this title are judicially found to be invalid or unenforceable for any reason, including but not limited to noncompliance with decisions and mandates of a court of competent jurisdiction, only the defective district or districts and those immediately adjacent or contiguous thereto shall be reapportioned. All other districts shall be deemed to be properly created.

MINIT II

TITLE II

SENATE DISTRICTS

55 Section 123. Number of senators.
56 124. Senate districts.

43

44

45

46

47

48

49

50

52 53

54

1

3

5 6

7

8

9

10

11 12

13

14

15

125. Separability of senate districts.

§ 123. Number of senators. The senate shall consist of sixty-three members chosen from the districts described within and apportioned among the counties on the basis of the number of inhabitants of the state based on the Federal Census of two thousand ten, as adjusted pursuant to the provisions of part XX of chapter fifty-seven of the laws of two thousand ten.

Senate districts. The senate districts shall consist as § 124.

follows: 1. First district. In the county of Suffolk, the towns of East Hampton, Riverhead, Shelter Island, Southampton, Southold, the Indian Reservations of Poospatuck, Shinnecock, and that part of the town of Brookhaven bounded by a line described as follows: beginning at the point of intersection of the Suffolk county line and proceeding easterly along the Suffolk county line to the Riverhead/Brookhaven town line, and proceeding southerly along the Riverhead/Brookhaven town line to the Southampton/Brookhaven town line, and proceeding southerly along the 16 17 Southampton/Brookhaven town line extended westerly to the East Moriches village line, and proceeding westerly along the East Moriches village 18 line to the Center Moriches village line, and proceeding westerly along 19 the Center Moriches village line to the Mastic Beach village line, and 20 proceeding westerly along the Mastic Beach village line extended to 21 Wavecrest Dr, and proceeding westerly along Wavecrest Dr to Stackyard 22 Dr, and proceeding northerly along Stackyard Dr to Pineway Ave, and 23 proceeding westerly along Pineway Ave to Mill Dr, and proceeding south-24 erly along Mill Dr to Wavecrest Dr, and proceeding westerly along Wave-25 crest Dr to Mastic Rd, and proceeding northerly along Mastic Rd to Hawt-26 27 horne St, and proceeding northerly along Hawthorne St to Mastic Blvd, and proceeding westerly along Mastic Blvd to Madison St, and proceeding 28 29 northerly along Madison St to Wood Ave, and proceeding westerly along Wood Ave to Monroe St, and proceeding northerly along Monroe St to 30 Bedford Ave, and proceeding westerly along Bedford Ave to the 31 32 Shirley/Mastic village line, and proceeding northerly along the 33 Shirley/Mastic village line to Clinton Ave, and proceeding easterly along Clinton Ave to Haven Pl, and proceeding northerly along Haven Pl to Montauk Hwy, and proceeding westerly along Montauk Hwy to the 35 Shirley/Mastic village line, and proceeding northerly along the 36 37 Shirley/Mastic village line to Sunrise Hwy, and proceeding easterly 38 along Sunrise Hwy to the Mastic/Moriches village line, and proceeding 39 easterly along the Mastic/Moriches village line to the Mastic/Manorville village line, and proceeding northerly along the Mastic/Manorville 40 village line to Weeks Ave, and proceeding northerly along Weeks Ave to 41 42 North St, and proceeding northerly along North St to the Manorville village line, and proceeding westerly along the Manorville village line 43 44 to Long Island RR, and proceeding westerly along Long Island RR to the Shirley/Manorville village line, and proceeding northerly along the 46 Shirley/Manorville village line to the Shirley village line, and 47 proceeding westerly along the Shirley village line to the 48 Shirley/Yaphank village line, and proceeding southerly along 49 Shirley/Yaphank village line to Long Island RR, and proceeding westerly 50 along Long Island RR to Horseblock Rd, and proceeding westerly along 51 Horseblock Rd to Middle Island Rd, and proceeding northerly along Middle 52 Island Rd to Country Rd, and proceeding easterly along Country Rd to Fire Rd, and proceeding easterly along Fire Rd to Fire Rd extended south 53 of Bucks Hill St, and proceeding easterly along said extension to N 54 55 Dunton Ave, and proceeding northerly along N Dunton Ave to the



Coram/Medford village line, and proceeding easterly along the Coram/Medford village line to the Coram/Gordon Heights village line, and proceeding northerly along the Coram/Gordon Heights village line to Mill 3 Rd, and proceeding northerly along Mill Rd to Rte 112, and proceeding westerly along Rte 112 to the Coram/Terryville village line, and 5 proceeding northerly along the Coram/Terryville village line to Angela 6 Ln, and proceeding westerly along Angela Ln to Otsego St, and proceeding 7 northerly along Otsego St to Dillon Ave, and proceeding westerly along 8 Dillon Ave to Champlain St, and proceeding southerly along Champlain St 9 to Squires Ave, and proceeding westerly along Squires Ave to Jayne Blvd, 10 and proceeding southerly along Jayne Blvd to the Selden/Terryville 11 village line, and proceeding westerly along the Selden/Terryville 12 village line to Old Town Rd, and proceeding westerly along Old Town Rd 13 to the Port Jefferson Station/Terryville village line, and proceeding 14 easterly along the Port Jefferson Station/Terryville village line to 15 Nesconset Hwy, and proceeding easterly along Nesconset Hwy to the Port 16 Jefferson Station/Terryville village line, and proceeding easterly along 17 the Port Jefferson Station/Terryville village line to Terryville Rd, and 18 proceeding northerly along Terryville Rd to Norwood Ave, and proceeding westerly along Norwood Ave to the Setauket-East Setauket/Port Jefferson 20 Station village line, and proceeding westerly along the Setauket-East 21 Setauket/Port Jefferson Station village line to Sheep Pasture Rd, and 22 proceeding northerly along Sheep Pasture Rd to Coram Rd, and proceeding 23 northerly along Coram Rd to Comsewogue Rd, and proceeding westerly along 24 Comsewogue Rd to Hulse Rd, and proceeding northerly along Hulse Rd to 25 the Setauket-East Setauket/Port Jefferson Station village line, and 26 27 proceeding easterly along the Setauket-East Setauket/Port Jefferson Station village line to the Setauket-East Setauket/Port Jefferson 28 village line, and proceeding northerly along the Setauket-East 29 Setauket/Port Jefferson village line to the Poquott/Port Jefferson 30 village line, and proceeding easterly along the Poquott/Port Jefferson 31 village line to Chestnut Ave, and proceeding northerly along Chestnut 32 33 Ave to the intersection with Bayview Ct., and proceeding easterly along Bayview Ct. extended to the Three Village Central- Port Jefferson Union 34 Free school district line, and proceeding southerly along the Three 35 Village Central- Port Jefferson Union Free school district line, to the 36 intersection with state line, and proceeding easterly along state line 37 38 to Brookhaven/Riverhead town line thence southerly along the Brookhaven/Riverhead town line to the point and place of beginning. 39 2. Second district. In the county of Suffolk the town of Smithtown, 40 that part of the town of Brookhaven bounded by a line described as 41 42 follows: Beginning at the point of intersection of the Suffolk county line and the Smithtown/Brookhaven town line, and proceeding easterly 43 44 along the State line, to the Three Village Central- Port Jefferson Union 45 Free school district line, and proceeding southerly along the Three Village Central- Port Jefferson Union Free school district line to 46 47 Bayview Ct. extended, and proceeding southerly along Bayview Ct. extended to Chestnut Ave., and proceeding easterly along Chestnut Ave. 48 to the Three Village Central- Port Jefferson Union Free school district 49 line, and proceeding southerly along the Three Village Central- Port 50 51 Jefferson Union Free school district line to the Port Jefferson/Poquott 52 village line, and proceeding westerly along the Port Jefferson/Poquott 53 village line to the Port Jefferson/Setauket-East Setauket village/village line, and proceeding southerly along the 54 55 Jefferson/Setauket-East Setauket village/village line to the Port 56 Jefferson Station/Setauket-East Setauket village line, and proceeding



westerly along the Port Jefferson Station/Setauket-East Setauket village line to Hulse Rd, and proceeding southerly along Hulse Rd to Comsewogue 2 Rd, and proceeding easterly along Comsewoque Rd to Coram Rd, and proceeding southerly along Coram Rd to Sheep Pasture Rd, and proceeding Port Jefferson along Sheep Pasture to the Rđ southerly 5 Station/Setauket-East Setauket village line, and proceeding southerly 6 along the Port Jefferson Station/Setauket-East Setauket village line to 7 Norwood Ave, and proceeding easterly along Norwood Ave to Terryville Rd, 8 and proceeding southerly along Terryville Rd to the Terryville/Port 9 Jefferson Station village line, and proceeding southerly along the 10 Terryville/Port Jefferson Station village line to Nesconset Hwy, and 11 proceeding westerly along Nesconset Hwy to the Terryville/Port Jefferson 12 Station village line, and proceeding westerly along the Terryville/Port 13 Jefferson Station village line to Old Town Rd, and proceeding southerly 14 along Old Town Rd to the Terryville/Selden village line, and proceeding 15 easterly along the Terryville/Selden village line to Jayne Blvd, and 16 proceeding northerly along Jayne Blvd to Squires Ave, and proceeding 17 easterly along Squires Ave to Champlain St, and proceeding northerly 18 along Champlain St to Dillon Ave, and proceeding easterly along Dillon 19 Ave to Otsego St, and proceeding southerly along Otsego St to Angela Ln 20 extended and proceeding easterly along Angela Ln to the Terryville/Coram 21 village line, and proceeding easterly along said boundary to Rte 112, 22 and proceeding southerly along Rte 112 to Mill Rd, and proceeding east-23 erly along Mill Rd to the Gordon Heights/Coram village line, and 24 proceeding southerly along the Gordon Heights/Coram village line to the 25 Medford/Coram village line, and proceeding westerly along the 26 Medford/Coram village line to N Dunton Ave, and proceeding southerly 27 along N Dunton Ave to Fire Rd extended south to Bucks Hill St, and 28 proceeding westerly along said extension to Fire Rd, and proceeding 29 westerly along Fire Rd to Country Rd, and proceeding westerly along 30 Country Rd to Middle Island Rd, and proceeding southerly along Middle 31 Island Rd to Horseblock Rd, and proceeding westerly along Horseblock Rd 32 to the Holtsville/Farmingville village line, and proceeding westerly 33 along the Holtsville/Farmingville village line to Horseblock Rd, and 34 proceeding westerly along Horseblock Rd to the Farmingville/Selden 35 village line, and proceeding westerly along the Farmingville/Selden 36 village line to N Morris Ave, and proceeding southerly along N Morris 37 Ave to the Middle Country Central/Sachem Central School district line, 38 and proceeding westerly along the Middle Country Central/Sachem Central 39 School district line to the Farmingville/Centereach village line, and 40 proceeding westerly along the Farmingville/Centereach village line to 41 Janell Ln, and proceeding southerly along Janell Ln to Antrim Ln, and 42 proceeding westerly along Antrim Ln to Ave D, and proceeding northerly 43 along Ave D to the Farmingville/Centereach village line, and proceeding 44 westerly along the Farmingville/Centereach village line to the Middle 45 Country Central/Sachem Central school district line, and proceeding northerly along the Middle Country Central/Sachem Central school 47 district line to power line, and proceeding northerly along power line to Ozark St, and proceeding westerly along Ozark St to Holbrook Rd, and 49 proceeding northerly along Holbrook Rd to Holbrook Ave, and proceeding 50 southerly along Holbrook Ave to the Lake Ronkonkoma/Centereach village 51 line, and proceeding westerly along the Lake Ronkonkoma/Centereach 52 village line to Smith Rd, and proceeding westerly along Smith Rd to 53 Crotty Ct, and proceeding northerly along Crotty Ct to Terry Ave, and 54 proceeding westerly along Terry Ave to Hawkins Ave, and proceeding easterly along Hawkins Ave to Smith St, and proceeding westerly along Smith



St to the Smithtown/Brookhaven town line, and proceeding northerly along the Smithtown/Brookhaven town line to the point of beginning; And that 2 part of the town of Huntington bounded by a line described as follows: 3 beginning at the point of intersection of the Nassau/Suffolk county line 4 and the Babylon/Huntington town line, and proceeding northerly along the Nassau/Suffolk county line to I- 495, and proceeding easterly along I-6 495 to Half Hollow Rd, and proceeding northerly along Half Hollow Rd to 7 the west boundary of the Young Adult Institute and proceeding northerly 8 along the west boundary of the Young Adult Institute, to Old South Path 9 and proceeding westerly along Old South Path to stream/river, and 10 proceeding northerly along stream/river to Summit Dr, and proceeding 11 westerly along Summit Dr to Old E Neck Rd, and proceeding northerly 12 along Old E Neck Rd to Thorman Ln, and proceeding northerly along 13 man Ln to Northern State Pkwy, and proceeding easterly along Northern 14 State Pkwy to the Dix Hills/Melville village line, and proceeding south-15 erly along the Dix Hills/Melville village line to Half Hollow Rd, and 16 proceeding easterly along Half Hollow Rd to Burrs Ln, and proceeding 17 southerly along Burrs Ln to N Syc Rd, and proceeding easterly along N 18 Svc Rd to Carlls Straight Path, and proceeding northerly along Carlls 19 Straight Path to Vanderbilt Pkwy, and proceeding easterly along Vander-20 21 bilt Pkwy to the Smithtown/Huntington town line, and proceeding southerly along the Smithtown/Huntington town line to the Islip/Huntington town 22 line, and proceeding southerly along the Islip/Huntington town line to 23 the Babylon/Huntington town line, and proceeding westerly along the 24 Babylon/Huntington town line to the point of beginning. As well as that 25 26 part of the town of Huntington bounded by a line described as follows: 27 beginning at the point of intersection of the Huntington/Greenlawn village line and the Huntington Station/Greenlawn village line, and 28 proceeding easterly along the Huntington/Greenlawn village line to Long 29 Island RR, and proceeding easterly along Long Island RR to Elwood Rd, 30 and proceeding northerly along Elwood Rd to the Northport/East Northport 31 village line, and proceeding northerly along the Northport/East North-32 port village line to the Fort Salonga/East Northport village line, and 33 proceeding .easterly along the Fort Salonga/East Northport village line 34 to Middleville Rd, and proceeding easterly along Middleville Rd to the 35 36 Smithtown/Huntington town line, and proceeding easterly along the Smithtown/Huntington town line to the Commack/East Northport village 37 line, and proceeding westerly along the Commack/East Northport village 38 line to the Elwood/East Northport village line, and proceeding westerly 39 along the Elwood/East Northport village line to Drew Pl, and proceeding 40 41 northerly along Drew Pl to Lynn Ave, and proceeding westerly along Lynn Ave to 4th St, and proceeding northerly along 4th St to 3 Ave, and 42 43 proceeding westerly along 3 Ave to 5th St, and proceeding northerly along 5th St to 5th Ave, and proceeding westerly along 5th Ave to Elwood 44 Rd, and proceeding southerly along Elwood Rd to Saratoga Ave, and 45 proceeding westerly along Saratoga Ave to the Greenlawn/East Northport 46 47 village line, and proceeding northerly along the Greenlawn/East North-48 port village line to Oswego Dr, and proceeding westerly along Oswego Dr to Pulaski Rd, and proceeding westerly along Pulaski Rd to Broadway, and 49 50 proceeding southerly along Broadway to Cuba Hill Rd, and proceeding 51 easterly along Cuba Hill Rd to the Elwood/Greenlawn village line, and proceeding southerly along the Elwood/Greenlawn village line to Manor 52 Rd, and proceeding southerly along Manor Rd to Delamere St, and proceed-53 54 ing westerly along Delamere St to the Greenlawn/Elwood village line, and 55 proceeding northerly along the Greenlawn/Elwood village line to Leigh 56 St, and proceeding westerly along Leigh St to Park Ave, and proceeding



northerly along Park Ave to the Huntington Station/Greenlawn village line, and proceeding northerly along the Huntington Station/Greenlawn village line to the point and place of beginning.

1

3

3. Third district. In the county of Suffolk, that part of the town of 4 Brookhaven bounded by a line described as follows: Beginning at the 5 point of intersection of the Islip/Brookhaven town line and the Suffolk 6 county line, and proceeding northerly along the Islip/Brookhaven town 7 line to the Smithtown/Brookhaven town line, and proceeding northerly 8 along the Smithtown/Brookhaven town line to Smith St, and proceeding 9 northerly along Smith St to Hawkins Ave, and proceeding westerly along 10 Hawkins Ave to Terry Ave, and proceeding easterly along Terry Ave to 11 Crotty Ct, and proceeding southerly along Crotty Ct to Smith Rd, and 12 proceeding easterly along Smith Rd to the Centereach/Lake Ronkonkoma village line, and proceeding easterly along the Centereach/Lake Ronkon-14 koma village line to Holbrook Ave, and proceeding northerly along 15 Holbrook Ave to Holbrook Rd, and proceeding southerly along Holbrook Rd 16 to Ozark St, and proceeding easterly along Ozark St to powerline, and 17 proceeding southerly along power line to Middle Country-Sachem Central 18 School district line, and proceeding southerly along Middle Country-Sa-19 chem Central School district line to Centereach/Farmingville village 20 line, and proceeding northerly along the Centereach/Farmingville village 21 line to Ave D, and proceeding southerly along Ave D to Antrim Ln, and 22 proceeding easterly along Antrim Ln to Janell Ln, and proceeding north-23 erly along Janell In to the Centereach/Farmingville village line, and 24 proceeding northerly along the Centereach/Farmingville village line to 25 Middle Country-Sachem Central School district, and proceeding easterly 26 along to Middle Country-Sachem Central School district to the 27 Selden/Farmingville village line, and proceeding easterly along the 28 Selden/Farmingville village line to Horseblock Rd, and proceeding south-29 erly along Horseblock Rd to the Farmingville/Holtsville village line, 30 and proceeding easterly along the Farmingville/Holtsville village line 31 to Horseblock Rd, and proceeding easterly along Horseblock Rd to Long 32 Island RR, and proceeding easterly along Long Island RR to the 33 Yaphank/Shirley village line, and proceeding easterly along the 34 Yaphank/Shirley village line to the Shirley village line, and proceeding 35 easterly along the Shirley village line to the Manorville/Shirley 36 village line, and proceeding southerly along the Manorville/Shirley 37 village line to Long Island RR, and proceeding easterly along Long 38 Island RR to the Manorville village line, and proceeding easterly along 39 the Manorville village line to North St, and proceeding southerly along 40 North St to Weeks Ave, and proceeding southerly along Weeks Ave to the 41 Manorville/Mastic village line, and proceeding easterly along the 42 Manorville/Mastic village line to the Moriches/Mastic village line, and 43 proceeding westerly along the Moriches/Mastic village line to Sunrise 44 Hwy, and proceeding westerly along Sunrise Hwy to the Mastic/Shirley 45 village line, and proceeding westerly along the Mastic/Shirley village 46 line to Montauk Hwy, and proceeding easterly along Montauk Hwy to Haven 47 Pl, and proceeding southerly along Haven Pl to Clinton Ave, and proceed-48 ing westerly along Clinton Ave to the Mastic/Shirley village line, and 49 proceeding southerly along the Mastic/Shirley village line to Bedford 50 Ave, and proceeding easterly along Bedford Ave to Monroe St, and 51 proceeding southerly along Monroe St to Wood Ave, and proceeding easter-52 ly along Wood Ave to Madison St, and proceeding southerly along Madison 53 St to Mastic Blvd, and proceeding easterly along Mastic Blvd to Hawt-54 horne St, and proceeding southerly along Hawthorne St to Mastic Rd, and 55 proceeding southerly along Mastic Rd to Wavecrest Dr, and proceeding 56



easterly along Wavecrest Dr to Mill Dr, and proceeding northerly along Mill Dr to Pineway Ave, and proceeding easterly along Pineway Ave to Stackyard Dr, and proceeding southerly along Stackyard Dr to Wavecrest Dr, and proceeding easterly along Wavecrest Dr extended to the Mastic Beach village line, and proceeding easterly along the Mastic Beach village line to the Center Moriches village line, and proceeding easter-6 ly along the Center Moriches village line to the East Moriches village line, and proceeding easterly along the East Moriches village line 8 extended to the Southampton/Brookhaven town line, and proceeding south-9 erly along the Southampton/Brookhaven town line to the Suffolk county 10 line, and proceeding westerly along the Suffolk county line to the point of beginning; and that part of the town of Islip bounded by a line 12 described as follows: Beginning at the point of intersection of the 13 Smithtown/Islip town line and Moreland Rd, and proceeding easterly along 14 15 the Smithtown/Islip town line to the Brookhaven/Islip town line, and proceeding easterly along the Brookhaven/Islip town line to the 16 Holbrook/Ronkonkoma village line, and proceeding southerly along the 17 Holbrook/Ronkonkoma village line to Knickerbocker Ave, and proceeding 18 southerly along Knickerbocker Ave to Church St, and proceeding westerly 19 along Church St to Lakeland Ave, and proceeding northerly along Lakeland 20 21 Ave to Wilson St, and proceeding easterly along Wilson St to Artic Ave, and proceeding northerly along Artic Ave to Harding St, and proceeding 22 westerly along Harding St to Lakeland Ave, and proceeding northerly 23 along Lakeland Ave to Smithtown Ave, and proceeding northerly along 24 Smithtown Ave to the Bohemia/Ronkonkoma village line, and proceeding 25 26 westerly along the Bohemia/Ronkonkoma village line to Louis Kossuth Ave, 27 and proceeding northerly along Louis Kossuth Ave to 5th St, and proceed-28 ing easterly along 5th St to Feuereisen Ave, and proceeding northerly along Feuereisen Ave to Broadway, and proceeding northerly along Broad-29 30 way to 1st St, and proceeding westerly along 1st St to Easton St, and proceeding westerly along Easton St to 5th Ave, and proceeding southerly 31 32 along 5th Ave to Southport St, and proceeding westerly along Southport St to 13th Ave, and proceeding southerly along 13th Ave to Joan St, and 33 proceeding easterly along Joan St to 9th Ave, and proceeding southerly 34 along 9th Ave to Peconic St, and proceeding westerly along Peconic St to 35 36 13th Ave, and proceeding southerly along 13th Ave to the 37 Bohemia/Ronkonkoma village Tine, and proceeding westerly along the 38 Bohemia/Ronkonkoma village line to the Bohemia/Central Islip village line, and proceeding southerly along the Bohemia/Central Islip village 39 40 line to the Central Islip-East Islip Union Free School District line and 41 proceeding westerly along the Central Islip-East Islip Union Free School 42 District line to Connetquot Ave, and proceeding southerly along Connet-43 quot Ave to the North Great River/Central Islip village line, and 44 proceeding westerly along the North Great River/Central Islip village line to the Islip Terrace/Central Islip village line, and proceeding 45 westerly along the Islip Terrace/Central Islip village line to the 46 47 Islip/Central Islip village line, and proceeding northerly along the 48 Islip/Central Islip village line to the Islip/Brentwood village line, 49 and proceeding southerly along the Islip/Brentwood village line to W 50 Orange St, and proceeding westerly along W Orange St to Mayflower Ave, 51 and proceeding southerly along Mayflower Ave to W Willow St, and proceeding easterly along W Willow St to the Islip/Brentwood village 53 line, and proceeding southerly along the Islip/Brentwood village line to the North Bay Shore/Brentwood village line, and proceeding northerly 54 55 along the North Bay Shore/Brentwood village line to Commack Rd, and 56 proceeding northerly along Commack Rd to Brentwood Rd, and proceeding



S. 6696 154

northerly along Brentwood Rd to Long Island RR, and proceeding westerly along Long Island RR to Wicks Rd, and proceeding northerly along Wicks Rd to Moreland Rd, and proceeding northerly along Moreland Rd to the 3 point of beginning; and that part of the town of Islip bounded by a line described as follows: beginning at the point of intersection of the Islip/East Islip village line and the East Islip village line, and 6 proceeding northerly along the Islip/East Islip village line to W Main 7 St, and proceeding easterly along W Main St to E Main St, and proceeding 8 easterly along E Main St to S Country Rd, and proceeding easterly along 9 S Country Rd to the East Islip/Great River village line, and proceeding 10 easterly along the East Islip/Great River village line to S Country Rd, 11 and proceeding easterly along S Country Rd to Long Island RR, and 12 proceeding easterly along Long Island RR to the Sayville/West Sayville 13 village line, and proceeding easterly along the Sayville/West Sayville 14 village line to Long Island RR, and proceeding easterly along Long 15 Island RR to Lincoln Ave, and proceeding northerly along Lincoln Ave to 16 China Rd, and proceeding northerly along China Rd to Greenbriar Dr, and 17 proceeding westerly along Greenbriar Dr to Lincoln Ave, and proceeding 18 northerly along Lincoln Ave to the Holbrook/Sayville village line, and 19 proceeding easterly along the Holbrook/Sayville village line to the 20 Holbrook/Bayport village line, and proceeding easterly along the 21 Holbrook/Bayport village line to Lakeview Ave. extended to Barton Ln and 22 proceeding easterly along Barton Ln to the east boundary of the Bayport 23 Aerodrome and proceeding southerly along the east boundary of the 24 Bayport Aerodrome to 2nd Ave. and proceeding southerly along 2nd Ave to 25 Main St, and proceeding westerly along Main St to Snedecor Ave, and 26 proceeding southerly along Snedecor Ave to Long Island RR, and proceed-27 ing easterly along Long Island RR to the Brookhaven/Islip town line, and 28 proceeding southerly along the Brookhaven/Islip town line to the Great 29 River village line, and proceeding southerly along the Great River 30 village line to the East Islip village line, and proceeding westerly 31 along the East Islip village line to the point of beginning; And that 32 part of the town of Islip bounded by a line described as follows; begin-33 ning at the point of intersection of the Brookhaven/Islip town line and 34 the Holbrook/Holtsville village line, and proceeding easterly along the 35 Brookhaven/Islip town line to Blue Point Rd W, and proceeding westerly 36 along Blue Point Rd W to Greenbelt Pkwy to the Holbrook/Holtsville 37 village line, and proceeding northerly along the Holbrook/Holtsville 38 village line to the point of beginning. 39 4. Fourth district. In the county of Suffolk that part of the town of 40 41 42 43 44

Babylon bounded by a line described as follows: Beginning at the point of intersection of the Amityville/Gilgo village line and the Nassau/Suffolk county line, and proceeding easterly along the Amityville/Gilgo village line to the Gilgo village line, and proceeding easterly along the Gilgo village line to the Copiague/Babylon Union Free school district line, and proceeding northerly along Copiague/Babylon Union Free school district line to the Lindenhurst village line, and proceeding northerly along the Lindenhurst village line to the Copiague/Lindenhurst village line, and proceeding westerly along the Copiague/Lindenhurst village line to Long Island RR, and proceeding easterly along Long Island RR to S Wellwood Ave, and proceed~ ing southerly along S Wellwood Ave to E Hoffman Ave, and proceeding easterly along E Hoffman Ave to S Delaware Ave extended, and proceeding westerly along S Delaware Ave extended to Long Island RR, and proceeding easterly along Long Island RR to N Erie Ave extended, and proceeding northerly along N Erie Ave extended to E Hoffman Ave, and proceeding

45

46

47

48

49

50

51

53

54

55

56



easterly along E Hoffman Ave to N Hamilton Ave, and proceeding northerly 2 along N Hamilton Ave to Byrd St, and proceeding westerly along Byrd St to N Greene Ave, and proceeding northerly along N Greene Ave to Daniel 3 4 St, and proceeding easterly along Daniel St to N Hamilton Ave, and 5 proceeding northerly along N Hamilton Ave to Newark St, and proceeding westerly along Newark St to N Greene Ave, and proceeding northerly along 6 7 N Greene Ave to the Lindenhurst/North Lindenhurst village line, and proceeding westerly along the Lindenhurst/North Lindenhurst village line 8 9 to N Fulton Ave, and proceeding northerly along N Fulton Ave to Sunrise 10 Hwy, and proceeding easterly along Sunrise Hwy to Sunrise Hwy North Service Rd, and proceeding northerly along Sunrise Hwy North Service Rd 11 the North Lindenhurst/West Babylon village line, and proceeding 12 westerly along the North Lindenhurst/West Babylon village line to 13 Straight Path, and proceeding northerly along Straight Path to the 15 Wyandanch/West Babylon village line, and proceeding northerly along the Wyandanch/West Babylon village line to Little East Neck Rd N, and 16 proceeding northerly along Little East Neck Rd N to Little East Neck Rd, 17 and proceeding northerly along Little East Neck Rd to Long Island Ave, and proceeding easterly along Long Island Ave to 26th St extended, and 19 20 proceeding northerly along 26th St extended to Long Island RR, and proceeding easterly along Long Island RR to N 22nd St extended, and 21 proceeding westerly along N 22nd St extended to Merritt Ave, and 22 proceeding easterly along Merritt Ave to N 18th St, and proceeding 23 24 northerly along N 18th St to Lee Ave, and proceeding easterly along Lee 25 Ave to Cornell Dr, and proceeding northerly along Cornell Dr to Perry 26 Ln, and proceeding easterly along Perry Ln to Willow St, and proceeding northerly along Willow St to the Huntington/Babylon town line, and 27 28 proceeding easterly along the Huntington/Babylon town line to the 29 Islip/Babylon town line, and proceeding southerly along the Islip/Babylon town line to the Suffolk county line, and proceeding 30 31 westerly along the Suffolk county line to the Nassau/Suffolk county 32 line, and proceeding northerly along the Nassau/Suffolk county line to 33 the point of beginning, that part of the town of Islip bounded by a line described as follows: Beginning at the point of intersection of the 34 Babylon/Islip town line and the Suffolk county line, and proceeding 36 northerly along the Babylon/Islip town line to the Huntington/Islip town line, and proceeding northerly along the Huntington/Islip town line to the Smithtown/Islip town line, and proceeding easterly along the 38 39 Smithtown/Islip town line to Moreland Rd, and proceeding southerly along Moreland Rd to Wicks Rd, and proceeding southerly along Wicks Rd to Long 40 41 Island RR, and proceeding easterly along Long Island RR to Brentwood Rd, 42 and proceeding southerly along Brentwood Rd to Commack Rd, and proceed-43 ing easterly along Commack Rd to the Brentwood/North Bay Shore village 44 line, and proceeding easterly along the Brentwood/North Bay Shore village line to the Brentwood/Islip village line, and proceeding easter-45 ly along the Brentwood/Islip village line to W Willow St, and proceeding westerly along W Willow St to Mayflower Ave, and proceeding northerly 47 along Mayflower Ave to W Orange St, and proceeding easterly along W 49 Orange St to the Brentwood/Islip village line, and proceeding northerly 50 along the Brentwood/Islip village line to the Central Islip/Islip 51 village line, and proceeding easterly along the Central Islip/Islip 52 village line to the Central Islip/Islip Terrace village line, and 53 proceeding easterly along the Central Islip/Islip Terrace village line 54 to the Central Islip/North Great River village line, and proceeding 55 northerly along the Central Islip/North Great River village line to 56 Connetquot Ave, and proceeding northerly along Connetquot Ave to Central



A. 9525

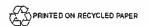
Islip-East Islip Union Free school district line and proceeding easterly along Central Islip-East Islip Union Free school district line to the 2 Central Islip/Bohemia village line, and proceeding northerly along the 3 Central Islip/Bohemia village line to the Ronkonkoma/Bohemia village 4 line, and proceeding easterly along the Ronkonkoma/Bohemia village line 5 to 13th Ave, and proceeding northerly along 13th Ave to Peconic St, and proceeding easterly along Peconic St to 9th Ave, and proceeding norther-7 ly along 9th Ave to Joan St, and proceeding westerly along Joan St to 8 13th Ave, and proceeding northerly along 13th Ave to Southport St, and 9 proceeding easterly along Southport St to 5th Ave, and proceeding north-10 erly along 5th Ave to Easton St, and proceeding easterly along Easton St 11 to 1st St, and proceeding southerly along 1st St to Broadway, and 12 proceeding southerly along Broadway to Feuereisen Ave, and proceeding 13 southerly along Feuereisen Ave to 5th St, and proceeding westerly along 5th St to Louis Kossuth Ave, and proceeding southerly along Louis 15 Rossuth Ave to the Ronkonkoma/Bohemia village line, and proceeding east-16 erly along the Ronkonkoma/Bohemia village line to Smithtown Ave, and 17 proceeding southerly along Smithtown Ave to Lakeland Ave, and proceeding 18 southerly along Lakeland Ave to Harding St, and proceeding easterly 19 along Harding St to Artic Ave, and proceeding southerly along Artic Ave 20 to Wilson St, and proceeding westerly along Wilson St to Lakeland Ave, 21 and proceeding southerly along Lakeland Ave to Church St, and proceeding 22 easterly along Church St to Knickerbocker Ave, and proceeding northerly 23 along Knickerbocker Ave to the Ronkonkoma/Holbrook village line, and 24 proceeding northerly along the Ronkonkoma/Holbrook village line to the 25 Brookhaven/Islip town line, and proceeding easterly along the 26 Brookhaven/Islip town line to the Holtsville/Holbrook village line, and 27 proceeding southerly along the Holtsville/Holbrook village line to 28 Greenbelt Pkwy, and proceeding easterly along Greenbelt Pkwy to Blue 29 Point Rd W, and proceeding easterly along Blue Point Rd W to the 30 Brookhaven/Islip town line, and proceeding southerly along the 31 Brookhaven/Islip town line to Long Island RR, and proceeding westerly 32 along Long Island RR to Snedecor Ave, and proceeding northerly along 33 Snedecor - Ave to Main St, and proceeding easterly along Main St to 2nd 34 Ave, and proceeding northerly along 2nd Ave to the east boundary of the 35 Bayport Aerodrome, and proceeding easterly along the east boundary of 36 the Bayport Aerodrome to Barton Ln, and proceeding westerly along Barton 37 Ln to Lakeview Ave. extended, and proceeding northerly along Lakeview 38 extended to the Bayport/Holbrook village line, and proceeding 39 westerly along the Bayport/Holbrook village line to 40 Sayville/Holbrook village line, and proceeding westerly along the 41 Sayville/Holbrook village line to Lincoln Ave, and proceeding southerly 42 along Lincoln Ave to Greenbriar Dr, and proceeding easterly along 43 Greenbriar Dr to China Rd, and proceeding southerly along China Rd to 44 Lincoln Ave, and proceeding southerly along Lincoln Ave to Long Island 45 RR, and proceeding westerly along Long Island RR to the West 46 Sayville/Sayville village line, and proceeding westerly along the West 47 Sayville/Sayville village line to Long Island RR, and proceeding wester-48 ly along Long Island RR to S Country Rd, and proceeding southerly along 49 S Country Rd to the Great River/East Islip village line, and proceeding 50 westerly along the Great River/East Islip village line to S Country Rd, 51 and proceeding westerly along S Country Rd to E Main St, and proceeding 52 westerly along E Main St to W Main St, and proceeding westerly along W 53 Main. St to the East Islip/Islip village line, and proceeding southerly 54 along the East Islip/Islip village line to the East Islip village line, 55 and proceeding southerly along the East Islip village line to the Great 56



River village line, and proceeding southerly along the Great River village line to the Brookhaven/Islip town line, and proceeding southerly along the Brookhaven/Islip town line to the Suffolk county line, and proceeding westerly along the Suffolk county line to the point of beginning.

4 5

5. Fifth district. In the county of Nassau the city of Glen Cove, that 6 part of the town of Oyster Bay bounded by a line described as follows: 7 Beginning at the point of intersection of the Glen Cove city/Oyster Bay 8 town line and the North Hempstead/Oyster Bay town line, and proceeding 9 10 easterly along the Glen Cove city/Oyster Bay town line to Westchester/Nassau county line, and proceeding easterly along the 11 Westchester/Nassau county line to the Suffolk/Nassau county line, 12 13 proceeding southerly along the Suffolk/Nassau county line to the Old Bethpage/Plainview village line, and proceeding westerly along the 15 Bethpage/Plainview village line to the Old Bethpage/Bethpage village line, and proceeding southerly along the Old Bethpage/Bethpage village 16 line to Broadway, and proceeding westerly along Broadway to Cherry Ave, 17 and proceeding westerly along Cherry Ave to Caffrey Ave, and proceeding 18 southerly along Caffrey Ave to Broadway, and proceeding southerly along 19 20 Broadway to Sycamore Ave, and proceeding westerly along Sycamore Ave to Stewart Ave, and proceeding northerly along Stewart Ave to the southern 21 boundary of Bethpage Community Park, and proceeding westerly along said 22 boundary to 10th St, and proceeding southerly along 10th St to Maple 23 Ave, and proceeding westerly along Maple Ave to 11th St, and proceeding 24 25 northerly along 11th St to intersection with the southern boundary of 26 Bethpage Community Park extended, and proceeding westerly along said extension to the Hicksville/Bethpage Union Free school district line, 27 28 and proceeding northerly along the Hicksville/Bethpage Union Free school 29 district line, to the intersection with local road, and proceeding 30 northerly along said local road to intersection with the Hicksville/Bethpage village line, and proceeding northerly along the 31 Hicksville/Bethpage village line to the Hicksville/Plainview village 32 33 line, and proceeding northerly along the Hicksville/Plainview village line to E Old Country Rd, and proceeding westerly along E Old Country Rd 34 35 to New South Rd, and proceeding northerly along New South Rd to Plain-36 view Rd, and proceeding westerly along Plainview Rd to Cliff Dr, and 37 proceeding northerly along Cliff Dr to Spencer St, and proceeding easterly along Spencer St to Spencer St extended, and proceeding easterly 38 39 along Spencer St extended to Haverford Rd, and proceeding northerly 40 along Haverford Rd to Larch St, and proceeding westerly along Larch St 41 to Larch St extended, and proceeding westerly along Larch St extended to 42 East St, and proceeding northerly along East St to Woodbury Rd, and 43 proceeding easterly along Woodbury Rd to Willfred Blvd, and proceeding northerly along Willfred Blvd to David Ave, and proceeding westerly 44 45 along David Ave to Miller Rd, and proceeding southerly along Miller Rd 46 to Sunset Ave, and proceeding westerly along Sunset Ave to Twin Lawns 47 Ave, and proceeding southerly along Twin Lawns Ave to Bethpage Rd, and 48 proceeding westerly along Bethpage Rd to Susan St, and proceeding northerly along Susan St to Libby Ave, and proceeding westerly along Libby 49 50 Ave to the Hicksville/Jericho village line, and proceeding westerly 51 along the Hicksville/Jericho village line to the North Hempstead/Oyster 52 Bay town line, and proceeding westerly along the North Hempstead/Oyster 53 Bay town line to the point of beginning; and in the county of Suffolk 54 that part of the town of Huntington bounded by a line described as 55 follows: Beginning at the point of intersection of the Nassau/Suffolk 56 county line and I-495, and proceeding northerly along the Nassau/Suffolk



county line to the Suffolk county line, and proceeding easterly along 1 the Suffolk county line to the Smithtown/Huntington town line, and 2 proceeding southerly along the Smithtown/Huntington town line to Middle-3 ville Rd, and proceeding southerly along Middleville Rd to the East 4 Northport/Fort Salonga village line, and proceeding westerly along the East Northport/Fort Salonga village line to the East Northport/Northport 6 village line, and proceeding westerly along the East Northport/Northport 7 village line to Elwood Rd, and proceeding southerly along Elwood Rd to 8 Long Island RR, and proceeding westerly along Long Island RR to the 9 Greenlawn/Huntington village line, and proceeding easterly along the 10 Greenlawn/Huntington village line to the Greenlawn/Huntington Station 11 village line, and proceeding southerly along the Greenlawn/Huntington 12 Station village line to Park Ave, and proceeding 'southerly along Park 13 Ave to Leigh St, and proceeding easterly along Leigh St to the 14 Elwood/Greenlawn village line, and proceeding southerly along the 15 Elwood/Greenlawn village line to Delamere St, and proceeding easterly along Delamere St to Manor Rd, and proceeding northerly along Manor Rd 17 to the Greenlawn/Elwood village line, and proceeding northerly along the 18 Greenlawn/Elwood village line to Cuba Hill Rd, and proceeding westerly 19 along Cuba Hill Rd to Broadway, and proceeding northerly along Broadway 20 to Pulaski Rd, and proceeding easterly along Pulaski Rd to Oswego Dr, 21 and proceeding easterly along Oswego Dr to the East Northport/Greenlawn 22 line, and proceeding southerly along the East village 23 Northport/Greenlawn village line to Saratoga Ave, and proceeding easter-24 ly along Saratoga Ave to Elwood Rd, and proceeding northerly along 25 Elwood Rd to 5th Ave, and proceeding easterly along 5th Ave to 5th St, 26 and proceeding southerly along 5th St to 3rd Ave, and proceeding easter-27 ly along 3rd Ave to 4th St, and proceeding southerly along 4th St to 28 Lynn Ave, and proceeding easterly along Lynn Ave to Drew Pl, and 29 proceeding southerly along Drew Pl to the East Northport/Elwood village 30 line, and proceeding easterly along the East Northport/Elwood village 31 line to the East Northport/Commack village line, and proceeding easterly 32 village line East Northport/Commack along the 33 Smithtown/Huntington town line, and proceeding southerly along the 34 Smithtown/Huntington town line to Vanderbilt Pkwy, and proceeding 35 westerly along Vanderbilt Pkwy to Carlls Straight Path, and proceeding 36 easterly along Carlls Straight Path to N Svc Rd, and proceeding westerly 37 along N Svc Rd to Burrs Ln, and proceeding northerly along Burrs Ln to 38 Half Hollow Rd, and proceeding westerly along Half Hollow Rd to the 39 Melville/Dix Hills village line, and proceeding westerly along the 40 Melville/Dix Hills village line to Northern State Pkwy, and proceeding 41 westerly along Northern State Pkwy to Thorman Ln, and proceeding south-42 erly along Thorman Ln to Old E Neck Rd, and proceeding southerly along 43 Old E Neck Rd to Summit Dr, and proceeding easterly along Summit Dr to stream/river, and proceeding southerly along stream/river to Old South 45 Path, and proceeding easterly along Old South Path to the west boundary of the Young Adult Institute and proceeding southerly along the west 47 boundary of the Young Adult Institute to Half Hollow Rd, and proceeding 48 westerly along Half Hollow Rd to I-495, and proceeding westerly along 49 I-495 to the point of beginning. 50 6. Sixth district. In the county of Nassau that part of the town of 51 Hempstead bounded by a line described as follows: Beginning at the point 52 of intersection of the Stewart Manor/Garden City village line and the Stewart Manor/Franklin Square village line, and proceeding northerly 54 along the Stewart Manor/Garden City village line to the Stewart Manor village line, and proceeding westerly along the Stewart Manor village



line to the New Hyde Park village line, and proceeding northerly along the New Hyde Park village line to the New Hyde Park/Garden City village line, and proceeding northerly along the New Hyde Park/Garden City 3 village line to the New Hyde Park/North New Hyde Park village line, and 4 proceeding northerly along the New Hyde Park/North New Hyde Park village 5 line to the North Hempstead/Hempstead town line, and proceeding easterly 6 along the North Hempstead/Hempstead town line to the Oyster 7 Bay/Hempstead town line, and proceeding southerly along the Oyster 8 Bay/Hempstead town line to the Seaford/North Wantagh village line, and 9 proceeding westerly along the Seaford/North Wantagh village line to the 10 Wantagh/North Wantagh village line, and proceeding westerly along the 11 Wantagh/North Wantagh village line to the North Bellmore/North Wantagh 12 village line, and proceeding northerly along the North Bellmore/North 13 Wantagh village line to the North Bellmore/East Meadow village line, and 14 proceeding westerly along the North Bellmore/East Meadow village line to 15 the North Merrick/East Meadow village line, and proceeding westerly 16 along the North Merrick/East Meadow village line to the North 17 Merrick/Uniondale village line, and proceeding southerly along the North 18 Merrick/Uniondale village line to the Roosevelt/Uniondale village line, 19 and proceeding westerly along the Roosevelt/Uniondale village line to 20 21 the Baldwin/Uniondale village line, and proceeding westerly along the Baldwin/Uniondale village line to the Baldwin/Hempstead village line, 22 and proceeding westerly along the Baldwin/Hempstead village line to the 23 South Hempstead/Hempstead village line, and proceeding northerly along 24 the South Hempstead/Hempstead village line to the South Hempstead/West 25 26 Hempstead village line, and proceeding southerly along the South Hempstead/West Hempstead village line to the South Hempstead/Lakeview 27 village line, and proceeding southerly along the 28 Hempstead/Lakeview village line to the Rockville Centre/Lakeview village 29 line, and proceeding southerly along the Rockville Centre/Lakeview 30 village line to the Rockville Centre/Lynbrook village line, and proceed-31 32 ing westerly along the Rockville Centre/Lynbrook village line to Ocean Ave, and proceeding northerly along Ocean Ave to the Malverne/Malverne 33 Park Oaks . village line, and proceeding westerly along 34 Malverne/Malverne Park Oaks village line to Gerard Ave W, and proceeding 35 easterly along Gerard Ave W to Seele Ct, and proceeding southerly along 36 Seele Ct to Atlas Ave, and proceeding easterly along Atlas Ave to Hemp-37 38 stead Ave, and proceeding northerly along Hempstead Ave to the West Hempstead/Malverne Park Oaks village line, and proceeding easterly along 39 40 the West Hempstead/Malverne Park Oaks village line to the West 41 Hempstead/Lakeview village line, and proceeding easterly along the West Hempstead/Lakeview village line to Woodfield Rd, and proceeding norther-42 ly along Woodfield Rd to Long Island RR, and proceeding northerly along 43 Long Island RR to Long Island RR extended, and proceeding northerly 44 along Long Island RR extended to Hempstead Ave, and proceeding easterly 45 along Hempstead Ave to the West Hempstead/Hempstead village line, and 46 proceeding easterly along the West Hempstead/Hempstead village line to 47 the West Hempstead/Garden City village line, and proceeding westerly 48 along the West Hempstead/Garden City village line to the West 49 Hempstead/Garden City South village line, and proceeding southerly along 50 the West Hempstead/Garden City South village line to the Franklin 51 Square/Garden City South village line, and proceeding westerly along the 52 Franklin Square/Garden City South village line to Hempstead Tpke, and 53 54 proceeding westerly along Hempstead Tpke to Lexington Ave, and proceed-55 ing northerly along Lexington Ave to Lloyd St, and proceeding westerly 56 along Lloyd St to Herman Blvd, and proceeding northerly along Herman



160 A. 9525 S. 6696

Blvd to Tulip Ave, and proceeding westerly along Tulip Ave to the Stewart Manor/Franklin Square village line, and proceeding northerly along the Stewart Manor/Franklin Square village line to the point of beginning; and that part of the town of Oyster Bay bounded by a line described as follows: Beginning at the point of intersection of W Old 5 Country Rd and Jerusalem Ave, and proceeding easterly along W Old Country Rd to Broadway, and proceeding southerly along Broadway to Roosevelt 7 Ave, and proceeding easterly along Roosevelt Ave to Extension, and 8 proceeding northerly along Extension to Long Island RR, and proceeding 9 westerly along Long Island RR to E Old Country Rd, and proceeding east-10 erly along E Old Country Rd to the Plainview/Hicksville village line, 11 and proceeding southerly along the Plainview/Hicksville village line to 12 the Bethpage/Hicksville village line, and proceeding southerly along the 13 Bethpage/Hicksville village line to intersection with Aerospace Blvd, and proceeding southerly along local road to intersection with the 15 southern boundary of Bethpage Community Park extended, and proceeding 16 easterly along said extension to 11th St, and proceeding southerly along 17 11th St to Maple Ave, and proceeding easterly along Maple Ave to 10th 18 St, and proceeding northerly along 10th St to 10th St extended, and 19 proceeding northerly along 10th St extended to intersection with the 20 southern boundary of Bethpage Community Park extended, and proceeding 21 easterly along said extension to Stewart Ave, and proceeding southerly 22 along Stewart Ave to Sycamore Ave, and proceeding easterly along Syca-23 more Ave to Broadway, and proceeding northerly along Broadway to Caffrey 24 Ave, and proceeding northerly along Caffrey Ave to Cherry Ave, and 25 proceeding easterly along Cherry Ave to Broadway, and proceeding easter-26 ly along Broadway to the Bethpage/Old Bethpage village line, and 27 proceeding easterly along the Bethpage/Old Bethpage village line to the 28 Plainview/Old Bethpage village line, and proceeding northerly along the 29 Plainview/Old Bethpage village line to the Suffolk/Nassau county line, 30 and proceeding southerly along the Suffolk/Nassau county line to a point just north of the intersection of Mill Rd and Carle Ln, and proceeding 32 southwesterly to intersection of Mill Rd and Carle Ln, and proceeding 33 westerly along Carle Ln to Nancy Dr, and proceeding northerly along 34 Nancy Dr to Arch Ave, and proceeding westerly along Arch Ave to Hazel 35 Ave, and proceeding westerly along Hazel Ave to Main St, and proceeding 36 northerly along Main St to Plitt Ave, and proceeding westerly along 37 Plitt Ave to Powell St, and proceeding southerly along Powell St to 38 Willard Ave, and proceeding westerly along Willard Ave to Vanderwater 39 St, and proceeding northerly along Vanderwater St to Sullivan Ave, and 40 proceeding westerly along Sullivan Ave to Woodward Pkwy, and proceeding 41 southerly along Woodward Pkwy to Radcliffe Ave, and proceeding westerly 42 along Radcliffe Ave to Roberts St, and proceeding easterly along Roberts 43 St to the eastern boundary of Massapequa Park, and proceeding southerly 44 along said boundary to the South Farmingdale/North Massapequa village 45 line, and proceeding southerly along the South Farmingdale/North Massa-46 pequa village line to the Massapequa Park/North Massapequa village line, 47 and proceeding southerly along the Massapequa Park/North Massapequa 48 village line to the Massapequa Park/Massapequa village line, and 49 proceeding southerly along the Massapequa Park/Massapequa village line 50 to Long Island RR, and proceeding westerly along Long Island RR to the 51 Hempstead/Oyster Bay town line, and proceeding northerly along the 52 Hempstead/Oyster Bay town line to Jerusalem Ave, and proceeding norther-53 ly along Jerusalem Ave to Chain Ln, and proceeding easterly along Chain 54 Ln to Scooter Ln, and proceeding northerly along Scooter Ln to S Dean 55



Assembly Bill No. 9525

## STATE OF NEW YORK

In Assembly. 2012  This bill was duly passed, a majority of all the members elected to the	
· ×	
This bill was duly passed, a majority of all the members elected to the	
Assembly voting in favor thereof, three-fifths being present.	
By order of the Assembly	
M MUL Species	
ACTIN	G
2012 CHAPTER NO	
Senate Bill No.	
CTATE OF NEW YORK	
STATE OF NEW YORK	
In Senate. #AR 1.4. 2012	
This bill was duly passed, a majority of all the Senators elected voting in favor thereof, three-fifths being present.	

By order of the Senate

President

St, and proceeding westerly along S Dean St to Jerusalem Ave, and 1 proceeding northerly along Jerusalem Ave to the point of beginning. 7. Seventh district. In the county of Nassau the town of North Hemp-3 stead, and that part of the town of Hempstead bounded by a line 4 described as follows: Beginning at the point of intersection of the 5 Queens/Nassau county line and Hempstead Tpke, and proceeding northeast-6 along the Queens/Nassau county line to the 7 Hempstead/Hempstead town line, and proceeding easterly along the North 8 Hempstead/Hempstead town line to the North New Hyde Park/New Hyde Park 9 village line, and proceeding southerly along the North New Hyde Park/New 10 Hyde Park village line to the Garden City/New Hyde Park village line, 11 and proceeding westerly along the Garden City/New Hyde Park village line 12 to the New Hyde Park village line, and proceeding westerly along the New 13 Hyde Park village line to the Stewart Manor village line, and proceeding 14 easterly along the Stewart Manor village line to the Garden City/Stewart 15 Manor village line, and proceeding southerly along the Garden 16 City/Stewart Manor village line to the Franklin Square/Stewart Manor 17 village line, and proceeding southerly along the Franklin Square/Stewart 18 Manor village line to Tulip Ave, and proceeding easterly along Tulip Ave 19 to Herman Blvd, and proceeding southerly along Herman Blvd to Lloyd St, 20 and proceeding easterly along Lloyd St to Lexington Ave, and proceeding 21 22 southerly along Lexington Ave to Hempstead Tpke, and proceeding easterly along Hempstead Tpke to the Garden City South/Franklin Square village 23 line, and proceeding easterly along the Garden City South/Franklin 24 Square village line to the West Hempstead/Franklin Square village line, 25 and proceeding southerly along the West Hempstead/Franklin Square 26 village line to Naple Ave, and proceeding westerly along Naple Ave to 27 Claflin Blvd, and proceeding southerly along Claflin Blvd to Rutgers Rd, 28 and proceeding westerly along Rutgers Rd to Campus Rd, and proceeding 29 southerly along Campus Rd to Penn Rd, and proceeding westerly along Penn 30 Rd to Penn Rd extended, and proceeding westerly along Penn Rd extended, 31 to Motts Creek to Swale Rd extended, and proceeding northerly along 32 33 Swale Rd extended to Swale Rd, and proceeding westerly along Swale Rd to Park Ln N, and proceeding northerly along Park Ln N to Seminole Dr, and 34 proceeding easterly along Seminole Dr to Ferngate Dr, and proceeding 35 westerly along Ferngate Dr to Franklin Ave, and proceeding northerly 36 along Franklin Ave to Gavrin Blvd, and proceeding westerly along Gavrin 37 38 Blvd to intersection with Stone Ave, and proceeding southwesterly to intersection with Terry Pl, and proceeding southerly along Terry Pl to G 39 St, and proceeding westerly along G St to the Franklin Square/Elmont 40 village line, and proceeding southerly along the Franklin Square/Elmont 41 village line to I St, and proceeding westerly along I St to Cameron St, 42 and proceeding southerly along Cameron St to L St, and proceeding east-43 44 erly along L St to Porter St, and proceeding southerly along Porter St to M St, and proceeding westerly along M St to Donovan St, and proceed-45 ing southerly along Donovan St to O St, and proceeding easterly along O 46 St to Home St, and proceeding southerly along Home St to N Ascan St, and 47 proceeding southerly along N Ascan St to the North Valley Stream/Elmont 48 49 village line, and proceeding westerly along the North Stream/Elmont village line to Crystal St, and proceeding northerly along 50 Crystal St to Village Ave, and proceeding easterly along Village Ave to 51 52 Cerenzia Blvd, and proceeding northerly along Cerenzia Blvd to Elmont 53 Rd, and proceeding northerly along Elmont Rd to School Rd, and proceeding easterly along School Rd to Hempstead Tpke, and proceeding westerly 54 55 along Hempstead Tpke to Plainfield Ave, and proceeding northerly along Plainfield Ave to Man O War Ave, and proceeding westerly along Man O War



Ave to Citation Ave, and proceeding westerly along Citation Ave to Kelso Ave, and proceeding westerly along Kelso Ave to War Admiral Rd extended, and proceeding northerly along War Admiral Rd extended to War Admiral 3 Rd, and proceeding northerly along War Admiral Rd to Secretariat Ave extended, and proceeding westerly along Secretariat Ave extended to Secretariat Ave, and proceeding westerly along Secretariat Ave to 6 Gallant Fox Rd, and proceeding southerly along Gallant Fox Rd to Hemp-7 stead Tpke, and proceeding westerly along Hempstead Tpke to the point of 8 beginning; and that part of the town of Oyster Bay bounded by a line 9 described as follows: Beginning at the point of intersection of the 10 Jericho/Hicksville village line and the North Hempstead/Oyster Bay town 11 line, and proceeding easterly along the Jericho/Hicksville village line 12 to Libby Ave, and proceeding easterly along Libby Ave to Susan St, and 13 proceeding southerly along Susan St to Bethpage Rd, and proceeding east-14 erly along Bethpage Rd to Twin Lawns Ave, and proceeding northerly along 15 Twin Lawns Ave to Sunset Ave, and proceeding easterly along Sunset Ave to Miller Rd, and proceeding northerly along Miller Rd to David Ave, and 17 proceeding easterly along David Ave to Willfred Blvd, and proceeding southerly along Willfred Blvd to Woodbury Rd, and proceeding westerly 19 along Woodbury Rd to East St, and proceeding southerly along East St to 20 Larch St extended, and proceeding easterly along Larch St extended to 21 Larch St, and proceeding easterly along Larch St to Haverford Rd, and 22 proceeding southerly along Haverford Rd to Spencer St extended, and 23 proceeding westerly along Spencer St extended to Spencer St, and 24 proceeding westerly along Spencer St to Cliff Dr, and proceeding south-25 erly along Cliff Dr to Plainview Rd, and proceeding easterly along 26 Plainview Rd to New South Rd, and proceeding southerly along New South 27 Rd to E Old Country Rd, and proceeding westerly along E Old Country Rd 28 to Long Island RR, and proceeding easterly along Long Island RR to 29 Extension, and proceeding southerly along Extension to Roosevelt Ave, 30 and proceeding westerly along Roosevelt Ave to Broadway, and proceeding 31 northerly along Broadway to W Old Country Rd, and proceeding westerly 32 along W Old Country Rd to Jerusalem Ave, and proceeding southerly along 33 Jerusalem. Ave to S Dean St, and proceeding easterly along S Dean St to 34 Scooter Ln, and proceeding southerly along Scooter Ln to Chain Ln, and 35 proceeding westerly along Chain Ln to Jerusalem Ave, and proceeding 36 southerly along Jerusalem Ave to the Hempstead/Oyster Bay town line, and 37 proceeding westerly along the Hempstead/Oyster Bay town line to the 38 North Hempstead/Oyster Bay town line, and proceeding northerly along the 39 North Hempstead/Oyster Bay town line to the point of beginning. 40 8. Eighth district. In the county of Nassau that part of the town of 41 Hempstead bounded by a line described as follows: Beginning at the point 42 of intersection of the Barnum Island village line and the Long 43 Beach/Hempstead city/town line, and proceeding northerly along the 44 Barnum Island village line to the Oceanside village line, and proceeding 45 easterly along the Oceanside village line to the Oceanside/Baldwin 46 village line, and proceeding northerly along 47 Oceanside/Baldwin Harbor village line to Fishermans Rd extended, and 48 proceeding easterly along Fishermans Rd extended to Fishermans Rd, and 49 proceeding easterly along Fishermans Rd to Grand Ave, and proceeding 50 southerly along Grand Ave to Washington St, and proceeding easterly 51 along Washington St to Schreiber Pl, and proceeding southerly along 52 Schreiber Pl to Mc Kinley St, and proceeding easterly along Mc Kinley St 53 to Western Blvd, and proceeding northerly along Western Blvd to Washing-54 ton St, and proceeding easterly along Washington St to Grand Blvd, and 55 proceeding southerly along Grand Blvd to Hayes St, and proceeding east-



erly along Hayes St to Eastern Pkwy, and proceeding southerly along 1 Eastern Pkwy to Jackson Pl, and proceeding easterly along Jackson Pl to shoreline of Freeport Bay and proceeding northerly along said shoreline 3 to shoreline of Freeport Bay extended, and proceeding northerly along 4 said extension to the Baldwin Harbor/Freeport village line, and proceeding northerly along the Baldwin Harbor/Freeport village line to the 6 Baldwin/Freeport village line, and proceeding northerly along the 7 Baldwin/Freeport village line to Forest Ave, and proceeding northerly 8 along Forest Ave to Barth Dr, and proceeding westerly along Barth Dr to Matheron Ave, and proceeding northerly along Matheron Ave to Barth Dr, 10 and proceeding westerly along Barth Dr to Woodside Ave, and proceeding southerly along Woodside Ave to Grand Ave, and proceeding northerly 12 along Grand Ave to the South Hempstead/Baldwin village line, and 13 proceeding northerly along the South Hempstead/Baldwin village line to 14 the Hempstead/Baldwin village line, and proceeding easterly along the 15 Hempstead/Baldwin village line to the Uniondale/Baldwin village line, 16 and proceeding southerly along the Uniondale/Baldwin village line to the 17 Uniondale/Roosevelt village line, and proceeding easterly along the 18 Uniondale/Roosevelt village line to the Uniondale/North Merrick village 19 line, and proceeding northerly along the Uniondale/North Merrick village 20 line to the East Meadow/North Merrick village line, and proceeding east-21 erly along the East Meadow/North Merrick village line to the East Meadow/North Bellmore village line, and proceeding easterly along the 23 East Meadow/North Bellmore village line to the North Wantagh/North Bellmore village line, and proceeding southerly along the North 25 Wantagh/North Bellmore village line to the North Wantagh/Wantagh village 26 line, and proceeding easterly along the North Wantagh/Wantagh village 27 line to the North Wantagh/Seaford village line, and proceeding easterly 28 along the North Wantagh/Seaford village line to the Oyster Bay/Hempstead 29 town line, and proceeding southerly along the Oyster Bay/Hempstead town 30 line to the Nassau county line, and proceeding westerly along the Nassau 31 county line to eastern boundary of Lido Beach village extended, and 32 proceeding northerly along said extension to the Lido Beach village 33 line, and proceeding northerly along the Lido Beach village line to Lido 34 Beach village line extended, and proceeding northerly along said exten-35 sion to middle of Long Beach Thoroughfare, and proceeding westerly 36 through the middle of Long Beach Thoroughfare to the Long 37 Beach/Hempstead city/town line, and proceeding northerly along the Long 38 Beach/Hempstead city/town line to the point of beginning, that part of 39 the town of Oyster Bay bounded by a line described as follows: Beginning 40 at the point of intersection of the Hempstead/Oyster Bay town line and 41 the Nassau county line, and proceeding northerly along the 42 Hempstead/Oyster Bay town line to Long Island RR, and proceeding easter-43 ly along Long Island RR to the Massapequa/Massapequa Park village line, 44 and iproceeding northerly along the Massapequa/Massapequa Park village 45 line to the North Massapequa/Massapequa Park village line, and proceed-46 ing northerly along the North Massapequa/Massapequa Park village line to 47 the North Massapequa/South Farmingdale village line, and proceeding 48 westerly along the North Massapequa/South Farmingdale village line to 49 the eastern boundary of Massapequa Park, and proceeding northerly along said boundary to Roberts St, and proceeding westerly along Roberts St to 51 Radcliffe Ave, and proceeding easterly along Radcliffe Ave to Woodward 52 Pkwy, and proceeding northerly along Woodward Pkwy to Sullivan Ave, and 53 54 proceeding easterly along Sullivan Ave to Vanderwater St, and proceeding southerly along Vanderwater St to Willard Ave, and proceeding easterly 55 along Willard Ave to Powell St, and proceeding northerly along Powell St 56



to Plitt Ave, and proceeding easterly along Plitt Ave to Main St, and 1 proceeding southerly along Main St to Hazel Ave, and proceeding easterly 2 along Hazel Ave to Arch Ave, and proceeding easterly along Arch Ave to Nancy Dr, and proceeding southerly along Nancy Dr to Carle Ln, and 4 proceeding easterly along Carle In to intersection of Mill Rd and 5 proceeding northerly to the Suffolk/Nassau county line, and proceeding 6 southerly along the Suffolk/Nassau county line to the Nassau county 7 line, and proceeding westerly along the Nassau county line to the point 8 of beginning; and in the county of Suffolk that part of the town of 9 Babylon bounded by a line described as follows: Beginning at the point 10 of intersection of the Huntington/Babylon town line and the 11 Nassau/Suffolk county line, and proceeding easterly along the Huntington/Babylon town line to Willow St, and proceeding southerly 12 13 along Willow St to Perry Ln, and proceeding westerly along Perry Ln to 14 Cornell Dr, and proceeding southerly along Cornell Dr to Lee Ave, and 15 proceeding westerly along Lee Ave to N 18th St, and proceeding southerly 16 along N 18th St to Merritt Ave, and proceeding westerly along Merritt 17 Ave to 22nd St extended, and proceeding easterly along 22nd St extended 18 to Long Island RR, and proceeding westerly along Long Island RR to 26th 19 St extended, and proceeding southerly along 26th St extended to Long 20 Island Ave, and proceeding westerly along Long Island Ave to Little East 21 Neck Rd, and proceeding southerly along Little East Neck Rd to Little 22 East Neck Rd N, and proceeding southerly along Little East Neck Rd N to 23 the West Babylon/Wyandanch village line, and proceeding southerly along 24 the West Babylon/Wyandanch village line to Straight Path, and proceeding 25 southerly along Straight Path to the West Babylon/North Lindenhurst 26 village line, and proceeding easterly along the West Babylon/North 27 Lindenhurst village line to Sunrise Hwy North Service Rd, and proceeding 28 southerly along Sunrise Hwy North Service Rd to Sunrise Hwy, and 29 proceeding southerly along Sunrise Hwy to N Fulton Ave, and proceeding 30 southerly along N Fulton Ave to the North Lindenhurst/Lindenhurst village line, and proceeding easterly along the North 32 Lindenhurst/Lindenhurst village line to N Greene Ave, and proceeding 33 southerly along N Greene Ave to Newark St, and proceeding easterly along 34 Newark St to N Hamilton Ave, and proceeding southerly along N Hamilton Ave to Daniel St, and proceeding westerly along Daniel St to N Greene 36 Ave, and proceeding southerly along N Greene Ave to Byrd St, and 37 proceeding easterly along Byrd St to N Hamilton Ave, and proceeding 38 southerly along N Hamilton Ave to E Hoffman Ave, and proceeding westerly 39 along E Hoffman Ave to N Erie Ave extended and proceeding southerly 40 along N Erie Ave extended to Long Island RR, and proceeding westerly 41 along Long Island RR to S Delaware Ave extended, and proceeding easterly along S Delaware Ave extended to E Hoffman Ave, and proceeding westerly 43 along E Hoffman Ave to S Wellwood Ave, and proceeding northerly along S Wellwood Ave to Long Island RR, and proceeding westerly along Long 45 Island RR to the Lindenhurst/Copiague village line, and proceeding 46 southerly along the Lindenhurst/Copiague village line to the Lindenhurst 47 village line, and proceeding southerly along the Lindenhurst village 48 line to Lindenhurst village line extended, and proceeding southerly 49 along Lindenhurst village line extended to the Gilgo village line, and proceeding westerly along the Gilgo village line to the Gilgo/Amityville 51 village line, and proceeding westerly along the Gilgo/Amityville village line to the Nassau/Suffolk county line, and proceeding northerly along 53 the Nassau/Suffolk county line to the point of beginning. 54 9. Ninth district. In the county of Nassau the city of Long Beach, 55



that part of the town of Hempstead bounded by a line described as

follows: Beginning at the point of intersection of the Queens/Nassau 1 county line and the Nassau county line, and proceeding northerly along 2 the Queens/Nassau county line to Hempstead Tpke, and proceeding easterly along Hempstead Tpke to Gallant Fox Rd, and proceeding northerly along 4 Gallant Fox Rd to Secretariat Ave, and proceeding easterly along Secre-5 tariat Ave to Secretariat Ave extended, and proceeding easterly along 6 Secretariat Ave extended to War Admiral Rd, and proceeding southerly 7 along War Admiral Rd to War Admiral Rd extended, and proceeding souther-8 ly along War Admiral Rd extended to Kelso Ave, and proceeding easterly 9 along Kelso Ave to Citation Ave, and proceeding easterly along Citation 10 Ave to Man O War Ave, and proceeding easterly along Man O War Ave to 11 Plainfield Ave, and proceeding southerly along Plainfield Ave to Hemp-12 stead Tpke, and proceeding easterly along Hempstead Tpke to School Rd, 13 and proceeding westerly along School Rd to Elmont Rd, and proceeding southerly along Elmont Rd to Cerenzia Blvd, and proceeding easterly 15 along Cerenzia Blvd to Village Ave, and proceeding westerly along 16 Village Ave to Crystal St, and proceeding southerly along Crystal St to 17 the Elmont/North Valley Stream village line, and proceeding easterly along the Elmont/North Valley Stream village line to N Ascan St, and 19 proceeding northerly along N Ascan St to Home St, and proceeding north-20 erly along Home St to O St, and proceeding westerly along O St to Dono-21 van St, and proceeding northerly along Donovan St to M St, and proceed-22 ing easterly along M St to Porter St, and proceeding northerly along 23 Porter St to L St, and proceeding westerly along L St to Cameron St, and 24 proceeding northerly along Cameron St to I St, and proceeding easterly 25 along I St to the Elmont/Franklin Square village line, and proceeding 26 northerly along the Elmont/Franklin Square village line to G St, and 27 proceeding easterly along G St to Terry Pl, and proceeding northerly 28 along Terry Pl until midpoint between Bernard St and Gavrin Blvd, and 29 proceeding northeasterly to intersection of Stone Ave with Gavrin Blvd, 30 and proceeding easterly along Gavrin Blvd to Franklin Ave, and proceed-31 ing southerly along Franklin Ave to Ferngate Dr, and proceeding easterly 32 along Ferngate Dr to Seminole Dr, and proceeding westerly along Seminole 33 Dr to Park Ln N, and proceeding southerly along Park Ln N to Swale Rd, 34 and proceeding easterly along Swale Rd to Swale Rd extended, and proceeding southerly along Swale Rd extended to Motts Creek, and 36 proceeding northerly along Motts Creek to Penn Rd extended, and proceed-37 ing easterly along Penn Rd extended to Penn Rd, and proceeding easterly 38 along Penn Rd to Campus Rd, and proceeding northerly along Campus Rd to 39 Rutgers Rd, and proceeding easterly along Rutgers Rd to Claflin Blvd, 40 41 and proceeding northerly along Claflin Blvd to Naple Ave, and proceeding easterly along Naple Ave to the Franklin Square/West Hempstead village 42 43 line, and proceeding northerly along the Franklin Square/West Hempstead village line to the Garden City South/West Hempstead village line, and 44 proceeding easterly along the Garden City South/West Hempstead village 45 line to the Garden City/West Hempstead village line, and proceeding 46 northerly along the Garden City/West Hempstead village line to the 47 Hempstead/West Hempstead village line, and proceeding southerly along 48 the Hempstead/West Hempstead village line to Hempstead Ave, and proceed-49 ing westerly along Hempstead Ave to Long Island RR extended, and 50 proceeding southerly along Long Island RR extended to Long Island RR, 51 and proceeding southerly along Long Island RR to Woodfield Rd, and 52 proceeding southerly along Woodfield Rd to the Lakeview/West Hempstead 53 54 village line, and proceeding westerly along the Lakeview/West Hempstead village line to the Malverne Park Oaks/West Hempstead village line, and 55 56 proceeding westerly along the Malverne Park Oaks/West Hempstead village



A. 9525 166 S. 6696

line to Hempstead Ave, and proceeding southerly along Hempstead Ave to Atlas Ave, and proceeding westerly along Atlas Ave to Seele Ct, and proceeding northerly along Seele Ct to Gerard Ave W, and proceeding 3 westerly along Gerard Ave W to the Malverne Park Oaks/Malverne village 4 line, and proceeding southerly along the Malverne Park Oaks/Malverne 5 village line to Ocean Ave, and proceeding southerly along Ocean Ave to the Lynbrook/Rockville Centre village line, and proceeding easterly 7 Lynbrook/Rockville Centre village line 8 Lakeview/Rockville Centre village line, and proceeding northerly along 9 the Lakeview/Rockville Centre village line to the Lakeview/South Hemp-10 stead village line, and proceeding northerly along the Lakeview/South 11 Hempstead village line to the West Hempstead/South Hempstead village 12 line, and proceeding northerly along the West Hempstead/South Hempstead 13 village line to the Hempstead/South Hempstead village line, and proceed-14 ing easterly along the Hempstead/South Hempstead village line to the 15 Baldwin/South Hempstead village line, and proceeding southerly along the 16 Baldwin/South Hempstead village line to Grand Ave, and proceeding south-17 erly along Grand Ave to Woodside Ave, and proceeding northerly along 18 Woodside Ave to Barth Dr, and proceeding easterly along Barth Dr to 19 Matheron Ave, and proceeding southerly along Matheron Ave to Barth Dr, 20 and proceeding easterly along Barth Dr to Forest Ave, and proceeding southerly along Forest Ave to the Freeport/Baldwin village line, and 22 proceeding southerly along the Freeport/Baldwin village line to the 23 Freeport/Baldwin Harbor village line, and proceeding southerly along the 24 Freeport/Baldwin Harbor village line to shoreline of Freeport Bay 25 extended, and proceeding southerly along said extension to the shoreline 26 of Freeport Bay, and proceeding southerly along shoreline to Jackson Pl, 27 and proceeding westerly along Jackson Pl to Eastern Pkwy, and proceeding 28 northerly along Eastern Pkwy to Hayes St, and proceeding westerly along 29 Hayes St to Grand Blvd, and proceeding northerly along Grand Blvd to 30 Washington St, and proceeding westerly along Washington St to Western 31 Blvd, and proceeding southerly along Western Blvd to Mc Kinley St, and 32 proceeding westerly along Mc Kinley St to Schreiber Pl, and proceeding 33 northerly along Schreiber Pl to Washington St, and proceeding westerly 34 along Washington St to Grand Ave, and proceeding northerly along Grand 35 Ave to Fishermans Rd, and proceeding westerly along Fishermans Rd to 36 Fishermans Rd extended, and proceeding westerly along Fishermans Rd 37 extended to the Baldwin Harbor/Oceanside village line, and proceeding 38 southerly along the Baldwin Harbor/Oceanside village line to the Ocean-39 side village line, and proceeding southerly along the Oceanside village 40 line to the Barnum Island village line, and proceeding southerly along 41 the Barnum Island village line to the Long Beach city/Hempstead town 42 line, and proceeding westerly along the Long Beach city/Hempstead town 43 line to middle of Long Beach Thoroughfare, and proceeding easterly 44 through the middle of Long Beach Thoroughfare to the intersection with 45 Jones Inlet, and proceeding southerly along the eastern boundary of Lido 46 Beach village line extended to the Lido Beach village line, and proceed-47 ing southerly along the Lido Beach village line to the eastern boundary 48 of Lido Beach village line extended, and proceeding southerly along said 49 extension to the Nassau county line, and proceeding westerly along the 50 Nassau county line to the point of beginning. 52

10. Tenth district. In the county of Queens that portion bounded by a line described as follows: Beginning at the point of intersection of Jamaica Ave and Woodhaven Blvd, and proceeding easterly along Jamaica Ave to 101st St, and proceeding northerly along 101st St to 85th Rd, and proceeding westerly along 85th Rd to 101st St southbound, and proceeding

53

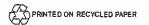
54

55

56



northerly along 101st St southbound to Park Ln S, and proceeding easter-1 2 ly along Park Ln S\_to 104th St, and proceeding southerly along 104th St to 86th Ave, and proceeding easterly along 86th Ave to 108th St, and 3 4 proceeding southerly along 108th St to Jamaica Ave, and proceeding east-5 erly along Jamaica Ave to 110th St, and proceeding northerly along 110th 6 St to 86th Ave, and proceeding easterly along 86th Ave to 112th St, and 7 proceeding northerly along 112th St to 85th Ave, and proceeding easterly 8 along 85th Ave to 113th St, and proceeding northerly along 113th St to 84th Ave, and proceeding easterly along 84th Ave to 118th St, and 9 proceeding southerly along 118th St to 85th Ave, and proceeding westerly 10 along 85th Ave to 117th St, and proceeding southerly along 117th St to 11 Babbage St, and proceeding easterly along Babbage St to Hillside Ave, 12 and proceeding easterly along Hillside Ave to 119th St, and proceeding 13 southerly along 119th St to Atlantic Ave, and proceeding easterly along 14 15 Atlantic Ave to Long Island RR, and proceeding easterly along Long Island RR to Van Wyck Expy southbound, and proceeding northerly along 16 17 Van Wyck Expy southbound to Long Island RR, and proceeding easterly along Long Island RR to Van Wyck Expy northbound, and proceeding north-18 19 erly along Van Wyck Expy northbound to Archer Ave, and proceeding easterly along Archer Ave to 144th Pl, and proceeding northerly along 144th 20 21 Pl to 91st Ave, and proceeding easterly along 91st Ave to 146th St, and 22 proceeding northerly along 146th St to Jamaica Ave, and proceeding easterly along Jamaica Ave to 150th St, and proceeding southerly along 150th 23 St to Liberty Ave, and proceeding easterly along Liberty Ave to Tucker-24 ton St, and proceeding southerly along Tuckerton St to Tuckerton St 25 26 extended, and proceeding southerly along Tuckerton St extended to South 27 Rd, and proceeding southerly along South Rd to Sutphin Blvd, and proceeding westerly along Sutphin Blvd to 106th Ave, and proceeding 28 29 southerly along 106th Ave to Pinegrove St, and proceeding easterly along 30 Pinegrove St to 107th Ave, and proceeding northerly along 107th Ave to Princeton St, and proceeding easterly along Princeton St to Lakewood 31 32 Ave, and proceeding northerly along Lakewood Ave to Liverpool St, and 33 proceeding easterly along Liverpool St to Arlington Ter, and proceeding easterly along Arlington Ter to Sutphin Blvd, and proceeding northerly 34 35 along Sutphin Blvd to 108th Ave, and proceeding easterly along 108th Ave to Guy R Brewer Blvd, and proceeding southerly along Guy R Brewer Blvd 36 37 to Foch Blvd, and proceeding easterly along Foch Blvd to Merrick Blvd, 38 and proceeding easterly along Merrick Blvd to Belknap St, and proceeding 39 southerly along Belknap St to Southgate Plz, and proceeding southerly 40 along Southgate Plz to 140th Ave, and proceeding westerly along 140th 41 Ave to Edgewood Ave, and proceeding easterly along Edgewood Ave to 184th 42 St, and proceeding southerly along 184th St to 144th Ave, and proceeding easterly along 144th Ave to Springfield Blvd, and proceeding southerly 43 44 along Springfield Blvd to N Conduit Ave, and proceeding easterly along N 45 Conduit Ave to Belt Pkwy (Southern Pkwy) Exit westbound, and proceeding easterly along Belt Pkwy (Southern Pkwy) Exit westbound to Belt Pkwy 46 47 (Southern Pkwy), and proceeding easterly along Belt Pkwy (Southern Pkwy) 48 to 225th St, and proceeding southerly along 225th St to S Conduit Ave, 49 and proceeding easterly along S Conduit Ave to the Nassau/Queens county 50 line, and proceeding southerly along the Nassau/Queens county line to Redfern Ave, and proceeding westerly along Redfern Ave to Nameoke St, 51 52 and proceeding easterly along Nameoke St to Brunswick Ave, and proceed-53 ing northerly along Brunswick Ave to Minton St, and proceeding easterly 54 along Minton St to Central Ave, and proceeding northerly along Central 55 Ave to Beach 12th St, and proceeding southerly along Beach 12th St to 56 Channing Rd, and proceeding westerly along Channing Rd to Neilson St,



and proceeding southerly along Neilson St to Dinsmore Ave, and proceeding easterly along Dinsmore Ave to Beach 12th St, and proceeding south-2 erly along Beach 12th St to Dinsmore Ave, and proceeding easterly along Dinsmore Ave to Rose St, and proceeding southerly along Rose St to Cornaga Ave, and proceeding westerly along Cornaga Ave to Gateway Blvd, and proceeding southerly along Gateway Blvd to Mott Ave, and proceeding 6 southerly along Mott Ave to Caffrey Ave, and proceeding easterly along 7 Caffrey Ave to Beach 9th St, and proceeding southerly along Beach 9th St 8 to Lanett Ave, and proceeding westerly along Lanett Ave to Beach 12th 9 St, and proceeding southerly along Beach 12th St to Heyson Rd, and 10 proceeding westerly along Heyson Rd to Beach 15th St, and proceeding 11 northerly along Beach 15th St to New Haven Ave, and proceeding northerly along New Haven Ave to Caffrey Ave, and proceeding southerly along 13 Caffrey Ave to Brookhaven Ave, and proceeding westerly along Brookhaven Ave to Beach 19th St, and proceeding southerly along Beach 19th St to 15 Seagirt Blvd, and proceeding westerly along Seagirt Blvd to an unnamed road midway between Crest Rd and Beach 20th St, and proceeding southerly 17 along said road to Boardwalk, and proceeding westerly along Boardwalk to 18 Beach 32nd St, and proceeding northerly along Beach 32nd St to Seagirt 19 Blvd, and proceeding westerly along Seagirt Blvd to Beach 34th St, and 20 proceeding westerly along Beach 34th St to Rockaway Fwy, and proceeding 21 westerly along Rockaway Fwy to Beach 38th St, and proceeding northerly 22 along Beach 38th St to Rockaway Beach Blvd (Joseph Alcamo Blvd), and 23 proceeding westerly along Rockaway Beach Blvd (Joseph Alcamo Blvd) to 24 Beach 40th St, and proceeding southerly along Beach 40th St to Rockaway 25 Fwy, and proceeding westerly along Rockaway Fwy to Rockaway Beach Blvd 26 (Joseph Alcamo Blvd), and proceeding westerly along Rockaway Beach Blvd 27 (Joseph Alcamo Blvd) to Beach 56th St, and proceeding southerly along 28 Beach 56th St to Boardwalk, and proceeding westerly along Boardwalk to 29 Beach 60th St extended, and proceeding northerly along Beach 60th St 30 extended to Beach Front Rd, and proceeding westerly along Beach Front Rd 31 to Beach 62nd St, and proceeding northerly along Beach 62nd St to Rocka-32 way Fwy, and proceeding westerly along Rockaway Fwy to Beach 74th St, 33 and proceeding southerly along Beach 74th St to Rockaway Beach Blvd 34 (Joseph Alcamo Blvd), and proceeding westerly along Rockaway Beach Blvd 35 (Joseph Alcamo Blvd) to Beach 91st St, and proceeding southerly along 36 Beach 91st St to Holland Ave, and proceeding westerly along Holland Ave 37 to Beach 94th St, and proceeding southerly along Beach 94th St to Shore 38 Front Pkwy, and proceeding westerly along Shore Front Pkwy to Beach 99th 39 St, and proceeding northerly along Beach 99th St to Rockaway Beach Blvd 40 (Joseph Alcamo Blvd), and proceeding westerly along Rockaway Beach Blvd 41 (Joseph Alcamo Blvd) to Beach 100th St, and proceeding northerly along 42 Beach 100th St to Beach Channel Dr, and proceeding easterly along Beach 43 Channel Dr to Beach 98th St, and proceeding southerly along Beach 98th Sti to Rockaway Fwy, and proceeding easterly along Rockaway Fwy to Cross 45 Bay Blvd, and proceeding northerly along Cross Bay Blvd to Cross Bay 46 Bridge, and proceeding northerly along Cross Bay Bridge to boundary of 47 the Jamaica Bay Wildlife Refuge, and proceeding generally northerly 48 along said boundary to its intersection with eastern shoreline of 49 Ruler's Bar Hassock, and proceeding northerly along said shoreline to 50 New York City Transit Authority RR, and proceeding northerly along New York City Transit Authority RR to N Conduit Ave, and proceeding easterly 52 along N Conduit Ave to 150th Ave, and proceeding westerly along 150th Ave to 120th St, and proceeding northerly along 120th St to 149th Ave, 54 and proceeding westerly along 149th Ave to 119th St, and proceeding 55 northerly along 119th St to 135th Ave, and proceeding westerly along 56



135th Ave to 116th St, and proceeding northerly along 116th St to 133rd Ave, and proceeding westerly along 133rd Ave to 114th Pl, and proceeding southerly along 114th Pl to 135th Ave, and proceeding westerly along 3 135th Ave to 114th St, and proceeding northerly along 114th St to Rocka-4 way Blvd, and proceeding westerly along Rockaway Blvd to 111th St, and 5 proceeding northerly along 111th St to 111th Ave, and proceeding westerly along 111th Ave to 110th St, and proceeding southerly along 110th St 7 to Rockaway Blvd, and proceeding westerly along Rockaway Blvd to 101st 8 St, and proceeding northerly along 101st St to Liberty Ave, and proceed-9 ing easterly along Liberty Ave to 104th St, and proceeding northerly 10 along 104th St to 101st Ave, and proceeding westerly along 101st Ave to 11 100th St, and proceeding northerly along 100th St to 97th Ave, and 12 proceeding westerly along 97th Ave to 95th St, and proceeding northerly 13 along 95th St to Woodhaven Blvd, and proceeding westerly along Woodhaven 14 Blvd to the point of beginning. 15

21

11. Eleventh district. In the county of Queens that portion bounded by 16 a line described as follows: Beginning at the point of intersection of 17 the Bronx/Queens county line and the southeastern shoreline of Rikers 18 Island, and proceeding northerly, thence easterly along the Bronx/Queens 19 county line to the Nassau/Queens county line, and proceeding southerly 20 along the Nassau/Queens county line to Jamaica Ave, and proceeding southerly along Jamaica Ave to 222nd St, and proceeding northerly along 22 222nd St to 93rd Ave, and proceeding easterly along 93rd Ave to 224th 23 St, and proceeding northerly along 224th St to Fairbury Ave, and 24 proceeding westerly along Fairbury Ave to Winchester Blvd, and proceed-25 ing northerly along Winchester Blvd to Davenport Ave, and proceeding 26 westerly along Davenport Ave to 221st St, and proceeding northerly along 27 221st St to 92nd Ave, and proceeding westerly along 92nd Ave to Spring-28 field Blvd, and proceeding northerly along Springfield Blvd to 90th Ave, 29 and proceeding easterly along 90th Ave to 220th St, and proceeding 30 southerly along 220th St to 91st Rd, and proceeding easterly along 91st 31 Rd to 221st St, and proceeding northerly along 221st St to Braddock Ave, 32 and proceeding easterly along Braddock Ave to Billings St, and proceed-33 ing northerly along Billings St to 88th Ave, and proceeding easterly 34 along 88th Ave to Winchester Blvd, and proceeding northerly along 35 Winchester Blvd to 87th Ave, and proceeding westerly along 87th Ave to 231st St, and proceeding-northerly along 231st St to Hillside Ave, and 37 proceeding easterly along Hillside Ave to 232nd St, and proceeding 38 northerly along 232nd St to Seward Ave, and proceeding westerly along 39 Seward Ave to 229th St, and proceeding northerly along 229th St to 40 Stronghurst Ave, and proceeding northerly along Stronghurst Ave to Union 41 Tpke, and proceeding easterly along Union Tpke to Winchester Blvd, and 42 proceeding southerly along Winchester Blvd to Hillside Ave, and proceed-43 ing easterly along Hillside Ave to 240th St, and proceeding northerly 44 along 240th St to eastern boundary of the Creedmoor Psychiatric Center, 45 and proceeding northerly along said boundary to Union Tpke, and proceed-46 ing easterly along Union Tpke to Cross Island Pkwy, and proceeding 47 westerly along Cross Island Pkwy to Grand Central Pkwy westbound, and 48 proceeding westerly along Grand Central Pkwy westbound to 86th Ave, and 49 proceeding southerly along 86th Ave to 86th Rd, and proceeding southerly 50 along 86th Rd to 212th St, and proceeding northerly along 212th St to 51 86th Ave, and proceeding westerly along 86th Ave to Hollis Court Blvd, 52 and proceeding westerly along Hollis Court Blvd to 85th Ave extended, 53 and proceeding westerly along 85th Ave extended to I-295 southbound, and 54 proceeding southerly along I-295 southbound to Grand Central Pkwy west-55 bound entrance ramp, and proceeding southerly, thence westerly along 56

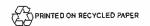


said ramp to intersection with Grand Central Pkwy eastbound ramp, and proceeding westerly along said ramp to McLaughlin Ave, and proceeding westerly along McLaughlin Ave to Epsom Crse, and proceeding southerly along Epsom Crse to Francis Lewis Blvd, and proceeding northerly along Francis Lewis Blvd to McLaughlin Ave, and proceeding westerly along McLaughlin Ave to Sutro St, and proceeding southerly along Sutro St to 6 Epsom Crse, and proceeding westerly along Epsom Crse to McLaughlin Ave, 7 and proceeding westerly along McLaughlin Ave to Pinto St, and proceeding southerly along Pinto St to Keno Ave, and proceeding easterly along Keno 9 Ave to Marengo St, and proceeding southerly along Marengo St to Pompeii 10 Ave, and proceeding southerly along Pompeii Ave to Dunton Ave, and 11 proceeding westerly along Dunton Ave to Clio St, and proceeding norther-12 ly along Clio St to Salerno Ave, and proceeding westerly along Salerno 13 Ave to Palermo St, and proceeding southerly along Palermo St to Palo 14 Alto Ave, and proceeding westerly along Palo Alto Ave to 87th Rd, and 15 proceeding westerly along 87th Rd to Chevy Chase St, and proceeding 16 northerly along Chevy Chase St to Henley Rd, and proceeding easterly 17 along Henley Rd to 188th St, and proceeding northerly along 188th St to 18 Cambridge Rd, and proceeding westerly along Cambridge Rd to Somerset Rd, 19 and proceeding southerly along Somerset Rd to Henley Rd, and proceeding 20 westerly along Henley Rd to Avon St, and proceeding southerly along Avon 21 St to Hillside Ave, and proceeding easterly along Hillside Ave to 188th 22 St, and proceeding southerly along 188th St to 89th Ave, and proceeding 23 westerly along 89th Ave to 186th St, and proceeding southerly along 24 186th St to 90th Ave, and proceeding westerly along 90th Ave to 184th Pl, and proceeding southerly along 184th Pl to Jamaica Ave, and proceed-26 ing westerly along Jamaica Ave to 179th St, and proceeding northerly 27 along 179th St to 90th Ave, and proceeding easterly along 90th Ave to 28 179th Pl, and proceeding northerly along 179th Pl to Hillside Ave, and 29 proceeding easterly along Hillside Ave to Midland Pkwy, and proceeding 30 northerly along Midland Pkwy to Wexford Ter, and proceeding westerly 31 along Wexford Ter to Edgerton Blvd, and proceeding northerly along 32 Edgerton Blvd to Dalny Rd, and proceeding easterly along Dalny Rd to 33 Radnor St, and proceeding northerly along Radnor St to Henley Rd, and 34 proceeding westerly along Henley Rd to Midland Pkwy, and proceeding 35 northerly along Midland Pkwy to Grand Central Pkwy eastbound, and 36 proceeding westerly along Grand Central Pkwy eastbound to Edgerton Blvd, 37 and proceeding southerly along Edgerton Blvd to Croydon Rd, and proceed-38 ing westerly along Croydon Rd to Mayfield Rd, and proceeding southerly 39 along Mayfield Rd to Kendrick Pl, and proceeding easterly along Kendrick 40 Pl to Henley Rd, and proceeding southerly along Henley Rd to Devonshire 41 Rd, and proceeding easterly along Devonshire Rd to Dalny Rd, and 42 proceeding southerly along Dalny Rd to Highland Ave, and proceeding 43 westerly along Highland Ave to Ava Pl, and proceeding northerly along 44 Ava Pl to Henley Rd, and proceeding westerly along Henley Rd to Kingston 45 Pl, and proceeding southerly along Kingston Pl to Wexford Ter, and 46 proceeding westerly along Wexford Ter to Hillside Ave, and proceeding 47 westerly along Hillside Ave to 172nd St, and proceeding southerly along 48 172nd St to 90th Ave, and proceeding westerly along 90th Ave to 169th 49 St, and proceeding southerly along 169th St to Jamaica Ave, and proceed-50 ing easterly along Jamaica Ave to 170th St, and proceeding southerly along 170th St to Douglas Ave, and proceeding westerly along Douglas Ave 52 to 168th St, and proceeding northerly along 168th St to 93rd Ave, and proceeding easterly along 93rd Ave to 168th Pl, and proceeding northerly along 168th Pl to Jamaica Ave, and proceeding westerly along Jamaica Ave 55 to 168th St, and proceeding northerly along 168th St to 90th Ave, and 56



S. 6696 171 A. 9525

proceeding westerly along 90th Ave to Merrick Blvd, and proceeding 1 northerly along Merrick Blvd to 89th Ave, and proceeding easterly along 89th Ave to 169th St, and proceeding northerly along 169th St to 88th 3 Ave, and proceeding westerly along 88th Ave to 168th St, and proceeding 4 northerly along 168th St to Hillside Ave, and proceeding westerly along 5 Hillside Ave to 167th St, and proceeding northerly along 167th St to 6 Gothic Dr, and proceeding easterly along Gothic Dr to 168th Pl, and 7 proceeding southerly along 168th Pl to Highland Ave, and proceeding 8 easterly along Highland Ave to 169th St, and proceeding northerly along 9 169th St to 84th Ave, and proceeding westerly along 84th Ave to 164th 10 St, and proceeding southerly along 164th St to 85th Ave, and proceeding 11 westerly along 85th Ave to 162nd St, and proceeding southerly along 12 162nd St to Normal Rd, and proceeding southerly along Normal Rd to 13 Parsons Blvd, and proceeding southerly along Parsons Blvd to Hillside 14 Ave, and proceeding easterly along Hillside Ave to 160th St, and 15 proceeding southerly along 160th St to 88th Ave, and proceeding westerly 16 along 88th Ave to 148th St, and proceeding northerly along 148th St to 17 Hillside Ave, and proceeding westerly along Hillside Ave to Sutphin 18 Blvd, and proceeding southerly along Sutphin Blvd to 88th Ave, and 19 proceeding westerly along 88th Ave to 144th St, and proceeding northerly 20 along 144th St to 88th Ave, and proceeding westerly along 88th Ave to 21 139th St, and proceeding northerly along 139th St to Hillside Ave, and 22 proceeding westerly along Hillside Ave to Van Wyck Exwy Service Rd 23 northbound, and proceeding northerly along Van Wyck Exwy Service Rd 24 northbound to 87th Ave, and proceeding easterly along 87th Ave to Queens 25 Blvd, and proceeding northerly along Queens Blvd to 86th Rd, and 26 proceeding easterly along 86th Rd to 139th St, and proceeding northerly 27 along 139th St to 86th Ave, and proceeding easterly along 86th Ave to 28 143rd St, and proceeding southerly along 143rd St to 87th Ave, and 29 proceeding easterly along 87th Ave to 144th St, and proceeding southerly 30 along 144th St to 87th Rd, and proceeding easterly along 87th Rd to 31 148th St, and proceeding northerly along 148th St to 86th Ave, and 32 proceeding easterly along 86th Ave to 150th St, and proceeding northerly 33 along 150th St to 85th Dr, and proceeding easterly along 85th Dr to 34 151st St, and proceeding northerly along 151st St to 85th Ave, and 35 proceeding westerly along 85th Ave to 148th St, and proceeding northerly along 148th St to 84th Dr. and proceeding westerly along 84th Dr to 37 Smedley St, and proceeding northerly along Smedley St to 84th Rd, and 38 proceeding westerly along 84th Rd to Daniels St, and proceeding norther-39 ly along Daniels St to 84th Ave, and proceeding easterly along 84th Ave 40 to Smedley St, and proceeding northerly along Smedley St to Grand 41 Central Pkwy eastbound, and proceeding easterly along Grand Central Pkwy 42 eastbound to Parsons Blvd, and proceeding northerly along Parsons Blvd 43 to Goethals Ave, and proceeding easterly along Goethals Ave to 164th Pl, 44 and proceeding southerly along 164th Pl to 82nd Rd, and proceeding east-45 erly along 82nd Rd to 168th St, and proceeding southerly along 168th St 46 to Grand Central Pkwy westbound, and proceeding easterly along Grand 47 Central Pkwy westbound to Edgerton Rd extended, and northerly along 48 Edgerton Rd extended to Grand Central Pkwy westbound, and proceeding 49 westerly along Grand Central Pkwy westbound to Utopia Pkwy, and proceed-50 ing northerly along Utopia Pkwy to 76th Ave, and proceeding westerly 51 along 76th Ave to 173rd St, and proceeding southerly along 173rd St to 52 Union Tpke, and proceeding westerly along Union Tpke to 172nd St, and 53 proceeding northerly along 172nd St to 76th Ave, and proceeding westerly 54 along 76th Ave to 169th St, and proceeding southerly along 169th St to 55 77th Rd, and proceeding westerly along 77th Rd to 167th St, and proceed-56



S. 6696 A. 9525

ing northerly along 167th St to 76th Ave, and proceeding westerly along 1 76th Ave to 164th St, and proceeding northerly along 164th St to 75th 2 Rd, and proceeding westerly along 75th Rd to 162nd St, and proceeding 3 northerly along 162nd St to 72nd Ave, and proceeding easterly along 72nd 4 Ave to 166th St, and proceeding northerly along 166th St to 71st Ave, 5 and proceeding easterly along 71st Ave to 167th St, and proceeding 6 northerly along 167th St to 69th Ave, and proceeding easterly along 69th 7 Ave to 168th St, and proceeding northerly along 168th St to 67th Ave, 8 and proceeding easterly along 67th Ave to 173rd St, and proceeding 9 southerly along 173rd St to 69th Ave, and proceeding easterly along 69th 10 Ave to Fresh Meadow Ln, and proceeding northerly along Fresh Meadow Ln to 67th Ave, and proceeding easterly along 67th Ave to 180th St, and 12 proceeding northerly along 180th St to 65th Ave, and proceeding easterly 13 along 65th Ave to 181st St, and proceeding southerly along 181st St to 14 67th Ave, and proceeding easterly along 67th Ave to 183rd St, and proceeding southerly along 183rd St to 69th Ave, and proceeding easterly 16 along 69th Ave to 185th St, and proceeding northerly along 185th St to 17 64th Ave, and proceeding easterly along 64th Ave to 188th St, and 18 proceeding easterly along 188th St to 64th Ave, and proceeding easterly 19 along 64th Ave to 64th Cir, and proceeding northerly along 64th Cir to 20 64th Ave, and proceeding easterly along 64th Ave to 65th Cres, and 21 proceeding southerly along 65th Cres to 67th Ave, and proceeding wester-22 ly along 67th Ave to 197th St, and proceeding southerly along 197th St 23 to 73rd Ave, and proceeding easterly along 73rd Ave to 210th St, and 24 proceeding northerly along 210th St to 67th Ave, and proceeding easterly 25 along 67th Ave to 212th St, and proceeding southerly along 212th St to 26 69th Ave, and proceeding easterly along 69th Ave to Bell Blvd, and 27 proceeding northerly along Bell Blvd to 67th Ave, and proceeding easter-28 ly along 67th Ave to Springfield Blvd, and proceeding northerly along 29 Springfield Blvd to 64th Ave, and proceeding easterly along 64th Ave to 223rd Pl, and proceeding southerly along 223rd Pl to 65th Ave, and 31 proceeding easterly along 65th Ave to 224th St, and proceeding southerly 32 along 224th St to 67th Ave, and proceeding easterly along 67th Ave to 33 Cloverdale Blvd, and proceeding southerly along Cloverdale Blvd to 69th 34 Ave, and proceeding westerly along 69th Ave to Springfield Blvd, and 35 proceeding southerly along Springfield Blvd to Long Island Motor Pkwy, 36 and proceeding easterly along Long Island Motor Pkwy to Cloverdale Blvd, 37 and proceeding northerly along Cloverdale Blvd to 73rd Ave, and proceed-38 ing easterly along 73rd Ave to 230th St, and proceeding northerly along 39 230th St to northwestern boundary of Alley Pond Park, and proceeding 40 easterly, thence northerly along said boundary to 233rd St, and proceed-41 ing northerly along 233rd St to E Hampton Blvd, and proceeding northerly 42 along E Hampton Blvd to Horace Harding Blvd westbound, and proceeding 43 westerly along Horace Harding Blvd westbound to 228th St, and proceeding 44 northerly along 228th St to 57th Rd, and proceeding westerly along 57th 45 Rd to Cloverdale Blvd, and proceeding northerly along Cloverdale Blvd to 46 57th Ave, and proceeding easterly along 57th Ave to 230th St, and 47 proceeding southerly along 230th St to 57th Rd, and proceeding easterly 48 along 57th Rd to E Hampton Blvd, and proceeding northerly along E Hamp-49 ton Blvd to Horatio Pkwy, and proceeding westerly along Horatio Pkwy to 50 53rd Ave, and proceeding southerly along 53rd Ave to 229th St, and 51 proceeding southerly along 229th St to 56th Ave, and proceeding westerly 52 along 56th Ave to Cloverdale Blvd, and proceeding northerly along 53 Cloverdale Blvd to 46th Ave, and proceeding westerly along 46th Ave to 54 220th Pl, and proceeding northerly along 220th Pl to Northern Blvd, and 55 proceeding westerly along Northern Blvd to Springfield Blvd, 56



proceeding southerly along Springfield Blvd to 46th Ave, and proceeding westerly along 46th Ave to 217th St, and proceeding southerly along 2 217th St to 47th Ave, and proceeding easterly along 47th Ave to Spring-3 field Blvd, and proceeding southerly along Springfield Blvd to 56th Ave, 4 and proceeding westerly along 56th Ave to 218th St, and proceeding 5 southerly along 218th St to 58th Ave, and proceeding westerly along 58th 6 Ave to 217th St, and proceeding southerly along 217th St to Horace Hard-7 ing Blvd westbound, and proceeding westerly along Horace Harding Blvd 8 westbound to Underhill Ave, and proceeding westerly along Underhill Ave 9 to 196th Pl, and proceeding northerly along 196th Pl to 56th Ave, and 10 proceeding westerly along 56th Ave to 195th St, and proceeding northerly 11 along 195th St to 53rd Ave, and proceeding westerly along 53rd Ave to 12 192nd St, and proceeding northerly along 192nd St to 50th Ave, and 13 proceeding easterly along 50th Ave to 193rd St, and proceeding northerly 14 along 193rd St to 48th Ave, and proceeding westerly along 48th Ave to 15 189th St, and proceeding southerly along 189th St to 50th Ave, and 16 proceeding westerly along 50th Ave to 188th St, and proceeding southerly 17 along 188th St to Peck Ave, and proceeding westerly along Peck Ave to 18 50th Ave, and proceeding westerly along 50th Ave to 185th St, and 19 proceeding southerly along 185th St to 56th Ave, and proceeding westerly 20 along 56th Ave to Utopia Pkwy, and proceeding northerly along Utopia 21 Pkwy to 50th Ave, and proceeding westerly along 50th Ave to Fresh Meadow 22 Ln, and proceeding southerly along Fresh Meadow Ln to 59th Ave, and 23 proceeding easterly along 59th Ave to 174th St, and proceeding southerly 24 along 174th St to Horace Harding Blvd westbound, and proceeding westerly 25 along Horace Harding Blvd westbound to 163rd St, and proceeding norther-26 ly along 163rd St to Booth Memorial Ave, and proceeding westerly along 27 Booth Memorial Ave to Kissena Blvd, and proceeding northerly along 28 Kissena Blvd to Rose Ave, and proceeding easterly along Rose Ave to Oak 29 Ave, and proceeding easterly along Oak Ave to 163rd St, and proceeding 30 northerly along 163rd St to Laburnum Ave, and proceeding westerly along 31 Laburnum Ave to 162nd St, and proceeding northerly along 162nd St to 32 46th Ave, and proceeding westerly along 46th Ave to 161st St, and 33 proceeding northerly along 161st St to 45th Ave, and proceeding easterly 34 along 45th Ave to 162nd St, and proceeding northerly along 162nd St to 35 43rd Ave, and proceeding easterly along 43rd Ave to 164th St, and 36 proceeding northerly along 154th St to Sanford Ave, and proceeding east-37 erly along Sanford Ave to 165th St, and proceeding northerly along 165th 38 St to Station Rd, and proceeding easterly along Station Rd to 167th St 39 extended, and proceeding northerly along 167th St extended to Depot Rd, 40 and proceeding easterly along Depot Rd to 170th St, and proceeding 41 northerly along 170th St to Crocheron Ave, and proceeding westerly along 42 Crocheron Ave to 162nd St, and proceeding northerly along 162nd St to 43 35th Ave, and proceeding westerly along 35th Ave to 161st St, and 44 proceeding southerly along 161st St to Northern Blvd, and proceeding 45 westerly along Northern Blvd to 158th St, and proceeding northerly along 46 158th St to 35th Ave, and proceeding westerly along 35th Ave to 154th 47 St, and proceeding southerly along 154th St. to Northern Blvd, and 48 proceeding westerly along Northern Blvd to Murray St, and proceeding 49 northerly along Murray St to 35th Ave, and proceeding easterly along 50 35th Ave to 153rd St, and proceeding northerly along 153rd St to 34th 51 Ave, and proceeding westerly along 34th Ave to 150th St, and proceeding 52 northerly along 150th St to 32nd Ave, and proceeding westerly along 32nd 53 Ave to 149th St, and proceeding northerly along 149th St to 29th Ave, 54 and proceeding westerly along 29th Ave to 146th St, and proceeding 55 southerly along 146th St to 29th Rd, and proceeding westerly along 29th



Rd to Parsons Blvd, and proceeding northerly along Parsons Blvd to 29th 1 Ave, and proceeding westerly along 29th Ave to Union St, and proceeding southerly along Union St to 31st Dr, and proceeding westerly along 31st 3 Dr to 138th St, and proceeding northerly along 138th St to 31st Rd, and 4 proceeding westerly along 31st Rd to Linden Pl, and proceeding southerly 5 along Linden Pl to Latimer Pl, and proceeding easterly along Latimer Pl 6 to 137th St, and proceeding northerly along 137th St to 32nd Ave, and 7 proceeding easterly along 32nd Ave to Leavitt St, and proceeding south-8 erly along Leavitt St to 34th Ave, and proceeding easterly along 34th 9 Ave to Union St, and proceeding southerly along Union St to 34th Rd, and 10 proceeding westerly along 34th Rd to Leavitt St, and proceeding souther-11 ly along Leavitt St to 35th Ave, and proceeding westerly along 35th Ave 12 to Farrington St, and proceeding northerly along Farrington St to 33rd 13 Ave, and proceeding westerly along 33rd Ave to Miller St, and proceeding 14 northerly along Miller St to 32nd Ave, and proceeding westerly along 15 32nd Ave to Downing St, and proceeding southerly along Downing St to 16 34th Ave, and proceeding southerly along 34th Ave to Collins Pl, and 17 proceeding southerly along Collins Pl to 35th Ave, and proceeding east-18 erly along 35th Ave to Prince St, and proceeding southerly along Prince 19 St to 37th Ave, and proceeding westerly along 37th Ave to Prince St, and 20 proceeding southerly along Prince St to 38th Ave, and proceeding easter-21 along 38th Ave to Main St, and proceeding southerly along Main St to 22 Abandoned RR, and proceeding westerly along Abandoned RR to I-678, and 23 proceeding northerly along I-678 to intersection with Roosevelt Ave, and 24 proceeding northerly through the center of the Flushing River and 25 continuing on through the center of the Flushing Bay to the southeastern 26 shoreline of Rikers Island to the point of beginning. 27

12. Twelfth district. In the county of Queens that portion bounded by 28 line described as follows: Beginning at the point of intersection of 29 the New York/Queens county line and the Kings/Queens county line, and 30 proceeding northerly along the New York/Queens county line to 21st Ave 31 extended, and proceeding southerly along to 21st Ave extended to 21st 32 Ave, and proceeding easterly along 21st Ave to 25th St, and proceeding 33 southerly along 25th St to Ditmars Blvd, and proceeding easterly along 34 Ditmars Blvd to 31st St, and proceeding southerly along 31st St to 23rd 35 Ave, and proceeding easterly along 23rd Ave to 41st St, and proceeding 36 northerly along 41st St-to 21st Ave, and proceeding easterly along 21st 37 Ave to 45th St, and proceeding southerly along 45th St to 23rd Ave, and 38 proceeding easterly along 23rd Ave to Astoria Blvd N, and proceeding westerly along Astoria Blvd N to Sound St, and proceeding southerly 40 along Sound St to 44th St, and proceeding southerly along 44th St to 41 25th Ave, and proceeding easterly along 25th Ave to 48th St, and 42 proceeding southerly along 48th St to Amtrak RR, and proceeding souther-43 ly along Amtrak RR to western spur of Amtrak RR, and proceeding souther-44 ly along said railroad to 30th Ave extended, and proceeding westerly 45 along 30th Ave extended to 57th St, and proceeding southerly along 57th 46 St to 31st Ave, and proceeding westerly along 31st Ave to 48th St, and 47 proceeding southerly along 48th St to Newtown Rd, and proceeding north-48 erly along Newtown Rd to 47th St, and proceeding southerly along 47th St 49 to 34th Ave, and proceeding easterly along 34th Ave to Northern Blvd, 50 and proceeding westerly along Northern Blvd to 48th St, and proceeding 51 southerly along 48th St to Long Island RR, and proceeding easterly along 52 Long Island RR to the southern branch of Long Island RR, and proceeding 53 easterly along said railroad to Woodside Ave, and proceeding northerly 54 along Woodside Ave to 38th Ave, and proceeding easterly along 38th Ave 55 to 55th St, and proceeding northerly along 55th St to 37th Ave, and 56

proceeding easterly along 37th Ave to 56th St, and proceeding northerly along 56th St to Broadway, and proceeding westerly along Broadway to 1 55th St, and proceeding northerly along 55th St to Amtrak RR, and proceeding northerly along Amtrak RR to 56th St, and proceeding norther-3 ly along 56th St to 32nd Ave, and proceeding easterly along 32nd Ave to 5 57th St, and proceeding southerly along 57th St to Northern Blvd, and proceeding easterly along Northern Blvd to 60th St, and proceeding 7 southerly along 60th St to 34th Ave, and proceeding easterly along 34th Ave to 61st St, and proceeding southerly along 61st St to Broadway, and 9 proceeding westerly along Broadway to 58th St, and proceeding southerly 10 along 58th St to 37th Ave, and proceeding easterly along 37th Ave to 64th St, and proceeding northerly along 64th St to Broadway, and 11 12 proceeding easterly along Broadway to 65th St, and proceeding southerly 13 along 65th St to 37th Ave, and proceeding easterly along 37th Ave to 14 68th St, and proceeding southerly along 68th St to 37th Rd, and proceed-15 ing easterly along 37th Rd to 69th St, and proceeding southerly along 16 69th St to 38th Ave, and proceeding westerly along 38th Ave to 65th St, 17 and proceeding southerly along 65th St to Roosevelt Ave, and proceeding 18 easterly along Roosevelt Ave to 68th St, and proceeding southerly along 19 68th St to I-278, and proceeding southerly along I-278 to 43rd Ave, and 20 proceeding easterly along 43rd Ave to 68th St. and proceeding northerly 21 along 68th St to Woodside Ave, and proceeding easterly along Woodside 22 Ave to 69th St, and proceeding northerly along 69th St to I-278, and 23 proceeding northerly along I-278 to 70th St, and proceeding southerly 24 along 70th St to Woodside Ave, and proceeding easterly along Woodside 25 Ave to Long Island RR, and proceeding southerly along Long Island RR to 26 44th Ave, and proceeding easterly along 44th Ave to 76th St, and 27 proceeding northerly along 76th St to Woodside Ave, and proceeding east-28 erly along Woodside Ave to Broadway, and proceeding easterly along 29 Broadway to 81st St, and proceeding southerly along 81st St to 45th Ave, 30 and proceeding easterly along 45th Ave to 82nd St, and proceeding south-31 erly along 82nd St to 47th Ave, and proceeding westerly along 47th Ave 32 to 80th St, and proceeding northerly along 80th St to 45th Ave, and 33 proceeding westerly along 45th Ave to 74th St, and proceeding southerly 34 along 74th St to Queens Blvd, and proceeding westerly along Queens Blvd 35 to 69th St, and proceeding southerly along 69th St to 47th Ave, and 36 proceeding westerly along 47th Ave to 67th St, and proceeding northerly 37 along 67th St to Queens Blvd, and proceeding westerly along Queens Blvd 38 to I-278, and proceeding westerly along I-278 southbound to 65th St, and 39 proceeding southerly along 65th St to I-278 northbound, and proceeding 40 westerly along I-278 northbound to intersection of I-278 exit ramp and 41 I-278 northbound, and proceeding southerly to 61st St, and proceeding 42 southerly along 61st St to Laurel Hill Blvd eastbound, and proceeding 43 westerly along Laurel Hill Blvd eastbound to western boundary of New 44 Cavalry Cemetery, and proceeding southerly along said boundary to 48th 45 St, and proceeding southerly along 48th St to 53rd Ave, and proceeding 46 westerly along 53rd Ave to 46th St, and proceeding southerly along 46th 47 St to 55th Ave, and proceeding easterly along 55th Ave to 48th St, and 48 proceeding southerly along 48th St to 55th Ave, and proceeding easterly 49 along 55th Ave to 50th St, and proceeding southerly along 50th St to 50 56th Rd, and proceeding southerly along 56th Rd to Rust St, and proceed-51 ing southerly along Rust St to Grand Ave, and proceeding westerly along 52 Grand Ave to 57th St, and proceeding southerly along 57th St to Flushing 53 Ave, and proceeding southerly along Flushing Ave to 56th St, and 54 proceeding easterly along 56th St to Nurge Ave, and proceeding southerly 55 along Nurge Ave to 54th Pl, and proceeding westerly along 54th Pl to



Nurge Ave, and proceeding southerly along Nurge Ave to Grandview Ave, and proceeding easterly along Grandview Ave to Stanhope St, and proceed-2 ing southerly along Stanhope St to Fairview Ave, and proceeding easterly 3 along Fairview Ave to Himrod St, and proceeding northerly along Himrod St to Grandview Ave, and proceeding easterly along Grandview Ave to 5 Greene Ave, and proceeding southerly along Greene Ave to Fairview Ave, and proceeding easterly along Fairview Ave to Menahan St, and proceeding 7 northerly along Menahan St to Grandview Ave, and proceeding easterly 8 along Grandview Ave to Linden St, and proceeding southerly along Linden 9 St to Fairview Ave, and proceeding easterly along Fairview Ave to Gates 10 Ave, and proceeding northerly along Gates Ave to Forest Ave, and proceeding southerly along Forest Ave to Woodbine St, and proceeding 12 southerly along Woodbine St to Woodward Ave, and proceeding easterly 13 along Woodward Ave to Catalpa Ave, and proceeding westerly along Catalpa 14 Ave to Onderdonk Ave, and proceeding easterly along Onderdonk Ave to 15 Myrtle Ave, and proceeding easterly along Myrtle Ave to 64th Pl, and 16 proceeding southerly along 64th Pl to 74th Ave, and proceeding easterly 17 along 74th Ave to Cypress Hills St, and proceeding southerly along 18 Cypress Hills St to 78th Ave, and proceeding westerly along 78th Ave to 19 64th Pl, and proceeding southerly along 64th Pl to 80th Ave, and 20 proceeding easterly along 80th Ave to Cypress Hills St, and proceeding 21 easterly along Cypress Hills St to Interborough Pkwy, and proceeding 22 easterly along Interborough Pkwy to Forest Park Dr, and proceeding east-23 erly along Forest Park Dr to Forest Park Dr extended, and proceeding 24 easterly along Forest Park Dr extended to New York City Transit Authori-25 ty RR, and proceeding southerly along New York City Transit Authority RR 26 to Park Ln S, and proceeding westerly along Park Ln S to 80th St, and 27 proceeding southerly along 80th St to Jamaica Ave, and proceeding east-28 erly along Jamaica Ave to 80th St, and proceeding southerly along 80th 29 St to Atlantic Ave, and proceeding westerly along Atlantic Ave to 80th 30 St, and proceeding southerly along 80th St to 95th Ave, and proceeding 31 westerly along 95th Ave to 78th St, and proceeding southerly along 78th St to 101st Ave, and proceeding easterly along 101st Ave to 80th St, and 33 proceeding southerly along 80th St to Liberty Ave, and proceeding east-34 erly along Liberty Ave to northwestern boundary of Bayside Cemetery, and 35 proceeding southwesterly along said boundary to 80th St, and proceeding southerly along 80th St to Old South Rd, and proceeding westerly along 37 Old South Rd to 78th St, and proceeding southerly along 78th St to 38 Sutter Ave, and proceeding westerly along Sutter Ave to 77th St, and 39 proceeding southerly along 77th St to N Conduit Ave, and proceeding 40 westerly along N Conduit Ave to the Kings/Queens county line, and 41 proceeding northerly along the Kings/Queens county line to the point of 42 43 beginning. 44

13. Thirteenth district. In the county of Queens that portion bounded by a line described as follows: Beginning at the point of intersection of the New York/Queens county line and 21st Ave extended, and proceeding northerly along the New York/Queens county line to the Bronx/Queens county line, and proceeding easterly along the Bronx/Queens county line to southeastern shoreline of Rikers Island, and proceeding southeasterly through the center of Flushing Bay and continuing on through the center of the Flushing River to I-678, and proceeding southerly along I-678 to I-495, and proceeding westerly along I-495 to Amphitheatre Bridge, and proceeding northerly along Amphitheatre Bridge to Horace Harding Expressway Entrance ramp westbound, and proceeding westerly along Expressway Entrance ramp westbound to Horace Harding Expressway Exit ramp westbound, and proceeding westerly along Horace Harding

45

46

47

48

49

50

53

55



Expressway Exit ramp westbound to Horace Harding Blvd westbound, and proceeding westerly along Horace Harding Blvd westbound to Penrod St, 2 and proceeding westerly along Penrod St to 108th St, and proceeding 3 southerly along 108th St to Horace Harding Blvd westbound, and proceed-4 ing westerly along Horace Harding Blvd westbound to Granger St, and 5 proceeding westerly along Granger St to Westside Ave, and proceeding 6 southerly along Westside Ave to Calloway St, and proceeding westerly 7 along Calloway St to Otis Ave, and proceeding southerly along Otis Ave to Horace Harding Blvd westbound, and proceeding westerly along Horace 9 Harding Blvd westbound to 97th St extended, and proceeding northerly 10 along 97th St extended to 59th Ave extended, and proceeding westerly 11 along 59th Ave extended to Junction Blvd, and proceeding northerly along 12 Junction Blvd to 57th Ave, and proceeding westerly along 57th Ave to 13 92nd St, and proceeding northerly along 92nd St to 56th Ave, and 14 proceeding easterly along 56th Ave to 94th St, and proceeding northerly 15 along 94th St to 55th Ave, and proceeding westerly along 55th Ave to 16 92nd St, and proceeding northerly along 92nd St to 48th Ave, and 17 proceeding westerly along 48th Ave to 90th St, and proceeding northerly 18 along 90th St to St James Ave, and proceeding westerly along St James 19 Ave to 88th St, and proceeding northerly along 88th St to 88th St 20 extended, and proceeding westerly along 88th St extended to 43rd Ave, 21 and proceeding easterly along 43rd Ave to Ithaca St, and proceeding 22 westerly along Ithaca St to Whitney Ave, and proceeding southerly along 23 Whitney Ave to Judge St, and proceeding westerly along Judge St to 24 Baxter Ave, and proceeding northerly along Baxter Ave to Ithaca St, and 25 proceeding westerly along Ithaca St to 82nd St, and proceeding northerly 26 along 82nd St to Roosevelt Ave, and proceeding westerly along Roosevelt 27 Ave to 81st St, and proceeding southerly along 81st St to 41st Ave, and 28 proceeding westerly along 41st Ave to 78th St, and proceeding northerly 29 along 78th St to Roosevelt Ave, and proceeding westerly along Roosevelt 30 Ave to 77th St, and proceeding southerly along 77th St to 41st Ave, and 31 proceeding westerly along 41st Ave to Broadway, and proceeding westerly 32 along Broadway to 76th St, and proceeding northerly along 76th St to 33 37th Rd, and proceeding westerly along 37th Rd to 74th St, and proceed-34 ing northerly along 74th St to 37th Ave, and proceeding westerly along 35 37th Ave to 73rd St, and proceeding southerly along 73rd St to Broadway, 36 and proceeding westerly along Broadway to 72nd St, and proceeding north-37 erly along 72nd St to 37th Ave, and proceeding easterly along 37th Ave 38 to 72nd St, and proceeding northerly along 72nd St to 34th Ave, and 39 proceeding westerly along 34th Ave to 71st St, and proceeding southerly 40 along 71st St to 35th Ave, and proceeding westerly along 35th Ave to 41 Leverich St, and proceeding southerly along Leverich St to 71st St, and 42 proceeding southerly along 71st St to 35th Rd, and proceeding westerly 43 along 35th Rd to 69th St, and proceeding northerly along 69th St to 34th 44 Ave, and proceeding easterly along 34th Ave to 70th St, and proceeding 45 northerly along 70th St to Northern Blvd, and proceeding westerly along 46 Northern Blvd to 57th St, and proceeding northerly along 57th St to 32nd 47 Ave, and proceeding westerly along 32nd Ave to 56th St, and proceeding 48 southerly along 56th St to Amtrak RR, and proceeding southerly along 49 Amtrak RR to 55th St, and proceeding southerly along 55th St to Broad-50 way, and proceeding easterly along Broadway to 56th St, and proceeding 51 southerly along 56th St to 37th Ave, and proceeding westerly along 37th 52 Ave to 55th St, and proceeding southerly along 55th St to 38th Ave, and 53 proceeding westerly along 38th Ave to Woodside Ave, and proceeding 54 southerly along Woodside Ave to the southern branch of Long Island RR, 55 and proceeding westerly along said railroad to Long Island RR, and



23

24

25

26

27

28

29

30

31

32

33

34

35

36

37

38

39

40

41

42

43

44

45

46

47

48

49

50

52

53

54

55

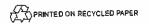
56

proceeding westerly along Long Island RR to 48th St, and proceeding 1 northerly along 48th St to Northern Blvd, and proceeding easterly along 2 Northern Blvd to 34th Ave, and proceeding westerly along 34th Ave to 3 47th St, and proceeding northerly along 47th St to Newtown Rd, and proceeding southerly along Newtown Rd to 48th St, and proceeding north-5 erly along 48th St to 31st Ave, and proceeding easterly along 31st Ave to 57th St, and proceeding northerly along 57th St to 30th Ave extended 7 and proceeding easterly along 30th Ave extended to western spur of 8 Amtrak RR, and proceeding northerly along said railroad to Amtrak RR, 9 and proceeding northerly along Amtrak RR to 48th St, and proceeding 10 northerly along 48th St to 25th Ave, and proceeding westerly along 25th 11 Ave to 44th St, and proceeding northerly along 44th St to Sound St, and 12 proceeding northerly along Sound St to Astoria Blvd N, and proceeding 13 easterly along Astoria Blvd N to 23rd Ave, and proceeding westerly along 14 23rd Ave to 45th St, and proceeding northerly along 45th St to 21st Ave, 15 and proceeding westerly along 21st Ave to 41st St, and proceeding south-16 erly along 41st St to 23rd Ave, and proceeding westerly along 23rd Ave 17 to 31st St, and proceeding northerly along 31st St to Ditmars Blvd, and 18 proceeding westerly along Ditmars Blvd to 25th St, and proceeding north-19 erly along 25th St to 21st Ave, and proceeding westerly along 21st Ave 20 to 21st Ave extended, and proceeding northerly along 21st Ave extended 21 to the point of beginning. 22

14. Fourteenth district. In the county of Queens that portion bounded by a line described as follows: Beginning at the point of intersection of 75th Ave and 112th St, and proceeding easterly along 75th Ave to 113th St, and proceeding northerly along 113th St to 72nd Rd, and proceeding easterly along 72nd Rd to 72nd Rd extended, and proceeding easterly along 72nd Rd extended to Grand Central Pkwy, and proceeding southerly along Grand Central Pkwy to Union Tpke westbound, and proceeding northerly along Union Tpke westbound to Vleigh Pl, and proceeding northerly along Vleigh Pl to 77th Ave, and proceeding easterly along 77th Ave to Main St, and proceeding southerly along Main St to 78th Ave, and proceeding easterly along 78th Ave to 147th St, and proceeding southerly-along 147th St to 79th Ave, and proceeding easterly along 79th Ave to 150th St, and proceeding southerly along 150th St to Union Tpke, and proceeding easterly along Union Tpke to 152nd St, and proceeding northerly along 152nd St to 79th Ave, and proceeding easterly along 79th Ave to 153rd St, and proceeding northerly along 153rd St to 73rd Ave, and proceeding easterly along 73rd Ave to 160th St, and proceeding northerly along 160th St to 72nd Ave, and proceeding easterly along 72nd Ave to 162nd St, and proceeding southerly along 162nd St to 75th Rd, and proceeding easterly along 75th Rd to 164th St, and proceeding southerly along 164th St to 76th Ave, and proceeding easterly along 76th Ave to 167th St, and proceeding southerly along 167th St to 77th Rd, and proceeding easterly along 77th Rd to 169th St, and proceeding northerly along 169th St to 76th Ave, and proceeding easterly along 76th Ave to 172nd St, and proceeding southerly along 172nd St to Union Tpke, and proceeding easterly along Union Tpke to 173rd St, and proceeding northerly along 173rd St to 76th Ave, and proceeding easterly along 76th Ave to Utopia Pkwy, and proceeding southerly along Utopia Pkwy to Grand Central Pkwy westbound, and proceeding easterly along Grand Central Pkwy westbound to Edgerton Rd extended, and proceeding southerly along Edgerton Rd extended to Grand Central Pkwy westbound, and proceeding westerly along Grand Central Pkwy westbound to 168th St, and proceeding northerly along 168th St to 82nd Rd, and proceeding westerly along 82nd Rd to 164th Pl, and proceeding northerly along 164th Pl to Goethals Ave, and



proceeding westerly along Goethals Ave to Parsons Blvd, and proceeding southerly along Parsons Blvd to Grand Central Pkwy eastbound, and proceeding westerly along Grand Central Pkwy eastbound to Smedley St, and proceeding southerly along Smedley St to 84th Ave, and proceeding westerly along 84th Ave to Daniels St, and proceeding southerly along 5 Daniels St to 84th Rd, and proceeding easterly along 84th Rd to Smedley 6 St, and proceeding southerly along Smedley St to 84th Dr, and proceeding 7 easterly along 84th Dr to 148th St, and proceeding southerly along 148th St to 85th Ave, and proceeding easterly along 85th Ave to 151st St, and 9 proceeding southerly along 151st St to 85th Dr. and proceeding westerly 10 along 85th Dr to 150th St, and proceeding southerly along 150th St to 11 86th Ave, and proceeding westerly along 86th Ave to 148th St, and 12 proceeding southerly along 148th St to 87th Rd, and proceeding westerly 13 along 87th Rd to 144th St, and proceeding northerly along 144th St to 14 87th Ave, and proceeding westerly along 87th Ave to 143rd St, and 15 proceeding northerly along 143rd St to 86th Ave, and proceeding westerly 16 along 86th Ave to 139th St, and proceeding southerly along 139th St to 17 86th Rd, and proceeding westerly along 86th Rd to Queens Blvd, and 18 proceeding southerly along Queens Blvd to 87th Ave, and proceeding 19 westerly along 87th Ave to Van Wyck Exwy Service Rd northbound, and 20 proceeding southerly along Van Wyck Exwy Service Rd northbound to Hill-21 side Ave, and proceeding easterly along Hillside Ave to 139th St, and 22 proceeding southerly along 139th St to 88th Ave, and proceeding easterly 23 along 88th Ave to 144th St, and proceeding southerly along 144th St to 24 88th Ave, and proceeding easterly along 88th Ave to Sutphin Blvd, and 25 proceeding northerly along Sutphin Blvd to Hillside Ave, and proceeding 26 easterly along Hillside Ave to 148th St, and proceeding southerly along 27 148th St to 88th Ave, and proceeding easterly along 88th Ave to 160th 28 St, and proceeding northerly along 160th St to Hillside Ave, and 29 proceeding westerly along Hillside Ave to Parsons Blvd, and proceeding 30 northerly along Parsons Blvd to Normal Rd, and proceeding northerly 31 along Normal Rd to 162nd St, and proceeding northerly along 162nd St to 32 85th Ave, and proceeding easterly along 85th Ave to 164th St, and 33 proceeding northerly along 164th St to 84th Ave, and proceeding easterly 34 along 84th Ave to 169th St, and proceeding southerly along 169th St to 35 Highland Ave, and proceeding westerly along Highland Ave to 168th Pl, 36 and proceeding northerIy along 168th Pl to Gothic Dr, and proceeding 37 westerly along Gothic Dr to 167th St, and proceeding southerly along 38 167th St to Hillside Ave, and proceeding easterly along Hillside Ave to 39 168th St, and proceeding southerly along 168th St to 88th Ave, and 40 proceeding easterly along 88th Ave to 169th St, and proceeding southerly 41 along 169th St to 89th Ave, and proceeding westerly along 89th Ave to 42 Merrick Blvd, and proceeding southerly along Merrick Blvd to 90th Ave, 43 and proceeding easterly along 90th Ave to 168th St, and proceeding 44 southerly along 168th St to Jamaica Ave, and proceeding easterly along 45 Jamaica Ave to 168th Pl, and proceeding southerly along 168th Pl to 93rd 46 Ave, and proceeding westerly along 93rd Ave to 168th St, and proceeding 47 southerly along 168th St to Douglas Ave, and proceeding easterly along 48 Douglas Ave to 170th St, and proceeding northerly along 170th St to 49 Jamaica Ave, and proceeding westerly along Jamaica Ave to 169th St, and 50 proceeding northerly along 169th St to 90th Ave, and proceeding easterly 51 along 90th Ave to 172nd St, and proceeding northerly along 172nd St to 52 Hillside Ave, and proceeding easterly along Hillside Ave to Wexford Ter, 53 and proceeding easterly along Wexford Ter to Kingston Pl, and proceeding 54 westerly along Kingston Pl to Henley Rd, and proceeding easterly along 55 Henley Rd to Ava Pl, and proceeding southerly along Ava Pl to Highland 56



Ave, and proceeding easterly along Highland Ave to Dalny Rd, and proceeding northerly along Dalny Rd to Devonshire Rd, and proceeding 2 westerly along Devonshire Rd to Henley Rd, and proceeding northerly 3 along Henley Rd to Kendrick Pl, and proceeding westerly along Kendrick 4 Pl to Mayfield Rd, and proceeding northerly along Mayfield Rd to Croydon 5 Rd, and proceeding easterly along Croydon Rd to Edgerton Blvd, and 6 proceeding northerly along Edgerton Blvd to Grand Central Pkwy east-7 bound, and proceeding easterly along Grand Central Pkwy eastbound to 8 Midland Pkwy, and proceeding southerly along Midland Pkwy to Henley Rd, 9 and proceeding easterly along Henley Rd to Radnor St, and proceeding 10 southerly along Radnor St to Dalny Rd, and proceeding westerly along 11 Dalny Rd to Edgerton Blvd, and proceeding southerly along Edgerton Blvd 12 to Wexford Ter, and proceeding easterly along Wexford Ter to Midland 13 Pkwy, and proceeding southerly along Midland Pkwy to Hillside Ave, and 14 proceeding westerly along Hillside Ave to 179th Pl, and proceeding 15 southerly along 179th Pl to 90th Ave, and proceeding westerly along 90th 16 Ave to 179th St, and proceeding southerly along 179th St to Jamaica Ave, 17 and proceeding easterly along Jamaica Ave to 184th Pl, and proceeding 18 northerly along 184th Pl to 90th Ave, and proceeding easterly along 90th 19 Ave to 186th St, and proceeding northerly along 186th St to 89th Ave, 20 and proceeding easterly along 89th Ave to 188th St, and proceeding 21 northerly along 188th St to Hillside Ave, and proceeding westerly along 22 Hillside Ave to Avon St, and proceeding northerly along Avon St to 23 Henley Rd, and proceeding easterly along Henley Rd to Somerset Rd, and 24 proceeding northerly along Somerset Rd to Cambridge Rd, and proceeding 25 easterly along Cambridge Rd to 188th St, and proceeding southerly along 188th St to Henley Rd, and proceeding westerly along Henley Rd to Chevy 27 Chase St, and proceeding southerly along Chevy Chase St to 87th Rd, and 28 proceeding easterly along 87th Rd to Palo Alto Ave, and proceeding east-29 erly along Palo Alto Ave to Palermo St, and proceeding northerly along Palermo St to Salerno Ave, and proceeding easterly along Salerno Ave to 31 Clio St, and proceeding southerly along Clio St to Dunton Ave, and 32 proceeding easterly along Dunton Ave to Pompeii Ave, and proceeding 33 northerly-along Pompeii Ave to Marengo St, and proceeding northerly 34 along Marengo St to Keno Ave, and proceeding westerly along Keno Ave to 35 Pinto St, and proceeding northerly along Pinto St to McLaughlin Ave, and 36 proceeding easterly along McLaughlin Ave to Epsom Crse, and proceeding 37 southerly along Epsom Crse to Sutro St, and proceeding northerly along 38 Sutro St to McLaughlin Ave, and proceeding easterly along McLaughlin Ave 39 to Francis Lewis Blvd, and proceeding southerly along Francis Lewis Blvd 40 to Epsom Crse, and proceeding northerly along Epsom Crse to McLaughlin 41 Ave, and proceeding easterly along McLaughlin Ave to Grand Central Pkwy 42 eastbound ramp, and proceeding easterly along said ramp to intersection 43 with Grand Central Pkwy westbound entrance ramp, and proceeding easter-44 ly, thence northerly along said ramp to I-295 southbound, and proceeding 45 northerly along I-295 southbound to 85th Ave extended, and proceeding 46 easterly along 85th Ave extended to Hollis Court Blvd, and proceeding 47 easterly along Hollis Court Blvd to 86th Ave, and proceeding easterly 48 along 86th Ave to 212th St, and proceeding southerly along 212th St to 49 86th Rd, and proceeding easterly along 86th Rd to 86th Ave; and proceed-50 ing easterly along 86th Ave to Grand Central Pkwy westbound, and 51 proceeding northerly along Grand Central Pkwy westbound to Cross Island 52 Pkwy, and proceeding easterly along Cross Island Pkwy to Union Tpke, and 53 proceeding westerly along Union Tpke to the eastern boundary of the 54 Creedmoor Psychiatric Center, and proceeding southerly along said bound-55 ary to 240th St, and proceeding southerly along 240th St to Hillside



Ave, and proceeding westerly along Hillside Ave to Winchester Blvd, and 1 proceeding northerly along Winchester Blvd to Union Tpke, and proceeding 2 westerly along Union Tpke to Stronghurst Ave, and proceeding southerly 3 along Stronghurst Ave to 229th St, and proceeding southerly along 229th St to Seward Ave, and proceeding easterly along Seward Ave to 232nd St, 5 and proceeding southerly along 232nd St to Hillside Ave, and proceeding 6 westerly along Hillside Ave to 231st St, and proceeding southerly along 7 231st St to 87th Ave, and proceeding easterly along 87th Ave to Winches-8 ter Blvd, and proceeding southerly along Winchester Blvd to 88th Ave, 9 and proceeding westerly along 88th Ave to Billings St, and proceeding 10 southerly along Billings St to Braddock Ave, and proceeding westerly 11 along Braddock Ave to 221st St, and proceeding southerly along 221st St 12 to 91st Rd, and proceeding westerly along 91st Rd to 220th St, and 13 proceeding northerly along 220th St to 90th Ave, and proceeding westerly 14 along 90th Ave to Springfield Blvd, and proceeding southerly along 15 Springfield Blvd to 92nd Ave, and proceeding easterly along 92nd Ave to 16 221st St, and proceeding southerly along 221st St to Davenport Ave, and 17 proceeding easterly along Davenport Ave to Winchester Blvd, and proceed-18 ing southerly along Winchester Blvd to Fairbury Ave, and proceeding 19 easterly along Fairbury Ave to 224th St, and proceeding southerly along 20 224th St to 93rd Ave, and proceeding westerly along 93rd Ave to 222nd 21 St, and proceeding southerly along 222nd St to Jamaica Ave, and proceed-22 ing easterly along Jamaica Ave to the Nassau/Queens county line, and 23 proceeding southerly along the Nassau/Queens county line to S Conduit 24 Ave, and proceeding westerly along S Conduit Ave to 225th St, and 25 proceeding northerly along 225th St to Belt Pkwy (Southern Pkwy), and 26 proceeding westerly along Belt Pkwy (Southern Pkwy)to Belt Pkwy (South-27 ern Pkwy) Exit westbound, and proceeding westerly along Belt Pkwy 28 (Southern Pkwy) Exit westbound to N Conduit Ave, and proceeding westerly 29 along N Conduit Ave to Springfield Blvd, and proceeding northerly along 30 Springfield Blvd to 144th Ave, and proceeding westerly along 144th Ave 31 to 184th St, and proceeding northerly along 184th St to Edgewood Ave, 32 and proceeding westerly along Edgewood Ave to 140th Ave, and proceeding 33 easterly along 140th Ave to Southgate Plz, and proceeding northerly along Southgate Plz to Belknap St, and proceeding northerly along Belk-35 nap St to Merrick Blvd, and proceeding westerly along Merrick Blvd to 36 Foch Blvd, and proceeding westerly along Foch Blvd to Guy R Brewer Blvd, 37 and proceeding northerly along Guy R Brewer Blvd to 108th Ave, and 38 proceeding westerly along 108th Ave to Sutphin Blvd, and proceeding 39 southerly along Sutphin Blvd to Arlington Ter, and proceeding westerly 40 along Arlington Ter to Liverpool St, and proceeding westerly along 41 Liverpool St to Lakewood Ave, and proceeding southerly along Lakewood 42 Ave to Princeton St, and proceeding westerly along Princeton St to 107th Ave, and proceeding southerly along 107th Ave to Pinegrove St, and 44 proceeding westerly along Pinegrove St to 106th Ave, and proceeding 45 northerly along 106th Ave to Sutphin Blvd, and proceeding easterly along 46 Sutphin Blvd to South Rd, and proceeding northerly along South Rd to 47 Tuckerton St extended, and proceeding northerly along Tuckerton St 48 extended to Tuckerton St, and proceeding northerly along Tuckerton St to 49 Liberty Ave, and proceeding westerly along Liberty Ave to 150th St, and 50 proceeding northerly along 150th St to Jamaica Ave, and proceeding 51 westerly along Jamaica Ave to 146th St, and proceeding southerly along 52 146th St to 91st Ave, and proceeding westerly along 91st Ave to 144th 53 Pl, and proceeding southerly along 144th Pl to Archer Ave, and proceed-54 ing westerly along Archer Ave to Van Wyck Expy northbound, and proceed-55 ing southerly along Van Wyck Expy northbound to Long Island RR, and



proceeding westerly along Long Island RR to Van Wyck Expy southbound, and proceeding southerly along Van Wyck Expy southbound to Long Island RR, and proceeding westerly along Long Island RR to Atlantic Ave, and 3 proceeding westerly along Atlantic Ave to 119th St, and proceeding 4 northerly along 119th St to Hillside Ave, and proceeding westerly along 5 Hillside Ave to Babbage St, and proceeding westerly along Babbage St to 6 117th St, and proceeding northerly along 117th St to 85th Ave, and 7 proceeding easterly along 85th Ave to 118th St. and proceeding northerly 8 along 118th St to Curzon Rd, and proceeding westerly along Curzon Rd to 9 116th St, and proceeding northerly along 116th St to Audley St, and 10 proceeding easterly along Audley St to Abingdon Rd, and proceeding 11 southerly along Abingdon Rd to Brevoort St, and proceeding southerly 12 along Brevoort St to Metropolitan Ave, and proceeding easterly along 13 Metropolitan Ave to Long Island RR, and proceeding northerly along Long 14 Island RR to 82nd Ave, and proceeding easterly along 82nd Ave to Austin 15 St, and proceeding southerly along Austin St to 82nd Dr, and proceeding 16 17 easterly along 82nd Dr to Kew Gardens Rd, and proceeding northerly along Kew Gardens Rd to 80th Rd, and proceeding westerly along 80th Rd to Park 18 Ln, and proceeding northerly along Park Ln to Union Tpke southbound, and 19 proceeding easterly along Union Tpke to Kew Forest Ln, and proceeding 20 northerly along Kew Forest Ln to 78th Ave, and proceeding easterly along 21 78th Ave to Queens Blvd, and proceeding northerly along Queens Blvd to 22 77th Ave, and proceeding southerly along 77th Ave to Austin St, and 23 24 proceeding northerly along Austin St to 76th Rd, and proceeding northerly along 76th Rd to Queens Blvd, and proceeding westerly along Queens 25 Blvd to 112th St, and proceeding northerly along 112th St to the point 26 27 of beginning.

15. Fifteenth district. In the county of Queens that portion bounded 28 by a line described as follows: Beginning at the point of intersection 29 of the Richmond/Queens county line and the New York State line, and 30 proceeding northerly along the Richmond/Queens county line to the Kings/Queens county line, and proceeding easterly, thence northerly 32 along the Kings/Queens county line to N Conduit Ave, and proceeding 33 34 easterly along N Conduit Ave to 77th St, and proceeding northerly along 35 77th St to Sutter Ave, and proceeding easterly along Sutter Ave to 78th St, and proceeding northerly along 78th St to Old South Rd, and proceed-36 ing easterly along Old South Rd to 80th St, and proceeding northerly 37 along 80th St to northwestern boundary of Bayside Cemetery, and proceed-38 39 ing northeasterly along said boundary to Liberty Ave, and proceeding westerly along Liberty Ave to 80th St, and proceeding northerly along 40 80th St to 101st Ave, and proceeding westerly along 101st Ave to 78th 41 St, and proceeding northerly along 78th St to 95th Ave, and proceeding 42 easterly along 95th Ave to 80th St, and proceeding northerly along 80th 43 St to Atlantic Ave, and proceeding easterly along Atlantic Ave to 80th 44 St, and proceeding northerly along 80th St to Jamaica Ave, and proceed-45 ing westerly along Jamaica Ave to 80th St, and proceeding northerly 46 along 80th St to Park Ln S, and proceeding easterly along Park Ln S to 47 New York City Transit Authority RR, and proceeding northerly along New 48 York City Transit Authority RR to Forest Park Dr extended, and proceed-49 50 ing westerly along Forest Park Dr extended to Forest Park Dr, and proceeding westerly along Forest Park Dr to Interborough Pkwy, and 51 proceeding westerly along Interborough Pkwy to Cypress Hills St. and 52 53 proceeding westerly along Cypress Hills St to 80th Ave, and proceeding westerly along 80th Ave to 64th Pl, and proceeding northerly along 64th 54 Pl to 78th Ave, and proceeding easterly along 78th Ave to Cypress Hills 55 St, and proceeding northerly along Cypress Hills St\_to 74th Ave, and

proceeding westerly along 74th Ave to 64th Pl, and proceeding northerly 1 along 64th Pl to Myrtle Ave, and proceeding westerly along Myrtle Ave to Onderdonk Ave, and proceeding westerly along Onderdonk Ave to Catalpa 3 Ave, and proceeding easterly along Catalpa Ave to Woodward Ave, and proceeding westerly along Woodward Ave to Woodbine St, and proceeding 5 northerly along Woodbine St to Forest Ave, and proceeding northerly along Forest Ave to Gates Ave, and proceeding southerly along Gates Ave 7 to Fairview Ave, and proceeding westerly along Fairview Ave to Linden 8 St, and proceeding northerly along Linden St to Grandview Ave, and 9 proceeding westerly along Grandview Ave to Menahan St, and proceeding 10 southerly along Menahan St to Fairview Ave, and proceeding westerly 11 along Fairview Ave to Greene Ave, and proceeding northerly along Greene 12 Ave to Grandview Ave, and proceeding westerly along Grandview Ave to 13 Himrod St, and proceeding southerly along Himrod St to Fairview Ave, and 14 proceeding westerly along Fairview Ave to Stanhope St, and proceeding 15 northerly along Stanhope St to Grandview Ave, and proceeding northerly 16 along Grandview Ave to Nurge Ave, and proceeding northerly along Nurge 17 Ave to 54th Pl, and proceeding easterly along 54th Pl to Nurge Ave, and 18 proceeding northerly along Nurge Ave to 56th St, and proceeding westerly 19 along 56th St to Flushing Ave, and proceeding northerly along Flushing 20 Ave to 57th St, and proceeding northerly along 57th St to Grand Ave, and 21 proceeding easterly along Grand Ave to Rust St, and proceeding northerly 22 along Rust St to 56th Rd, and proceeding westerly along 56th Rd to 50th 23 St, and proceeding northerly along 50th St to 55th Ave, and proceeding 24 westerly along 55th Ave to 48th St, and proceeding northerly along 48th 25 St to 55th Ave, and proceeding westerly along 55th Ave to 46th St, and 26 proceeding northerly along 46th St to 53rd Ave, and proceeding easterly 27 along 53rd Ave to 48th St, and proceeding northerly along 48th St to 28 western boundary of New Cavalry Cemetery, and proceeding northerly along 29 said boundary to Laurel Hill Blvd eastbound, and proceeding easterly 30 along Laurel Hill Blvd eastbound to 61st St, and proceeding northerly 31 along 61st St to intersection of I-278 exit ramp and I-278 northbound, 32 and proceeding easterly I-278 northbound to 65th St, and proceeding 33 northerly along 65th St to I-278 southbound, and proceeding easterly 34 along I-278 southbound to Queens Blvd, and proceeding easterly along 35 Queens Blvd to 67th St, and proceeding southerly along 67th St to 47th 36 Ave, and proceeding easterly along 47th Ave to 69th St, and proceeding 37 northerly along 69th St to Queens Blvd, and proceeding easterly along 38 Queens Blvd to 72nd St, and proceeding southerly along 72nd St to Aban-39 doned RR, and proceeding easterly along Abandoned RR to 73rd Pl, and 40 proceeding southerly along 73rd Pl to 51st Ave, and proceeding easterly 41 along 51st Ave to New York Central RR, and proceeding southerly along 42 New York Central RR to 57th Ave, and proceeding westerly along 57th Ave 43 to 74th St, and proceeding southerly along 74th St to I-495, and 44 proceeding easterly along I-495 to 78th St extended and proceeding 45 southerly along 78th St extended to 57th Rd, and proceeding easterly 46 along 57th Rd to 82nd St, and proceeding easterly along 82nd St to 58th 47 Ave, and proceeding easterly along 58th Ave to 84th St, and proceeding 48 easterly along 84th St to 58th Ave, and proceeding easterly along 58th 49 Ave to 85th St, and proceeding southerly along 85th St to Dry Harbor Rd, 50 and proceeding southerly along Dry Harbor Rd to 84th St, and proceeding 51 southerly along 84th St to 63rd Ave, and proceeding easterly along 63rd 52 Ave to 84th Pl, and proceeding northerly along 84th Pl to 62nd Dr, and 53 proceeding easterly along 62nd Dr to Woodhaven Blvd, and proceeding 54 northerly along Woodhaven Blvd to Booth St, and proceeding easterly 55 along Booth St to Eliot Ave, and proceeding northerly along Eliot Ave to



Queens Blvd, and proceeding easterly along Queens Blvd to 62nd Ave, and 1 proceeding southerly along 62nd Ave to Booth St, and proceeding easterly 2 along Booth St to 63rd Ave, and proceeding southerly along 63rd Ave to 3 63rd Ave extended, and proceeding southerly along 63rd Ave extended to Long Island RR, and proceeding easterly along Long Island RR to Thornton 5 Pl extended, and proceeding southerly along Thornton Pl extended to 6 Burns St, and proceeding southerly along Burns St to 67th Ave, and 7 proceeding southerly along 67th Ave to Thornton Pl, and proceeding 8 southerly along Thornton Pl to Exeter St, and proceeding easterly along 9 Exeter St to Dane Pl, and proceeding northerly along Dane Pl to Yellow-10 stone Blvd, and proceeding northerly along Yellowstone Blvd to Clyde St, 11 and proceeding easterly along Clyde St to 69th Ave, and proceeding 12 northerly along 69th Ave to Burns St, and proceeding easterly along 13 Burns St to Ascan Ave, and proceeding northerly along Ascan Ave to 72nd 14 Dr, and proceeding easterly along 72nd Dr to 112th St, and proceeding 15 northerly along 112th St to 71st Ave, and proceeding westerly along 71st 16 Ave to 108th St, and proceeding northerly along 108th St to 70th Ave, 17 and proceeding easterly along 70th Ave to 110th St, and proceeding 18 northerly along 110th St to 69th Rd, and proceeding westerly along 69th 19 Rd to Yellowstone Blvd, and proceeding northerly along Yellowstone Blvd 20 to 66th Rd, and proceeding easterly along 66th Rd to 108th St, and 21 proceeding northerly along 108th St to 65th Rd, and proceeding easterly 22 along 65th Rd to 110th St, and proceeding southerly along 110th St to 23 66th Rd, and proceeding easterly along 66th Rd to Grand Central Pkwy 24 (113th Pl), and proceeding southerly along Grand Central Pkwy (113th Pl) 25 to Jewel Ave, and proceeding easterly along Jewel Ave to 69th Rd, and 26 proceeding easterly along 69th Rd to Park Dr E, and proceeding easterly 27 along Park Dr E to 72nd Ave, and proceeding easterly along 72nd Ave to 28 136th St, and proceeding northerly along 136th St to 70th Rd, and 29 proceeding easterly along 70th Rd to 137th St, and proceeding northerly 30 along 137th St to Jewel Ave, and proceeding easterly along Jewel Ave to 31 140th St, and proceeding northerly along 140th St to 68th Dr. and 32 proceeding westerly along 68th Dr to 140th St, and proceeding northerly 33 along 140th St to 140th St extended, and proceeding northerly along 140th St extended to the southern boundary of Cedar Grove Cemetery, and 35 proceeding easterly, thence northerly along said boundary to Melbourne 36 Ave extended, and proceeding easterly along Melbourne Ave extended to 37 Melbourne Ave, and proceeding easterly along Melbourne Ave to 147th St, 38 and proceeding southerly along 147th St to 68th Ave, and proceeding 39 easterly along 68th Ave to Driveway, and proceeding southerly along 40 Driveway to 68th Dr, and proceeding southerly along 68th Dr to 69th Rd, 41 and proceeding easterly along 69th Rd to 150th St, and proceeding south-42 erly along 150th St to 70th Rd, and proceeding westerly along 70th Rd to 43 147th St, and proceeding southerly along 147th St to 71st Rd, and 44 proceeding easterly along 71st Rd to 150th St, and proceeding southerly 45 along 150th St to 72nd Rd, and proceeding easterly along 72nd Rd to 46 153rd St, and proceeding southerly along 153rd St to 79th Ave, and 47 proceeding westerly along 79th Ave to 152nd St, and proceeding southerly 48 along 152nd St to Union Tpke, and proceeding westerly along Union Tpke 49 to 150th St, and proceeding northerly along 150th St to 79th Ave, and 50 proceeding westerly along 79th Ave to 147th St, and proceeding northerly 51 along 147th St to 78th Ave, and proceeding westerly along 78th Ave to 52 Main St, and proceeding northerly along Main St to 77th Ave, and 53 proceeding westerly along 77th Ave to Vleigh Pl, and proceeding souther-54 ly along Vleigh Pl to Union Tpke westbound, and proceeding westerly 55 along Union Tpke westbound to Grand Central Pkwy, and proceeding wester-



ly along Grand Central Pkwy to 72nd Rd extended, and proceeding westerly 1 along 72nd Rd extended to 72nd Rd, and proceeding westerly along 72nd Rd 2 to 113th St, and proceeding southerly along 113th St to 75th Ave, and 3 proceeding westerly along 75th Ave to 112th St, and proceeding southerly along 112th St to Queens Blvd, and proceeding easterly along Queens Blvd 5 to 76th Rd, and proceeding southerly along 76th Rd to Austin St, and 6 proceeding southerly along Austin St to 77th Ave, and proceeding easter-7 ly along 77th Ave to Queens Blvd, and proceeding southerly along Queens 8 Blvd to 78th Ave, and proceeding westerly along 78th Ave to Kew Forest 9 Ln, and proceeding southerly along Kew Forest Ln to Union Tpke south-10 bound, and proceeding westerly along Union Tpke southbound to Park Ln, 11 and proceeding southerly along Park Ln to 80th Rd, and proceeding east-12 erly along 80th Rd to Kew Gardens Rd, and proceeding southerly along Kew 13 Gardens Rd to 82nd Dr, and proceeding westerly along 82nd Dr to Austin St, and proceeding northerly along Austin St to 82nd Ave, and proceeding 15 westerly along 82nd Ave to Long Island RR, and proceeding southerly along Long Island RR to Metropolitan Ave, and proceeding westerly along 17 Metropolitan Ave to Brevoort St, and proceeding northerly along Brevoort 18 St to Abingdon Rd, and proceeding westerly along Abingdon Rd to Audley 19 St, and proceeding westerly along Audley St to 116th St, and proceeding 20 southerly along 116th St to Curzon Rd, and proceeding easterly along 21 Curzon Rd to 118th St, and proceeding southerly along 118th St to 84th 22 Ave, and proceeding westerly along 84th Ave to 113th St, and proceeding 23 southerly along 113th St to 85th Ave, and proceeding westerly along 85th 24 Ave to 112th St, and proceeding southerly along 112th St to 86th Ave, 25 and proceeding westerly along 86th Ave to 110th St, and proceeding 26 southerly along 110th St to Jamaica Ave, and proceeding westerly along 27 Jamaica Ave to 108th St, and proceeding northerly along 108th St to 86th 28 Ave, and proceeding westerly along 86th Ave to 104th St, and proceeding 29 northerly along 104th St to Park Ln S, and proceeding westerly along 30 Park Ln S to 101st St southbound, and proceeding southerly along 101st St southbound to 85th Rd, and proceeding easterly along 85th Rd to 101st 32 St, and proceeding southerly along 101st St to Jamaica Ave, and proceeding westerly along Jamaica Ave to Woodhaven Blvd, and proceeding south-34 erly along Woodhaven Blvd to 95th St, and proceeding easterly along 95th 35 St to 97th Ave, and proceeding easterly along 97th Ave to 100th St, and 36 proceeding southerly along 100th St to 101st Ave, and proceeding easter-37 ly along 101st Ave to 104th St, and proceeding southerly along 104th St 38 to Liberty Ave, and proceeding westerly along Liberty Ave to 101st St, 39 and proceeding southerly along 101st St to Rockaway Blvd, and proceeding 40 easterly along Rockaway Blvd to 110th St, and proceeding northerly along 41 110th St to 111th Ave, and proceeding easterly along 111th Ave to 111th 42 St, and proceeding southerly along 111th St to Rockaway Blvd, and 43 proceeding easterly along Rockaway Blvd to 114th St, and proceeding southerly along 114th St to 135th Ave, and proceeding easterly along 45 135th Ave to 114th Pl, and proceeding northerly along 114th Pl to 133rd 46 Ave, and proceeding easterly along 133rd Ave to 116th St, and proceeding 47 southerly along 116th St to 135th Ave, and proceeding easterly along 48 135th Ave to 119th St, and proceeding southerly along 119th St to 149th 49 Ave, and proceeding easterly along 149th Ave to 120th St, and proceeding 50 southerly along 120th St to 150th Ave, and proceeding easterly along 51 150th Ave to N Conduit Ave, and proceeding westerly along N Conduit Ave 52 to New York City Transit Authority RR, and proceeding southerly along 53 New York City Transit Authority RR to intersection with eastern shore-54 line of Ruler's Bar Hassock, and proceeding southerly along said shore-55 line to boundary of the Jamaica Bay Wildlife Refuge, and proceeding 56



southerly along said boundary to Cross Bay Bridge, and proceeding southerly along Cross Bay Bridge to Cross Bay Blvd, and proceeding southerly 2 along Cross Bay Blvd to Rockaway Fwy, and proceeding westerly along 3 Rockaway Fwy to Beach 98th St, and proceeding northerly along Beach 98th St to Beach Channel Dr, and proceeding westerly along Beach Channel Dr to Beach 100th St, and proceeding southerly along Beach 100th St to Rockaway Beach Blvd (Joseph Alcamo Blvd), and proceeding easterly along 7 Rockaway Beach Blvd (Joseph Alcamo Blvd) to Beach 99th St, and proceed-8 ing southerly along Beach 99th St to Shore Front Pkwy, and proceeding 9 easterly along Shore Front Pkwy to Beach 94th St, and proceeding north-10 erly along Beach 94th St to Holland Ave, and proceeding easterly along 11 Holland Ave to Beach 91st St, and proceeding northerly along Beach 91st St to Rockaway Beach Blvd (Joseph Alcamo Blvd), and proceeding easterly 13 along Rockaway Beach Blvd (Joseph Alcamo Blvd) to Beach 74th St, and proceeding northerly along Beach 74th St to Rockaway Fwy, and proceeding 15 easterly along Rockaway Fwy to Beach 62nd St, and proceeding southerly 16 along Beach 62nd St to Beach Front Rd, and proceeding easterly along 17 Beach Front Rd to Beach 60th St extended, and proceeding southerly along 18 Beach 60th St extended to Boardwalk, and proceeding easterly along 19 Boardwalk to Beach 56th St, and proceeding northerly along Beach 56th St 20 to Rockaway Beach Blvd (Joseph Alcamo Blvd), and proceeding easterly along Rockaway Beach Blvd (Joseph Alcamo Blvd) to Rockaway Fwy, and 22 proceeding easterly along Rockaway Fwy to Beach 40th St, and proceeding northerly along Beach 40th St to Rockaway Beach Blvd (Joseph Alcamo 24 Blvd), and proceeding easterly along Rockaway Beach Blvd (Joseph Alcamo Blvd) to Beach 38th St, and proceeding southerly along Beach 38th St to 26 Rockaway Fwy, and proceeding easterly along Rockaway Fwy to Beach 34th St, and proceeding easterly along Beach 34th St to Seagirt Blvd, and 28 proceeding easterly along Seagirt Blvd to Beach 32nd St, and proceeding 29 southerly along Beach 32nd St to Boardwalk, and proceeding easterly 30 along Boardwalk to an unnamed road midway between Crest Rd and Beach 31 20th St, and proceeding northerly along said road to Seagirt Blvd, and 32 proceeding easterly along Seagirt Blvd to Beach 19th St, and proceeding 33 northerly along Beach 19th St to Brookhaven Ave, and proceeding easterly along Brookhaven Ave to Caffrey Ave, and proceeding northerly along 35 Caffrey Ave to New Haven Ave, and proceeding southerly along New Haven 36 Ave to Beach 15th St, and proceeding southerly along Beach 15th St to 37 Heyson Rd, and proceeding easterly along Heyson Rd to Beach 12th St, and proceeding northerly along Beach 12th St to Lanett Ave, and proceeding 39 easterly along Lanett Ave to Beach 9th St, and proceeding northerly 40 along Beach 9th St to Caffrey Ave, and proceeding westerly along Caffrey 41 Ave to Mott Ave, and proceeding northerly along Mott Ave to Gateway 42 Blvd, and proceeding easterly along Gateway Blvd to Cornaga Ave, and 43 proceeding easterly along Cornaga Ave to Rose St, and proceeding north-44 erly along Rose St to Dinsmore Ave, and proceeding westerly along Dins-45 more Ave to Beach 12th St, and proceeding northerly along Beach 12th St 46 to Dinsmore Ave, and proceeding westerly along Dinsmore Ave to Neilson 47 St, and proceeding northerly along Neilson St to Channing Rd, and 48 proceeding easterly along Channing Rd to Beach 12th St, and proceeding northerly along Beach 12th St to Central Ave, and proceeding southerly 50 along Central Ave to Minton St, and proceeding westerly along Minton St 51 to Brunswick Ave, and proceeding southerly along Brunswick Ave to 52 Nameoke St, and proceeding westerly along Nameoke St to Redfern Ave, and proceeding northerly along Redfern Ave to the Nassau/Queens county line, and proceeding southerly along the Nassau/Queens county line to the New



S. 6696 A. 9525

York State line, and proceeding westerly along the New York State line to the point of beginning.

1

2

16. Sixteenth district. In the county of Queens that portion bounded 3 by a line described as follows: Beginning at the point of intersection 4 of 58th St and 37th Ave, and proceeding northerly along 58th St to 5 Broadway, and proceeding easterly along Broadway to 61st St, and 6 proceeding northerly along 61st St to 34th Ave, and proceeding westerly 7 along 34th Ave to 60th St, and proceeding northerly along 60th St to Northern Blvd, and proceeding easterly along Northern Blvd to 70th St, 9 and proceeding southerly along 70th St to 34th Ave, and proceeding 10 westerly along 34th Ave to 69th St, and proceeding southerly along 69th 11 St to 35th Rd, and proceeding easterly along 35th Rd to 71st St, and 12 proceeding northerly along 71st St to Leverich St, and proceeding north-13 erly along Leverich St to 35th Ave, and proceeding easterly along 35th 14 Ave to 71st St, and proceeding northerly along 71st St to 34th Ave, and 15 proceeding easterly along 34th Ave to 72nd St, and proceeding southerly 16 along 72nd St to 37th Ave, and proceeding westerly along 37th Ave to 17 72nd St, and proceeding southerly along 72nd St to Broadway, and 18 proceeding easterly along Broadway to 73rd St, and proceeding northerly 19 along 73rd St to 37th Ave, and proceeding easterly along 37th Ave to 20 74th St, and proceeding southerly along 74th St to 37th Rd, and proceed-21 ing easterly along 37th Rd to 76th St, and proceeding southerly along 22 76th St to Broadway, and proceeding easterly along Broadway to 41st Ave, 23 and proceeding easterly along 41st Ave to 77th St, and proceeding north-24 erly along 77th St to Roosevelt Ave, and proceeding easterly along 25 Roosevelt Ave to 78th St, and proceeding southerly along 78th St to 41st 26 Ave, and proceeding easterly along 41st Ave to 81st St, and proceeding 27 northerly along 81st St to Roosevelt Ave, and proceeding easterly along 28 Roosevelt Ave to 82nd St, and proceeding southerly along 82nd St to 29 Ithaca St, and proceeding easterly along Ithaca St to Baxter Ave, and 30 proceeding southerly along Baxter Ave to Judge St, and proceeding east-31 erly along Judge St to Whitney Ave, and proceeding northerly along Whit-32 ney Ave to Ithaca St, and proceeding easterly along Ithaca St to 43rd 33 Ave, and proceeding westerly along 43rd Ave to 88th St extended, and 34 proceeding easterly along 88th St extended to 88th St, and proceeding 35 easterly along 88th St to St James Ave, and proceeding easterly along St 36 James Ave to 90th St, and proceeding southerly along 90th St to 48th 37 Ave, and proceeding easterly along 48th Ave to 92nd St, and proceeding 38 southerly along 92nd St to 55th Ave, and proceeding easterly along 55th 39 Ave to 94th St, and proceeding southerly along 94th St to 56th Ave, and 40 proceeding westerly along 56th Ave to 92nd St, and proceeding southerly 41 along 92nd St to 57th Ave, and proceeding easterly along 57th Ave to 42 Junction Blvd, and proceeding southerly along Junction Blvd to inter-43 section with 59th Ave, and proceeding easterly along 59th Ave extended 44 to 97th St extended, and proceeding southerly along 97th St extended to 45 Horace Harding Blvd westbound, and proceeding easterly along Horace 46 Harding Blvd westbound to Otis Ave, and proceeding northerly along Otis 47 Ave to Calloway St, and proceeding easterly along Calloway St to West-48 side Ave, and proceeding northerly along Westside Ave to Granger St, and 49 proceeding easterly along Granger St to Horace Harding Blvd westbound, 50 and proceeding easterly along Horace Harding Blvd westbound to 108th St, 51 and proceeding northerly along 108th St to Penrod St, and proceeding 52 easterly along Penrod St to Horace Harding Blvd westbound, and proceed-53 ing easterly along Horace Harding Blvd westbound to Horace Harding 54 Expressway Exit ramp westbound, and proceeding easterly along Horace 55 Harding Expressway Exit ramp westbound to Horace Harding Expressway



Entrance ramp westbound, and proceeding easterly along Horace Harding Expressway Entrance ramp westbound to Amphitheatre Bridge, and proceed-2 ing southerly along Amphitheatre Bridge to I-495, and proceeding easter-3 ly along I-495 to I-678, and proceeding northerly along I-678 to Aban-4 doned RR, and proceeding easterly along Abandoned RR to Main St, and 5 proceeding northerly along Main St to 38th Ave, and proceeding westerly 6 along 38th Ave to Prince St, and proceeding northerly along Prince St to 7 37th Ave, and proceeding easterly along 37th Ave to Prince St, and 8 proceeding northerly along Prince St to 35th Ave, and proceeding wester-9 ly along 35th Ave to Collins Pl, and proceeding northerly along Collins 10 Pl to 34th Ave, and proceeding northerly along 34th Ave to Downing St, 11 and proceeding northerly along Downing St to 32nd Ave, and proceeding 12 easterly along 32nd Ave to Miller St, and proceeding southerly along 13 Miller St to 33rd Ave, and proceeding easterly along 33rd Ave to 14 Farrington St, and proceeding southerly along Farrington St to 35th Ave, 15 and proceeding easterly along 35th Ave to Leavitt St, and proceeding 16 northerly along Leavitt St to 34th Rd, and proceeding easterly along 17 34th Rd to Union St, and proceeding northerly along Union St to 34th 18 Ave, and proceeding westerly along 34th Ave to Leavitt St, and proceed-19 ing northerly along Leavitt St to 32nd Ave, and proceeding westerly 20 along 32nd Ave to 137th St, and proceeding southerly along 137th St to 21 Latimer Pl, and proceeding westerly along Latimer Pl to Linden Pl, and 22 proceeding northerly along Linden Pl to 31st Rd, and proceeding easterly 23 along 31st Rd to 138th St, and proceeding southerly along 138th St to 24 31st Dr, and proceeding easterly along 31st Dr to Union St, and proceed-25 ing northerly along Union St to 29th Ave, and proceeding easterly along 26 29th Ave to Parsons Blvd, and proceeding southerly along Parsons Blvd to 27 29th Rd, and proceeding easterly along 29th Rd to 146th St, and proceed-28 ing northerly along 146th St to 29th Ave, and proceeding easterly along 29 29th Ave to 149th St, and proceeding southerly along 149th St to 32nd 30 Ave, and proceeding easterly along 32nd Ave to 150th St, and proceeding 31 southerly along 150th St to 34th Ave, and proceeding easterly along 34th 32 Ave to 153rd St, and proceeding southerly along 153rd St to 35th Ave, 33 and proceeding westerly along 35th Ave to Murray St, and proceeding 34 southerly along Murray St to Northern Blvd, and proceeding easterly 35 along Northern Blvd to 154th St, and proceeding northerly along 154th St 36 to 35th Ave, and proceeding easterly along 35th Ave to 158th St, and 37 proceeding southerly along 158th St to Northern Blvd, and proceeding 38 easterly along Northern Blvd to 161st St, and proceeding northerly along 39 161st St to 35th Ave, and proceeding easterly along 35th Ave to 162nd 40 St, and proceeding southerly along 162nd St to Crocheron Ave, and 41 proceeding easterly along Crocheron Ave to 170th St, and proceeding 42 southerly along 170th St to Depot Rd, and proceeding westerly along 43 Depot Rd to 167th St extended, and proceeding southerly along 167th St 44 extended to Station Rd, and proceeding westerly along Station Rd to 45 165th St, and proceeding southerly along 165th St to Sanford Ave, and 46 proceeding westerly along Sanford Ave to 164th St, and proceeding south-47 erly along 164th St to 43rd Ave, and proceeding westerly along 43rd Ave 48 to 162nd St, and proceeding southerly along 162nd St to 45th Ave, and 49 proceeding westerly along 45th Ave to 161st St, and proceeding southerly 50 along 161st St to 46th Ave, and proceeding easterly along 46th Ave to 51 162nd St, and proceeding southerly along 162nd St to Laburnum Ave, and 52 proceeding easterly along Laburnum Ave to 163rd St, and proceeding 53 southerly along 163rd St to Oak Ave, and proceeding westerly along Oak 54 Ave to Rose Ave, and proceeding westerly along Rose Ave to Kissena Blvd, and proceeding southerly along Kissena Blvd to Booth Memorial Ave, and 56

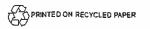


A. 9525

proceeding easterly along Booth Memorial Ave to 163rd St, and proceeding southerly along 163rd St to Horace Harding Blvd westbound, and proceeding easterly along Horace Harding Blvd westbound to 174th St, and 3 proceeding northerly along 174th St to 59th Ave, and proceeding westerly 4 along 59th Ave to Fresh Meadow Ln, and proceeding northerly along Fresh 5 Meadow Ln to 50th Ave, and proceeding easterly along 50th Ave to Utopia 6 Pkwy, and proceeding southerly along Utopia Pkwy to 56th Ave, and 7 proceeding easterly along 56th Ave to 185th St, and proceeding northerly 8 along 185th St to 50th Ave, and proceeding easterly along 50th Ave to 9 Peck Ave, and proceeding easterly along Peck Ave to 188th St, and 10 proceeding northerly along 188th St to 50th Ave, and proceeding easterly 11 along 50th Ave to 189th St, and proceeding northerly along 189th St to 12 48th Ave, and proceeding easterly along 48th Ave to 193rd St, and 13 proceeding southerly along 193rd St to 50th Ave, and proceeding westerly 14 along 50th Ave to 192nd St, and proceeding southerly along 192nd St to 15 53rd Ave, and proceeding easterly along 53rd Ave to 195th St, and 16 proceeding southerly along 195th St to 56th Ave, and proceeding easterly 17 along 56th Ave to 196th Pl, and proceeding southerly along 196th Pl to 18 Underhill Ave, and proceeding easterly along Underhill Ave to Horace 19 Harding Blvd westbound, and proceeding easterly along Horace Harding 20 Blvd westbound to 217th St, and proceeding northerly along 217th St to 21 58th Ave, and proceeding easterly along 58th Ave to 218th St, and 22 proceeding northerly along 218th St to 56th Ave, and proceeding easterly 23 along 56th Ave to Springfield Blvd, and proceeding northerly along 24 Springfield Blvd to 47th Ave, and proceeding westerly along 47th Ave to 25 217th St, and proceeding northerly along 217th St to 46th Ave, and 26 proceeding easterly along 46th Ave to Springfield Blvd, and proceeding 27 northerly along Springfield Blvd to Northern Blvd, and proceeding east-28 erly along Northern Blvd to 220th Pl, and proceeding southerly along 29 220th Pl to 46th Ave, and proceeding easterly along 46th Ave to Clover-30 dale Blvd, and proceeding southerly along Cloverdale Blvd to 56th Ave, 31 and proceeding easterly along 56th Ave to 229th St, and proceeding 32 northerly along 229th St to 53rd Ave, and proceeding easterly along 53rd 33 Ave to Horatio Pkwy, and proceeding easterly along Horatio Pkwy to E 34 Hampton Blvd, and proceeding southerly along E Hampton Blvd to 57th Rd, 35 and proceeding westerly along 57th Rd to 230th St, and proceeding north-36 erly along 230th St to 57th Ave, and proceeding westerly along 57th Ave 37 to Cloverdale Blvd, and proceeding southerly along Cloverdale Blvd to 38 57th Rd, and proceeding easterly along 57th Rd to 228th St, and proceed-39 ing southerly along 228th St to Horace Harding Blvd westbound, and 40 proceeding easterly along Horace Harding Blvd westbound to E Hampton 41 Blvd, and proceeding southerly along E Hampton Blvd to 233rd St, and 42 proceeding southerly along 233rd St to northwestern boundary of Alley 43 Pond Park, and proceeding southerly, thence westerly along said boundary 44 to 230th St, and proceeding southerly along 230th St to 73rd Ave, and 45 proceeding westerly along 73rd Ave to Cloverdale Blvd, and proceeding 46 easterly along Cloverdale Blvd to Long Island Motor Pkwy, and proceeding 47 westerly along Long Island Motor Pkwy to Springfield Blvd, and proceed-48 ing northerly along Springfield Blvd to 69th Ave, and proceeding easter-49 ly along 69th Ave to Cloverdale Blvd, and proceeding northerly along 50 Cloverdale Blvd to 67th Ave, and proceeding westerly along 67th Ave to 51 224th St, and proceeding northerly along 224th St to 65th Ave, and 52 proceeding westerly along 65th Ave to 223rd Pl, and proceeding northerly 53 along 223rd Pl to 64th Ave, and proceeding westerly along 64th Ave to 54 Springfield Blvd, and proceeding southerly along Springfield Blvd to 55 67th Ave, and proceeding westerly along 67th Ave to Bell Blvd, and 56



proceeding southerly along Bell Blvd to 69th Ave, and proceeding wester-1 ly along 69th Ave to 212th St, and proceeding northerly along 212th St to 67th Ave, and proceeding westerly along 67th Ave to 210th St, and 3 proceeding southerly along 210th St to 73rd Ave, and proceeding westerly 4 along 73rd Ave to 197th St, and proceeding northerly along 197th St to 5 67th Ave, and proceeding easterly along 67th Ave to 65th Cres, and 6 proceeding northerly along 65th Cres to 64th Ave, and proceeding wester-7 ly along 64th Ave to 64th Cir, and proceeding westerly along 64th Cir to 8 64th Ave, and proceeding westerly along 64th Ave to 188th St, and 9 proceeding southerly along 188th St to 64th Ave, and proceeding westerly 10 along 64th Ave to 185th St, and proceeding southerly along 185th St to 11 69th Ave, and proceeding westerly along 69th Ave to 183rd St, and 12 proceeding northerly along 183rd St to 67th Ave, and proceeding westerly 13 along 67th Ave to 181st St, and proceeding northerly along 181st St to 14 65th Ave, and proceeding westerly along 65th Ave to 180th St, and 15 proceeding southerly along 180th St to 67th Ave, and proceeding westerly 16 along 67th Ave to Fresh Meadow Ln, and proceeding southerly along Fresh 17 Meadow Ln to 69th Ave, and proceeding westerly along 69th Ave to 173rd 18 St, and proceeding northerly along 173rd St to 67th Ave, and proceeding 19 westerly along 67th Ave to 168th St, and proceeding southerly along 20 168th St to 69th Ave, and proceeding westerly along 69th Ave to 167th 21 St, and proceeding southerly along 167th St to 71st Ave, and proceeding 22 westerly along 71st Ave to 166th St, and proceeding southerly along 23 166th St to 72nd Ave, and proceeding westerly along 72nd Ave to 160th 24 St, and proceeding southerly along 160th St to 73rd Ave, and proceeding 25 westerly along 73rd Ave to 153rd St, and proceeding northerly along 26 153rd St to 72nd Rd, and proceeding westerly along 72nd Rd to 150th St, 27 and proceeding northerly along 150th St to 71st Rd, and proceeding 28 westerly along 71st Rd to 147th St, and proceeding northerly along 147th 29 St to 70th Rd, and proceeding easterly along 70th Rd to 150th St, and 30 proceeding northerly along 150th St to 69th Rd, and proceeding westerly 31 along 69th Rd to 68th Dr, and proceeding northerly along 68th Dr to 32 Driveway, and proceeding northerly along Driveway to 68th Ave, and 33 proceeding westerly along 68th Ave to 147th St, and proceeding northerly 34 along 147th St to Melbourne Ave, and proceeding westerly along Melbourne 35 Ave to Melbourne Ave extended, and proceeding westerly along Melbourne 36 37 Ave extended to the eastern boundary of Cedar Grove Cemetery, and proceeding southerly, thence westerly along said boundary to 140th St 38 extended, and proceeding southerly along 140th St extended to 140th St, 39 and proceeding southerly along 140th St to 68th Dr, and proceeding east-40 erly along 68th Dr to 140th St, and proceeding southerly along 140th St 41 to Jewel Ave, and proceeding westerly along Jewel Ave to 137th St, and 42 proceeding southerly along 137th St to 70th Rd, and proceeding westerly 43 along 70th Rd to 136th St, and proceeding easterly along 136th St to 44 72nd Ave, and proceeding westerly along 72nd Ave to Park Dr E, and 46 proceeding westerly along Park Dr E to 69th Rd, and proceeding westerly 47 along 69th Rd to Jewel Ave, and proceeding westerly along Jewel Ave to Grand Central Pkwy (113th Pl), and proceeding northerly along Grand 48 Central Pkwy (113th Pl) to 66th Rd, and proceeding westerly along 66th 49 Rd to 110th St, and proceeding northerly along 110th St to 65th Rd, and 50 51 proceeding westerly along 65th Rd to 108th St, and proceeding southerly along 108th St to 66th Rd, and proceeding westerly along 66th Rd to 52 Yellowstone Blvd, and proceeding southerly along Yellowstone Blvd to 53 69th Rd, and proceeding easterly along 69th Rd to 110th St, and proceed-54 ing southerly along 110th St to 70th Ave, and proceeding westerly along 55 70th Ave to 108th St, and proceeding southerly along 108th St to 71st 56



Ave, and proceeding easterly along 71st Ave to 112th St, and proceeding southerly along 112th St to 72nd Dr, and proceeding westerly along 72nd 2 Dr to Ascan Ave, and proceeding southerly along Ascan Ave to Burns St, 3 and proceeding westerly along Burns St to 69th Ave, and proceeding southerly along 69th Ave to Clyde St, and proceeding westerly along Clyde St to Yellowstone Blvd, and proceeding southerly along Yellowstone Blvd to Dane Pl, and proceeding southerly along Dane Pl to Exeter St, 7 and proceeding westerly along Exeter St to Thornton Pl, and proceeding 8 northerly along Thornton Pl to 67th Ave, and proceeding northerly along 9 67th Ave to Burns St, and proceeding westerly along Burns St to Thornton 10 Pl extended, and proceeding northerly along Thornton Pl extended to Long 11 Island RR, and proceeding westerly along Long Island RR to 63rd Ave 12 extended, and proceeding northerly along 63rd Ave extended to 63rd Ave, 13 and proceeding northerly along 63rd Ave to Booth St, and proceeding 14 westerly along Booth St to 62nd Ave, and proceeding northerly along 62nd 15 Ave to Queens Blvd, and proceeding westerly along Queens Blvd to Eliot 16 Ave, and proceeding southerly along Eliot Ave to Booth St, and proceed-17 ing westerly along Booth St to Woodhaven Blvd, and proceeding southerly 18 along Woodhaven Blvd to 62nd Dr, and proceeding westerly along 62nd Dr 19 to 84th Pl, and proceeding southerly along 84th Pl to 63rd Ave, and 20 proceeding westerly along 63rd Ave to 84th St, and proceeding northerly 21 along 84th St to Dry Harbor Rd, and proceeding northerly along Dry 22 Harbor Rd to 85th St, and proceeding northerly along 85th St to 58th 23 Ave, and proceeding westerly along 58th Ave to 84th St, and proceeding 24 westerly along 84th St to 58th Ave, and proceeding westerly along 58th 25 Ave to 82nd St, and proceeding westerly along 82nd St to 57th Rd, and 26 proceeding westerly along 57th Rd to 78th St extended, and proceeding 27 northerly along 78th St extended to I-495, and proceeding westerly along 28 I-495 to 74th St, and proceeding northerly along 74th St to 57th Ave, 29 and proceeding easterly along 57th Ave to New York Central RR, and 30 proceeding northerly along New York Central RR to 51st Ave, and proceed-31 ing westerly along 51st Ave to 73rd Pl, and proceeding northerly along 32 73rd Pl to Abandoned RR, and proceeding westerly along Abandoned RR to 33 72nd St, and proceeding northerly along 72nd St to Queens Blvd, and 34 proceeding easterly along Queens Blvd to 74th St, and proceeding north-35 erly along 74th St to 45th Ave, and proceeding easterly along 45th Ave 36 to 80th St, and proceeding southerly along 80th St to 47th Ave, and 37 proceeding easterly along 47th Ave to 82nd St, and proceeding northerly 38 along 82nd St to 45th Ave, and proceeding westerly along 45th Ave to 39 81st St, and proceeding northerly along 81st St to Broadway, and 40 proceeding westerly along Broadway to Woodside Ave, and proceeding 41 westerly along Woodside Ave to 76th St, and proceeding southerly along 76th St to 44th Ave, and proceeding westerly along 44th Ave to Long 43 Island RR, and proceeding northerly along Long Island RR to Woodside 44 Ave, and proceeding westerly along Woodside Ave to 70th St, and proceed-45 ing northerly along 70th St to I-278, and proceeding southerly along 46 I-278 to 69th St, and proceeding southerly along 69th St to Woodside 47 Ave, and proceeding westerly along Woodside Ave to 68th St, and proceed-48 ing southerly along 68th St to 43rd Ave, and proceeding westerly along 49 43rd Ave to I-278, and proceeding northerly along I-278 to 68th St, and 50 proceeding northerly along 68th St to Roosevelt Ave, and proceeding 51 westerly along Roosevelt Ave to 65th St, and proceeding northerly along 52 65th St to 38th Ave, and proceeding easterly along 38th Ave to 69th St, 53 and proceeding northerly along 69th St to 37th Rd, and proceeding 54 westerly along 37th Rd to 68th St, and proceeding northerly along 68th 55 St to 37th Ave, and proceeding westerly along 37th Ave to 65th St, and



along Broadway to 64th St, and proceeding southerly along 64th St to 37th Ave, and proceeding westerly along 37th Ave to the point of begin-3 ning. 4 Seventeenth district. In the county of Kings that portion bounded 5 17. by a line described as follows: Beginning at the point of intersection 6 of 8th Ave and 65th St, and proceeding northerly along 8th Ave to 46th 7 St, and proceeding westerly along 46th St to 7th Ave, and proceeding 8 southerly along 7th Ave to 50th St, and proceeding westerly along 50th 9 St to 6th Ave, and proceeding northerly along 6th Ave to 44th St, and 10 proceeding westerly along 44th St to 5th Ave, and proceeding northerly 11 along 5th Ave to 39th St, and proceeding easterly along 39th St to 7th 12 Ave, and proceeding easterly along 7th Ave to New York City Transit 13 Authority RR, and proceeding easterly along New York City Transit 14 Authority RR to 8th Ave extended, and proceeding southerly along 8th Ave 15 extended to 8th Ave, and proceeding southerly along 8th Ave to 39th St, and proceeding easterly along 39th St to 10th Ave, and proceeding south-17 erly along 10th Ave to 41st St, and proceeding easterly along 41st St to 18 Fort Hamilton Pkwy, and proceeding easterly along Fort Hamilton Pkwy to 19 40th St, and proceeding easterly along 40th St to 12th Ave, and proceed-20 ing northerly along 12th Ave to 38th St, and proceeding easterly along 21 38th St to 14th Ave, and proceeding northerly along 14th Ave to 36th St, 22 and proceeding easterly along 36th St to Dahill Rd, and proceeding 23 southerly along Dahill Rd to Ditmas Ave, and proceeding easterly along 24 Ditmas Ave to E 3rd St, and proceeding northerly along E 3rd St to 25 Cortelyou Rd, and proceeding easterly along Cortelyou Rd to E 4th St, 26 and proceeding northerly along E 4th St to Ave C, and proceeding wester-27 ly along Ave C to E 3rd St, and proceeding northerly along E 3rd St to 28 Beverly Rd, and proceeding easterly along Beverly Rd to Ocean Pkwy, and 29 proceeding northerly along Ocean Pkwy to Church Ave, and proceeding 30 easterly along Church Ave to E 7th St, and proceeding southerly along E 7th St to Beverly Rd, and proceeding easterly along Beverly Rd to Coney 32 Island Ave, and proceeding southerly along Coney Island Ave to Ave C, and proceeding westerly along Ave C to E 9th St, and proceeding souther-34 ly along E 9th St to Cortelyou Rd, and proceeding easterly along Cortelyou Rd to Coney Island Ave, and proceeding southerly along Coney Island 36 Ave to Dorchester Rd, and proceeding easterly along Dorchester Rd to E 37 11th St, and proceeding northerly along E 11th St to Beverly Rd, and 38 proceeding easterly along Beverly Rd to E 15th St (Marlborough Rd), and proceeding southerly along E 15th St (Marlborough Rd) to Cortelyou Rd, 40 and proceeding westerly along Cortelyou Rd to E 12th St (Westminster 41 Rd), and proceeding southerly along E 12th St (Westminster Rd) to Dorchester Rd, and proceeding easterly along Dorchester Rd to E 19th St, 43 and proceeding southerly along E 19th St to Newkirk Ave, and proceeding westerly along Newkirk Ave to E 18th St, and proceeding northerly along 45 E 18th St to Ditmas Ave, and proceeding westerly along Ditmas Ave to New 46 York City Transit Authority RR, and proceeding southerly along New York 47 City Transit Authority RR to Newkirk Ave, and proceeding westerly along 48 Newkirk Ave to E 14th St (Rugby Rd), and proceeding northerly along E 49 14th St (Rugby Rd) to Ditmas Ave, and proceeding westerly along Ditmas 50 Ave to E 12th St (Westminster Rd), and proceeding southerly along E 12th 51 St (Westminster Rd) to Newkirk Ave, and proceeding easterly along 52 Newkirk Ave to E 13th St (Argyle Rd), and proceeding southerly along E 13th. St (Argyle Rd) to Foster Ave, and proceeding easterly along Foster 54 Ave to E 19th St, and proceeding southerly along E 19th St to Long 55 Island RR, and proceeding easterly along Long Island RR to Nostrand Ave,

proceeding northerly along 65th St to Broadway, and proceeding westerly



and proceeding southerly along Nostrand Ave to Ave J, and proceeding 1 westerly along Ave J to E 29th St, and proceeding southerly along E 29th 2 St to Ave K, and proceeding easterly along Ave K to Nostrand Ave, and 3 proceeding southerly along Nostrand Ave to Ave L, and proceeding easterly along Ave L to E 31st St, and proceeding northerly along E 31st St to 5 Ave J, and proceeding easterly along Ave J to E 34th St, and proceeding 6 southerly along E 34th St to Ave K, and proceeding easterly along Ave K 7 to E 36th St, and proceeding southerly along E 36th St to Ave L, and 8 proceeding easterly along Ave L to E 37th St, and proceeding southerly 9 along E 37th St to Kings Hwy, and proceeding westerly along Kings Hwy to 10 35th St, and proceeding southerly along E 35th St to Ave M, and 11 proceeding westerly along Ave M to E 29th St, and proceeding southerly 12 along E 29th St to Ave R, and proceeding easterly along Ave R to Nost-13 rand Ave, and proceeding southerly along Nostrand Ave to Avenue S, and 14 proceeding westerly along Avenue S to E 27th St, and proceeding souther-15 ly along E 27th St to Ave T, and proceeding westerly along Ave T to E 16 23rd St, and proceeding southerly along E 23rd St to Ave V, and proceed-17 ing westerly along Ave V to E 22nd St, and proceeding northerly along E 18 22nd St to Ave U, and proceeding westerly along Ave U to Ocean Ave, and 19 proceeding northerly along Ocean Ave to Ave T, and proceeding westerly 20 along Ave T to E 18th St, and proceeding southerly along E 18th St to 21 Ave U, and proceeding westerly along Ave U to E 17th St, and proceeding 22 northerly along E 17th St to Ave T, and proceeding westerly along Ave T 23 to E 15th St, and proceeding southerly along E 15th St to Ave U, and 24 proceeding westerly along Ave U to E 12th St, and proceeding southerly 25 along E 12th St to Ave V, and proceeding easterly along Ave V to E 13th St, and proceeding southerly along E 13th St to Gravesend Neck Rd, and 27 proceeding easterly along Gravesend Neck Rd to E 14th St, and proceeding 28 southerly along E 14th St to Ave Y, and proceeding westerly along Ave Y 29 to Coney Island Ave, and proceeding northerly along Coney Island Ave to 30 Ave R, and proceeding westerly along Ave R to E 9th St, and proceeding 31 northerly along E 9th St to Ave P, and proceeding easterly along Ave P 32 to Coney Island Ave, and proceeding northerly along Coney Island Ave to 33 Ave L, and proceeding westerly along Ave L to E 4th St, and proceeding 34 southerly along E 4th St to Ave M, and proceeding westerly along Ave M 35 to E 2nd St, and proceeding southerly along E 2nd St to Ryder Ave, and 36 proceeding easterly along Ryder Ave to E 3rd St, and proceeding souther-37 ly along E 3rd St to Ave O, and proceeding westerly along Ave O to E 2nd 38 St, and proceeding southerly along E 2nd St to Quentin Rd, and proceed-39 ing westerly along Quentin Rd to McDonald Ave, and proceeding southerly 40 along McDonald Ave to Kings Hwy, and proceeding westerly along Kings Hwy 41 to W 3rd St, and proceeding southerly along W 3rd St to Highlawn Ave, 42 and proceeding westerly along Highlawn Ave to W 8th St, and proceeding 43 northerly along W 8th St to Kings Hwy, and proceeding westerly along 44 Kings Hwy to Quentin Rd, and proceeding westerly along Quentin Rd to 45 Stillwell Ave, and proceeding northerly along Stillwell Ave to Kings 46 Hwy, and proceeding westerly along Kings Hwy to Bay Pkwy, and proceeding 47 northerly along Bay Pkwy to 65th St, and proceeding westerly along 65th 48 St to 21st Ave, and proceeding northerly along 21st Ave to 64th St, and 49 proceeding easterly along 64th St to Bay Pkwy, and proceeding northerly 50 along Bay Pkwy to 62nd St, and proceeding easterly along 62nd St to 23rd 51 Ave, and proceeding northerly along 23rd Ave to 61st St, and proceeding westerly along 61st St to 21st Ave, and proceeding northerly along 21st 53 Ave to 60th St, and proceeding westerly along 60th St to 20th Ave, and 54 proceeding northerly along 20th Ave to 59th St, and proceeding westerly along 59th St to 19th Ave, and proceeding southerly along 19th Ave to



13

14

15

16

17

18

19

66th St, and proceeding westerly along 66th St to 18th Ave, and proceeding northerly along 18th Ave to 65th St, and proceeding westerly along 2 65th St to 15th Ave, and proceeding northerly along 15th Ave to 62nd St, 3 and proceeding westerly along 62nd St to 14th Ave, and proceeding south-4 erly along 14th Ave to 63rd St, and proceeding westerly along 63rd St to 13th Ave, and proceeding southerly along 13th Ave to 64th St, and proceeding westerly along 64th St to 12th Ave, and proceeding northerly 7 along 12th Ave to 63rd St, and proceeding westerly along 63rd St to 11th 8 Ave, and proceeding southerly along 11th Ave to 64th St, and proceeding 9 westerly along 64th St to 10th Ave, and proceeding southerly along 10th 10 Ave to 65th St, and proceeding westerly along 65th St to the point of 11 beginning. 12

194

18. Eighteenth district. In the county of Kings that portion bounded by a line described as follows: Beginning at the point of intersection of Wythe Ave and Ross St, and proceeding northerly along Wythe Ave to N 5th St, and proceeding easterly along N 5th St to Bedford Ave, and proceeding northerly along Bedford Ave to N 7th St, and proceeding easterly along N 7th St to Driggs Ave, and proceeding northerly along Driggs Ave to N 9th St, and proceeding easterly along N 9th St to Roebling St, and proceeding northerly along Roebling St to N 11th St, and proceeding 20 easterly along N 11th St to Union Ave, and proceeding southerly along 21 Union Ave to Richardson St, and proceeding easterly along Richardson St 22 to Leonard St, and proceeding southerly along Leonard St to Meeker Ave 23 westbound, and proceeding easterly along Meeker Ave westbound to Sutton 24 St, and proceeding northerly along Sutton St to Norman Ave, and proceed-25 ing westerly along Norman Ave to Moultrie St, and proceeding northerly 26 along Moultrie St to Meserole Ave, and proceeding westerly along Meser-27 ole Ave to Mc Guinness Blvd, and proceeding northerly along Mc Guinness 28 Blvd to Greenpoint Ave, and proceeding westerly along Greenpoint Ave to 29 Franklin St, and proceeding northerly along Franklin St to Kent St, and 30 proceeding easterly along Kent St to Manhattan Ave, and proceeding 31 northerly along Manhattan Ave to Java St, and proceeding westerly along 32 Java St to Franklin St, and proceeding northerly along Franklin St to 33 Huron St, and proceeding westerly along Huron St to the New York/Kings 34 county line, and proceeding northerly along the New York/Kings county 35 line to the Queens/Kings county line, and proceeding easterly along the 36 Queens/Kings county line to Eldert Ln, and proceeding southerly along 37 Eldert Ln to Liberty Ave, and proceeding westerly along Liberty Ave to 38 Crystal St, and proceeding southerly along Crystal St to Glenmore Ave, 39 and proceeding easterly along Glenmore Ave to Euclid Ave, and proceeding 40 southerly along Euclid Ave to Pitkin Ave, and proceeding easterly along 41 Pitkin Ave to Pine St, and proceeding southerly along Pine St to Belmont 42 Ave, and proceeding westerly along Belmont Ave to Doscher St, and 43 proceeding northerly along Doscher St to Pitkin Ave, and proceeding 44 westerly along Pitkin Ave to Crystal St, and proceeding southerly along 45 Crystal St to Sutter Ave, and proceeding easterly along Sutter Ave to 46 Euclid Ave, and proceeding southerly along Euclid Ave to Dumont Ave 47 extended, and proceeding westerly along Dumont Ave extended to Fountain 48 Ave, and proceeding northerly along Fountain Ave to Sutter Ave, and 49 proceeding westerly along Sutter Ave to Montauk Ave, and proceeding 50 northerly along Montauk Ave to Belmont Ave, and proceeding westerly 51 along Belmont Ave to Berriman St, and proceeding southerly along Berri-52 man St to Blake Ave, and proceeding westerly along Blake Ave to Shepherd 53 Ave, and proceeding northerly along Shepherd Ave to Sutter Ave, and 54 proceeding westerly along Sutter Ave to Elton St, and proceeding north-55 erly along Elton St to Belmont Ave, and proceeding easterly along



Belmont Ave to Essex St, and proceeding northerly along Essex St to 2 Pitkin Ave, and proceeding westerly along Pitkin Ave to Linwood St, and proceeding northerly along Linwood St to Glenmore Ave, and proceeding westerly along Glenmore Ave to Elton St, and proceeding southerly along 5 Elton St to Pitkin Ave, and proceeding westerly along Pitkin Ave to 6 Cleveland St, and proceeding southerly along Cleveland St to Belmont Ave, and proceeding westerly along Belmont Ave to Warwick St, and 7 proceeding northerly along Warwick St to Glenmore Ave, and proceeding 8 9 westerly along Glenmore Ave to Jerome St, and proceeding southerly along 10 Jerome St to Pitkin Ave, and proceeding westerly along Pitkin Ave to Schenck Ave, and proceeding southerly along Schenck Ave to Belmont Ave, 11 and proceeding easterly along Belmont Ave to Barbey St, and proceeding 12 southerly along Barbey St to Blake Ave, and proceeding westerly along 13 Blake Ave to Hendrix St, and proceeding northerly along Hendrix St to 14 Pitkin Ave, and proceeding westerly along Pitkin Ave to Van Siclen Ave, 15 16 and proceeding northerly along Van Siclen Ave to Atlantic Ave, and proceeding westerly along Atlantic Ave to Bradford St, and proceeding 17 southerly along Bradford St to Liberty Ave, and proceeding westerly 18 19 along Liberty Ave to Wyona St, and proceeding northerly along Wyona St 20 to Atlantic Ave, and proceeding westerly along Atlantic Ave to New 21 Jersey Ave, and proceeding southerly along New Jersey Ave to Glenmore Ave, and proceeding westerly along Glenmore Ave to Pennsylvania Ave, and 22 23 proceeding southerly along Pennsylvania Ave to Pitkin Ave, and proceed-24 ing westerly along Pitkin Ave to Georgia Ave, and proceeding northerly along Georgia Ave to Liberty Ave, and proceeding easterly along Liberty 25 Ave to Sheffield Ave, and proceeding northerly along Sheffield Ave to 26 27 Fulton St, and proceeding westerly along Fulton St to E New York Ave, and proceeding westerly along E New York Ave to Atlantic Ave, and 28 29 proceeding westerly along Atlantic Ave to Jardine Pl, and proceeding 30 northerly along Jardine Pl to Herkimer St, and proceeding westerly along 31 Herkimer St to Sackman St, and proceeding northerly along Sackman St to 32 Fulton St, and proceeding westerly along Fulton St to Stone Ave, and 33 proceeding northerly along Stone Ave to Macdougal St, and proceeding 34 westerly along Macdougal St to Rockaway Ave, and proceeding northerly along Rockaway Ave to Sumpter St, and proceeding easterly along Sumpter 35 36 St to Stone Ave, and proceeding northerly along Stone Ave to Broadway, 37 and proceeding westerly along Broadway to Thomas S Boland St (Hopkinson Ave), and proceeding southerly along Thomas S Boland St (Hopkinson Ave) 38 39 to Macon St, and proceeding westerly along Macon St to Saratoga Ave, and 40 proceeding northerly along Saratoga Ave to Broadway, and proceeding 41 westerly along Broadway to Putnam Ave, and proceeding westerly along 42 Putnam Ave to Howard Ave, and proceeding northerly along Howard Ave to 43 Broadway, and proceeding westerly along Broadway to Gates Ave, and proceeding westerly along Gates Ave to Ralph Ave, and proceeding north-44 45 erly along Ralph Ave to Broadway, and proceeding westerly along Broadway 46 to Van Buren St, and proceeding westerly along Van Buren St to Reid Ave, 47 and proceeding northerly along Reid Ave to Dekalb Ave, and proceeding westerly along Dekalb Ave to Lewis Ave, and proceeding southerly along 48 49 Lewis Ave to Rosciusko St, and proceeding westerly along Kosciusko St to 50 Throop Ave, and proceeding northerly along Throop Ave to Willoughby Ave, 51 and proceeding westerly along Willoughby Ave to Tompkins Ave, and 52 proceeding northerly along Tompkins Ave to Vernon Ave, and proceeding 53 westerly along Vernon Ave to Marcy Ave, and proceeding northerly along 54 Marcy Ave to Myrtle Ave, and proceeding westerly along Myrtle Ave to Spencer St, and proceeding northerly along Spencer St to Flushing Ave, 55 and proceeding easterly along Flushing Ave to Harrison Ave, and proceed-56



ing northerly along Harrison Ave to Wallabout St, and proceeding easterly along Wallabout St to Throop Ave, and proceeding southerly along Throop Ave to Gerry St, and proceeding easterly along Gerry St to Broadway, and proceeding westerly along Broadway to Lorimer St, and proceed-4 ing northerly along Lorimer St to Boerum St, and proceeding westerly 5 along Boerum St to Broadway, and proceeding westerly along Broadway to S 9th St, and proceeding westerly along S 9th St to Marcy Ave, and 7 proceeding southerly along Marcy Ave to Division Ave, and proceeding 8 westerly along Division Ave to Driggs Ave, and proceeding northerly 9 along Driggs Ave to S 8th St, and proceeding easterly along S 8th St to 10 Roebling St, and proceeding northerly along Roebling St to Broadway, and 11 proceeding westerly along Broadway to Bedford Ave, and proceeding south-12 erly along Bedford Ave to Division Ave, and proceeding westerly along 13 Division Ave to Bedford Ave, and proceeding southerly along Bedford Ave to Morton St, and proceeding westerly along Morton St to Juliana Pl, and 15 proceeding southerly along Juliana Pl to Clymer St, and proceeding east-16 erly along Clymer St to Bedford Ave, and proceeding southerly along 17 Bedford Ave to Ross St, and proceeding westerly along Ross St to the 18 point of beginning. 19

196

19. Nineteenth district. In the county of Kings that portion bounded 20 by a line described as follows: Beginning at the point of intersection 21 of Ave U and E 12th St, and proceeding easterly along Ave U to E 15th 22 St, and proceeding northerly along E 15th St to Ave T, and proceeding 23 easterly along Ave T to E 17th St, and proceeding southerly along E 17th 24 St to Ave U, and proceeding easterly along Ave U to E 18th St, and 25 proceeding northerly along E 18th St to Ave T, and proceeding easterly 26 along Ave T to Ocean Ave, and proceeding southerly along Ocean Ave to 27 Ave U, and proceeding easterly along Ave U to E 22nd St, and proceeding 28 southerly along E 22nd St to Ave V, and proceeding easterly along Ave V 29 to E 23rd St, and proceeding northerly along E 23rd St to Ave T, and 30 proceeding easterly along Ave T to E 27th St, and proceeding northerly 31 along E 27th St to Avenue S, and proceeding easterly along Avenue S to 32 Nostrand Ave, and proceeding northerly along Nostrand Ave to Ave R, and 33 proceeding westerly along Ave R to E 29th St, and proceeding northerly 34 along E 29th St to Ave M, and proceeding easterly along Ave M to E 35th 35 St, and proceeding northerly along E 35th St to Kings Hwy, and proceeding northerly along Kings Hwy to E 37th St, and proceeding northerly 37 along E 37th St to Ave L, and proceeding easterly along Ave L to Over-38 baugh Pl, and proceeding easterly along Overbaugh Pl to Kings Hwy, and 39 proceeding northerly along Kings Hwy to E 41st St, and proceeding southerly along E 41st St to Troy Ave, and proceeding southerly along Troy 41 Ave to Ave M, and proceeding easterly along Ave M to E 45th St, and 42 proceeding northerly along E 45th St to Ave L, and proceeding easterly 43 along Ave L to E 46th St, and proceeding southerly along E 46th St to 44 Ave M, and proceeding easterly along Ave M to E 47th St, and proceeding 45 northerly along E 47th St to Ave L, and proceeding easterly along Ave L 46 to Ralph Ave, and proceeding northerly along Ralph Ave to Foster Ave, 47 and proceeding easterly along Foster Ave to Rockaway Pkwy, and proceed-48 ing northerly along Rockaway Pkwy to Ditmas Ave, and proceeding easterly 49 along Ditmas Ave to E 98th St, and proceeding northerly along E 98th St 50 to Livonia Ave, and proceeding easterly along Livonia Ave to Legion St, and proceeding northerly along Legion St to Dumont Ave, and proceeding 52 easterly along Dumont Ave to Saratoga Ave, and proceeding southerly 53 along Saratoga Ave to Livonia Ave, and proceeding easterly along Livonia Ave to Strauss St, and proceeding northerly along Strauss St to Dumont 55 Ave, and proceeding easterly along Dumont Ave to Herzl St, and proceed-



A. 9525

ing northerly along Herzl St to Blake Ave, and proceeding easterly along Blake Ave to Amboy St, and proceeding southerly along Amboy St to Dumont 2 Ave, and proceeding easterly along Dumont Ave to Thomas S Boland St 3 (Hopkinson Ave), and proceeding southerly along Thomas S Boland St 4 (Hopkinson Ave) to Livonia Ave, and proceeding easterly along Livonia 5 Ave to Watkins St, and proceeding southerly along Watkins St to River-6 dale Ave, and proceeding easterly along Riverdale Ave to Stone Ave, and 7 proceeding northerly along Stone Ave to Dumont Ave, and proceeding east-8 erly along Dumont Ave to Powell St, and proceeding northerly along 9 Powell St to Sutter Ave, and proceeding westerly along Sutter Ave to 10 Sackman St, and proceeding northerly along Sackman St to Belmont Ave, 11 and proceeding easterly along Belmont Ave to Junius St, and proceeding 12 southerly along Junius St to Sutter Ave, and proceeding easterly along 13 Sutter Ave to Hinsdale St, and proceeding northerly along Hinsdale St to 14 Pitkin Ave, and proceeding westerly along Pitkin Ave to Watkins St, and 15 proceeding northerly along Watkins St to Glenmore Ave, and proceeding 16 easterly along Glenmore Ave to Stone Ave, and proceeding northerly along 17 Stone Ave to E New York Ave, and proceeding westerly along E New York 18 Ave to Rockaway Ave, and proceeding northerly along Rockaway Ave to 19 Bergen St, and proceeding westerly along Bergen St to Thomas S Boland St 20 (Hopkinson Ave), and proceeding northerly along Thomas S Boland St 21 (Hopkinson Ave) to Dean St, and proceeding easterly along Dean St to 22 Eastern Pkwy, and proceeding easterly along Eastern Pkwy to Fulton St, 23 and proceeding easterly along Fulton St to Sackman St, and proceeding 24 southerly along Sackman St to Herkimer St, and proceeding easterly along 25 Herkimer St to Jardine Pl, and proceeding southerly along Jardine Pl to 26 Atlantic Ave, and proceeding easterly along Atlantic Ave to E New York 27 Ave, and proceeding easterly along E New York Ave to Fulton St, and 28 proceeding easterly along Fulton St to Sheffield Ave, and proceeding 29 southerly along Sheffield Ave to Liberty Ave, and proceeding westerly 30 along Liberty Ave to Georgia Ave, and proceeding southerly along Georgia 31 Ave to Pitkin Ave, and proceeding easterly along Pitkin Ave to Pennsyl-32 vania Ave, and proceeding northerly along Pennsylvania Ave to Glenmore 33 Ave, and proceeding easterly along Glenmore Ave to New Jersey Ave, and 34 proceeding northerly along New Jersey Ave to Atlantic Ave, and proceed-35 ing easterly along Atlantic Ave to Wyona St, and proceeding southerly 36 along Wyona St to Liberty Ave, and proceeding easterly along Liberty Ave 37 to Bradford St, and proceeding northerly along Bradford St to Atlantic 38 Ave, and proceeding easterly along Atlantic Ave to Van Siclen Ave, and 39 proceeding southerly along Van Siclen Ave to Pitkin Ave, and proceeding 40 easterly along Pitkin Ave to Hendrix St, and proceeding southerly along 41 Hendrix St to Blake Ave, and proceeding easterly along Blake Ave to 42 Barbey St, and proceeding northerly along Barbey St to Belmont Ave, and 43 proceeding westerly along Belmont Ave to Schenck Ave, and proceeding 44 northerly along Schenck Ave to Pitkin Ave, and proceeding easterly along 45 Pitkin Ave to Jerome St, and proceeding northerly along Jerome St to 46 Glenmore Ave, and proceeding easterly along Glenmore Ave to Warwick St, 47 and proceeding southerly along Warwick St to Belmont Ave, and proceeding 48 easterly along Belmont Ave to Cleveland St, and proceeding northerly 49 along Cleveland St to Pitkin Ave, and proceeding easterly along Pitkin 50 Ave to Elton St, and proceeding northerly along Elton St to Glenmore 51 Ave, and proceeding easterly along Glenmore Ave to Linwood St, and 52 proceeding southerly along Linwood St to Pitkin Ave, and proceeding 53 54 easterly along Pitkin Ave to Essex St, and proceeding southerly along Essex St to Belmont Ave, and proceeding westerly along Belmont Ave to 55 Elton St, and proceeding southerly along Elton St to Sutter Ave, and



S. 6696 198 A. 9525

proceeding easterly along Sutter Ave to Shepherd Ave, and proceeding southerly along Shepherd Ave to Blake Ave, and proceeding easterly along 2 Blake Ave to Berriman St, and proceeding northerly along Berriman St to 3 Belmont Ave, and proceeding easterly along Belmont Ave to Montauk Ave, 4 and proceeding southerly along Montauk Ave to Sutter Ave, and proceeding 5 easterly along Sutter Ave to Fountain Ave, and proceeding southerly along Fountain Ave to Dumont Ave extended, and proceeding easterly along 7 Dumont Ave extended to Euclid Ave, and proceeding northerly along Euclid 8 Ave to Sutter Ave, and proceeding westerly along Sutter Ave to Crystal 9 St, and proceeding northerly along Crystal St to Pitkin Ave, and 10 proceeding easterly along Pitkin Ave to Doscher St, and proceeding 11 southerly along Doscher St to Belmont Ave, and proceeding easterly along 12 Belmont Ave to Pine St, and proceeding northerly along Pine St to Pitkin 13 Ave, and proceeding westerly along Pitkin Ave to Euclid Ave, and proceeding northerly along Euclid Ave to Glenmore Ave, and proceeding 15 westerly along Glenmore Ave to Crystal St, and proceeding northerly 16 along Crystal St to Liberty Ave, and proceeding easterly along Liberty 17 Ave to Eldert Ln, and proceeding northerly along Eldert Ln to the 18 Queens/Kings county line, and proceeding easterly then southerly along 19 the Queens/Kings county line to Flatbush Ave, and proceeding northerly 20 along Flatbush Ave to Avenue S, and proceeding westerly along Avenue S 21 to Hendrickson St, and proceeding northerly along Hendrickson St to 22 Quentin Rd, and proceeding westerly along Quentin Rd to Coleman St, and 23 proceeding northerly along Coleman St to Ave P, and proceeding westerly 24 along Ave P to E 36th St, and proceeding northerly along E 36th St to 25 Flatlands Ave, and proceeding westerly along Flatlands Ave to Avenue N, 26 and proceeding westerly along Avenue N to Kings Hwy, and proceeding 27 southerly along Kings Hwy to Nostrand Ave, and proceeding southerly 28 along Nostrand Ave to Gerritsen Ave, and proceeding southerly along Gerritsen Ave to Brown St, and proceeding southerly along Brown St to 30 Avenue S, and proceeding westerly along Avenue S to Haring St, and 31 proceeding southerly along Haring St to Ave T, and proceeding westerly 32 along Ave T to Nostrand Ave, and proceeding southerly along Nostrand Ave to Ave U, and proceeding easterly along Ave U to Coyle St, and proceed-34 ing northerly along Coyle St to Gerritsen Ave, and proceeding southerly 35 along Gerritsen Ave to Whitney Ave, and proceeding westerly along Whit-36 ney Ave to Knapp St, and proceeding southerly along Knapp St to Ave Y, 37 and proceeding westerly along Ave Y to Coyle St, and proceeding souther-38 ly along Coyle St to Ave Z, and proceeding westerly along Ave Z to E 39 28th St, and proceeding northerly along E 28th St to Ave Y, and proceed-40 ing westerly along Ave Y to E 14th St, and proceeding northerly along E 41 14th St to Gravesend Neck Rd, and proceeding westerly along Gravesend 42 Neck Rd to E 13th St, and proceeding northerly along E 13th St to Ave V, 43 and proceeding westerly along Ave V to E 12th St, and proceeding north-44 erly along E 12th St to the point of beginning. 45 46

20. Twentieth district. In the county of Kings that portion bounded by a line described as follows: Beginning at the point of intersection of 2nd Ave and 62nd St, and proceeding northerly along 2nd Ave to 49th St, and proceeding easterly along 49th St to 3rd Ave southbound, and proceeding southerly along 3rd Ave southbound to 50th St, and proceeding easterly along 50th St to 3rd Ave northbound, and proceeding northerly along 3rd Ave northbound to 49th St, and proceeding easterly along 49th St to 4th Ave, and proceeding northerly along 4th Ave to 18th St, and proceeding westerly along 18th St to 3rd Ave northbound, and proceeding northerly along 3rd Ave northbound to 3rd Ave, and proceeding northerly along 3rd Ave northbound to 8th St, and proceeding westerly along 8th St

47

48

49

50

51

52

53

54

55

56



A. 9525

to 2nd Ave, and proceeding northerly along 2nd Ave to 2nd Ave\_extended, 1 and proceeding easterly along 2nd Ave extended to eastern shoreline of 2 Gowanus Canal, and proceeding northerly along said shoreline to 1st St, 3 and proceeding easterly along 1st St to Whitwell Pl, and proceeding 4 northerly along Whitwell Pl to Carroll St, and proceeding easterly along Carroll St to 4th Ave, and proceeding southerly along 4th Ave to 6 Garfield Pl, and proceeding easterly along Garfield Pl to 6th Ave, and 7 proceeding northerly along 6th Ave to St Marks Ave, and proceeding east-8 erly along St Marks Ave to Grand Ave, and proceeding northerly along 9 Grand Ave to Bergen St, and proceeding easterly along Bergen St to Clas-10 son Ave, and proceeding southerly along Classon Ave to Prospect Pl, and 11 proceeding easterly along Prospect Pl to New York City Transit Authority 12 RR, and proceeding northerly along New York City Transit Authority RR to Bergen St, and proceeding easterly along Bergen St to Franklin Ave, and 14 proceeding southerly along Franklin Ave to Prospect Pl, and proceeding 15 easterly along Prospect Pl to Bedford Ave, and proceeding southerly 16 along Bedford Ave to Sterling Pl, and proceeding easterly along Sterling 17 Pl to Brooklyn Ave, and proceeding southerly along Brooklyn Ave to St 18 Johns Pl, and proceeding easterly along St Johns Pl to Troy Ave, and 19 proceeding northerly along Troy Ave to Sterling Pl, and proceeding east-20 erly along Sterling Pl to Eastern Pkwy, and proceeding easterly along 21 Eastern Pkwy to Thomas S Boland St (Hopkinson Ave), and proceeding 22 northerly along Thomas S Boland St (Hopkinson Ave) to Bergen St, and 23 proceeding easterly along Bergen St to Rockaway Ave, and proceeding southerly along Rockaway Ave to E New York Ave, and proceeding easterly 25 along E New York Ave to Stone Ave, and proceeding southerly along Stone 26 Ave to Glenmore Ave, and proceeding westerly along Glenmore Ave to 27 Watkins St, and proceeding southerly along Watkins St to Pitkin Ave, and 28 proceeding easterly along Pitkin Ave to Hinsdale St, and proceeding 29 southerly along Hinsdale St to Sutter Ave, and proceeding westerly along 30 Sutter Ave to Junius St, and proceeding northerly along Junius St to 31 Belmont Ave, and proceeding westerly along Belmont Ave to Sackman St, 32 and proceeding southerly along Sackman St to Sutter Ave, and proceeding 33 easterly along Sutter Ave to Powell St, and proceeding southerly along 34 Powell St to Dumont Ave, and proceeding westerly along Dumont Ave to 35 36 Stone Ave, and proceeding southerly along Stone Ave to Riverdale Ave, and proceeding westerly along Riverdale Ave to Watkins St, and proceed-37 38 ing northerly along Watkins St to Livonia Ave, and proceeding westerly 39 along Livonia Ave to Thomas S Boland St (Hopkinson Ave), and proceeding 40 northerly along Thomas S Boland St (Hopkinson Ave) to Dumont Ave, and 41 proceeding westerly along Dumont Ave to Amboy St, and proceeding north-42 erly along Amboy St to Blake Ave, and proceeding westerly along Blake 43 Ave to Herzl St, and proceeding southerly along Herzl St to Dumont Ave, and proceeding westerly along Dumont Ave to Strauss St, and proceeding 44 southerly along Strauss St to Livonia Ave, and proceeding westerly along 45 46 Livonia Ave to Saratoga Ave, and proceeding northerly along Saratoga Ave to Dumont Ave, and proceeding westerly along Dumont Ave to Legion St, 47 and proceeding southerly along Legion St to Livonia Ave, and proceeding 48 49 westerly along Livonia Ave to E 98th St, and proceeding southerly along 50 E 98th St to Church Ave, and proceeding westerly along Church Ave to Bedford Ave, and proceeding northerly along Bedford Ave to Hawthorne St, 51 52 and proceeding westerly along Hawthorne St to Flatbush Ave, and proceeding northerly along Flatbush Ave to Washington Ave, and proceeding 53 northerly along Washington Ave to New York City Transit Authority RR, 54 and proceeding northerly along New York City Transit Authority RR to 55 Eastern Pkwy, and proceeding westerly along Eastern Pkwy to Plaza St E, 56



and proceeding westerly along Plaza St E to Plaza St W, and proceeding westerly along Plaza St W to Grand Army Plz, and proceeding northerly along Grand Army Plz to Flatbush Ave, and proceeding northerly along 3 Flatbush Ave to Sterling Pl, and proceeding westerly along Sterling Pl to 7th Ave, and proceeding southerly along 7th Ave to 2nd St, and 5 proceeding westerly along 2nd St to 5th Ave, and proceeding southerly 6 along 5th Ave to 6th St, and proceeding westerly along 6th St to 4th 7 Ave, and proceeding southerly along 4th Ave to 16th St, and proceeding 8 easterly along 16th St to 5th Ave, and proceeding southerly along 5th 9 Ave to 44th St, and proceeding easterly along 44th St to 6th Ave, and 10 proceeding southerly along 6th Ave to 50th St, and proceeding easterly 11 along 50th St to 7th Ave, and proceeding northerly along 7th Ave to 46th 12 St, and proceeding easterly along 46th St to 8th Ave, and proceeding 13 southerly along 8th Ave to Long Island RR, and proceeding westerly along 14 Long Island RR to 6th Ave, and proceeding northerly along 6th Ave to 15 62nd St, and proceeding westerly along 62nd St to 5th Ave, and proceed-16 ing southerly along 5th Ave to 63rd St, and proceeding westerly along 17 63rd St to 3rd Ave northbound, and proceeding northerly along 3rd Ave 18 northbound to 61st St extended, and proceeding westerly along 61st St 19 extended to 3rd Ave southbound, and proceeding southerly along 3rd Ave 20 southbound to 62nd St, and proceeding westerly along 62nd St to the 21 point of beginning. 22

21. Twenty-first district. In the county of Kings that portion bounded 23 by a line described as follows: Beginning at the point of intersection 24 of Overbaugh Pl and Ave L, and proceeding westerly along Ave L to E 36th 25 St, and proceeding northerly along E 36th St to Ave K, and proceeding 26 westerly along Ave K to E 34th St, and proceeding northerly along E 34th 27 St to Ave J, and proceeding westerly along Ave J to E 31st St, and 28 proceeding southerly along E 31st St to Ave L, and proceeding westerly 29 along Ave L to Nostrand Ave, and proceeding northerly along Nostrand Ave 30 to Ave K, and proceeding westerly along Ave K to E 29th St, and proceed-31 ing northerly along E 29th St to Ave J, and proceeding easterly along 32 Ave J to Nostrand Ave, and proceeding northerly along Nostrand Ave to 33 Long Island RR, and proceeding westerly along Long Island RR to E 19th 34 St, and proceeding northerly along E 19th St to Foster Ave, and proceed-35 ing westerly along Foster Ave to E 13th St (Argyle Rd), and proceeding northerly along E 13th St (Argyle Rd) to Newkirk Ave, and proceeding 37 westerly along Newkirk Ave to E 12th St (Westminster Rd), and proceeding 38 northerly along E 12th St (Westminster Rd) to Ditmas Ave, and proceeding 39 easterly along Ditmas Ave to E 14th St (Rugby Rd), and proceeding south-40 erly along E 14th St (Rugby Rd) to Newkirk Ave, and proceeding easterly 41 along Newkirk Ave to New York City Transit Authority RR, and proceeding 42 northerly along New York City Transit Authority RR to Ditmas Ave, and 43 proceeding easterly along Ditmas Ave to E 18th St, and proceeding south-44 erly along E 18th St to Newkirk Ave, and proceeding easterly along 45 Newkirk Ave to E 19th St, and proceeding northerly along E 19th St to 46 Dorchester Rd, and proceeding westerly along Dorchester Rd to E 12th St 47 (Westminster Rd), and proceeding northerly along E 12th St (Westminster 48 Rd) to Cortelyou Rd, and proceeding easterly along Cortelyou Rd to E 49 15th St (Marlborough Rd), and proceeding northerly along E 15th St 50 (Marlborough Rd) to Beverly Rd, and proceeding westerly along Beverly Rd 51 to E 11th St, and proceeding southerly along E 11th St to Dorchester Rd, 52 and proceeding westerly along Dorchester Rd to Coney Island Ave, and 53 proceeding northerly along Coney Island Ave to Cortelyou Rd, and proceeding westerly along Cortelyou Rd to E 9th St, and proceeding 55 northerly along E 9th St to Ave C, and proceeding easterly along Ave C



201

A. 9525

55

56

to Coney Island Ave, and proceeding northerly along Coney Island Ave to 1 Beverly Rd, and proceeding westerly along Beverly Rd to E 7th St, and 2 proceeding northerly along E 7th St to Church Ave, and proceeding 3 westerly along Church Ave to Ocean Pkwy, and proceeding southerly along Ocean Pkwy to Beverly Rd, and proceeding westerly along Beverly Rd to E 5 3rd St, and proceeding southerly along E 3rd St to Ave C, and proceeding 6 easterly along Ave C to E 4th St, and proceeding southerly along E 4th 7 St to Cortelyou Rd, and proceeding westerly along Cortelyou Rd to E 3rd 8 St, and proceeding southerly along E 3rd St to Ditmas Ave, and proceed-9 ing westerly along Ditmas Ave to Dahill Rd, and proceeding northerly 10 along Dahill Rd to 36th St, and proceeding westerly along 36th St to 11 14th Ave, and proceeding southerly along 14th Ave to 38th St, and 12 proceeding westerly along 38th St to 12th Ave, and proceeding southerly 13 along 12th Ave to 40th St, and proceeding westerly along 40th St to Fort 14 Hamilton Pkwy, and proceeding westerly along Fort Hamilton Pkwy to 41st 15 St, and proceeding westerly along 41st St to 10th Ave, and proceeding 16 northerly along 10th Ave to 39th St, and proceeding westerly along 39th 17 St to 8th Ave, and proceeding northerly along 8th Ave to 8th Ave 18 extended, and proceeding northerly along 8th Ave extended to New York 19 City Transit Authority RR, and proceeding westerly along New York City 20 Transit Authority RR to 7th Ave, and proceeding westerly along 7th Ave 21 to 39th St, and proceeding westerly along 39th St to 5th Ave, and 22 proceeding northerly along 5th Ave to 16th St, and proceeding westerly 23 along 16th St to 4th Ave, and proceeding northerly along 4th Ave to 6th 24 St, and proceeding easterly along 6th St to 5th Ave, and proceeding 25 northerly along 5th Ave to 2nd St, and proceeding easterly along 2nd St 26 to 7th Ave, and proceeding northerly along 7th Ave to Sterling Pl, and 27 proceeding easterly along Sterling Pl to Flatbush Ave, and proceeding 28 southerly along Flatbush Ave to Grand Army Plz, and proceeding southerly 29 along Grand Army Plz to Plaza St W, and proceeding easterly along Plaza 30 St W to Plaza St E, and proceeding easterly along Plaza St E to Eastern 31 Pkwy, and proceeding easterly along Eastern Pkwy to New York City Trans-32 it Authority RR, and proceeding southerly along New York City Transit 33 Authority RR to Washington Ave, and proceeding southerly along Washing-34 ton Ave to Flatbush Ave, and proceeding southerly along Flatbush Ave to 35 Hawthorne St, and proceeding easterly along Hawthorne St to Bedford Ave, 36 and proceeding southerly along Bedford Ave to Church Ave, and proceeding 37 easterly along Church Ave to E 98th St, and proceeding southerly along E 38 98th St to Ditmas Ave, and proceeding westerly along Ditmas Ave to Rock-39 away Pkwy, and proceeding southerly along Rockaway Pkwy to Foster Ave, 40 and proceeding westerly along Foster Ave to Ralph Ave, and proceeding 41 southerly along Ralph Ave to Ave L, and proceeding westerly along Ave L 42 to E 47th St, and proceeding southerly along E 47th St to Ave M, and 43 proceeding westerly along Ave M to E 46th St, and proceeding northerly 44 along E 46th St to Ave L, and proceeding westerly along Ave L to E 45th 45 St, and proceeding southerly along E 45th St to Ave M, and proceeding 46 westerly along Ave M to Troy Ave, and proceeding northerly along Troy 47 Ave to E 41st St, and proceeding northerly along E 41st St to Kings Hwy, 48 and proceeding southerly along Kings Hwy to Overbaugh Pl, and proceeding 49 westerly along Overbaugh Pl to Ave L to point of beginning. 50 22. Twenty-second district. In the county of Kings that portion bound-51 ed by a line described as follows: Beginning at the point of inter-52 section of Belt Pkwy and Bay 19th St extended, and proceeding westerly 53 then northerly along Belt Pkwy to 69th St, and proceeding easterly along 54



69th St to Shore Rd, and proceeding northerly along Shore Rd to Wakeman

Pl, and proceeding easterly along Wakeman Pl to 3rd Ave, and proceeding

southerly along 3rd Ave to 67th St, and proceeding easterly along 67th St to 4th Ave, and proceeding southerly along 4th Ave to 69th St, and 2 proceeding easterly along 69th St to 5th Ave, and proceeding southerly along 5th Ave to Ovington Ave, and proceeding easterly along Ovington Ave to 7th Ave, and proceeding northerly along 7th Ave to 68th St, and 5 proceeding easterly along 68th St to Fort Hamilton Pkwy, and proceeding 6 easterly along Fort Hamilton Pkwy to 65th St, and proceeding easterly 7 along 65th St to 10th Ave, and proceeding northerly along 10th Ave to 8 64th St, and proceeding easterly along 64th St to 11th Ave, and proceed-9 ing northerly along 11th Ave to 63rd St, and proceeding easterly along 10 63rd St to 12th Ave, and proceeding southerly along 12th Ave to 64th St, 11 and proceeding easterly along 64th St to 13th Ave, and proceeding north-12 erly along 13th Ave to 63rd St, and proceeding easterly along 63rd St to 13 14th Ave, and proceeding northerly along 14th Ave to 62nd St, and 14 proceeding easterly along 62nd St to 15th Ave, and proceeding southerly 15 along 15th Ave to 65th St, and proceeding easterly along 65th St to 18th 16 Ave, and proceeding southerly along 18th Ave to 66th St, and proceeding 17 easterly along 66th St to 19th Ave, and proceeding northerly along 19th 18 Ave to 59th St, and proceeding easterly along 59th St to 20th Ave, and 19 proceeding southerly along 20th Ave to 60th St, and proceeding easterly 20 along 60th St to 21st Ave, and proceeding southerly along 21st Ave to 21 61st St, and proceeding easterly along 61st St to 23rd Ave, and proceed-22 ing southerly along 23rd Ave to 62nd St, and proceeding westerly along 23 62nd St to Bay Pkwy, and proceeding southerly along Bay Pkwy to 64th St, 24 and proceeding westerly along 64th St to 21st Ave, and proceeding south-25 erly along 21st Ave to 65th St, and proceeding easterly along 65th St to 26 Bay Pkwy, and proceeding southerly along Bay Pkwy to Kings Hwy, and 27 proceeding easterly along Kings Hwy to Stillwell Ave, and proceeding 28 southerly along Stillwell Ave to Quentin Rd, and proceeding easterly 29 along Quentin Rd to Kings Hwy, and proceeding easterly along Kings Hwy 30 to W 8th St, and proceeding southerly along W 8th St to Highlawn Ave, 31 and proceeding easterly along Highlawn Ave to W 3rd St, and proceeding 32 northerly along W 3rd St to Kings Hwy, and proceeding easterly along 33 Kings Hwy to McDonald Ave, and proceeding northerly along McDonald Ave 34 to Quentin Rd, and proceeding easterly along Quentin Rd to E 2nd St, and 35 proceeding northerly along E 2nd St to Ave O, and proceeding easterly 36 along Ave O to E 3rd St, and proceeding northerly along E 3rd St to 37 Ryder Ave, and proceeding westerly along Ryder Ave to E 2nd St, and 38 proceeding northerly along E 2nd St to Ave M, and proceeding easterly 39 along Ave M to E 4th St, and proceeding northerly along E 4th St to Ave 40 L, and proceeding easterly along Ave L to Coney Island Ave, and proceed-41 ing southerly along Coney Island Ave to Ave P, and proceeding westerly 42 along Ave P to E 9th St, and proceeding southerly along E 9th St to Ave 43 R, and proceeding easterly along Ave R to Coney Island Ave, and proceed-44 ing southerly along Coney Island Ave to Ave Y, and proceeding easterly 45 along Ave Y to E 28th St, and proceeding southerly along E 28th St to 46 Ave Z, and proceeding easterly along Ave Z to Coyle St, and proceeding 47 northerly along Coyle St to Ave Y, and proceeding easterly along Ave Y 48 to Knapp St, and proceeding northerly along Knapp St to Whitney Ave, and 49 proceeding easterly along Whitney Ave to Gerritsen Ave, and proceeding 50 northerly along Gerritsen Ave to Coyle St, and proceeding southerly 51 along Coyle St to Ave U, and proceeding westerly along Ave U to Nostrand 52 Ave, and proceeding northerly along Nostrand Ave to Ave T, and proceed-53 ing .easterly along Ave T to Haring St, and proceeding northerly along 54 Haring St to Avenue S, and proceeding easterly along Avenue S to Brown 55 St, and proceeding northerly along Brown St to Gerritsen Ave, and



proceeding northerly along Gerritsen Ave to Nostrand Ave, and proceeding 1 northerly along Nostrand Ave to Kings Hwy, and proceeding northerly 2 along Kings Hwy to Avenue N, and proceeding easterly along Avenue N to Flatlands Ave, and proceeding easterly along Flatlands Ave to E 36th St, 4 and proceeding southerly along E 36th St to Ave P, and proceeding east-5 erly along Ave P to Coleman St, and proceeding southerly along Coleman 6 St to Quentin Rd, and proceeding easterly along Quentin Rd to Hendrick-7 son St, and proceeding southerly along Hendrickson St to Avenue S, and 8 proceeding easterly along Avenue S to Flatbush Ave, and proceeding 9 southerly then southerly along Flatbush Ave to the Queens/Kings county 10 line, and proceeding westerly along the Queens/Kings county line to West 11 End Ave extended, and proceeding northerly along West End Ave extended 12 to West End Ave, and proceeding northerly along West End Ave to Emmons 13 Ave, and proceeding easterly along Emmons Ave to Nostrand Ave, and proceeding northerly along Nostrand Ave to Lincoln Ter, and proceeding 15 southerly along Lincoln Ter to Emmons Ave, and proceeding easterly along 16 Emmons Ave to Knapp St, and proceeding northerly along Knapp St to Shore 17 Pkwy westbound, and proceeding westerly along Shore Pkwy westbound to 18 Brigham St, and proceeding northerly along Brigham St to Voorhies Ave, 19 and proceeding westerly along Voorhies Ave to Brown St, and proceeding 20 southerly along Brown St to Shore Pkwy westbound, and proceeding wester-21 ly along Shore Pkwy westbound to Nostrand Ave, and proceeding northerly 22 along Nostrand Ave to Voorhies Ave, and proceeding westerly along 23 Voorhies Ave to E 22nd St, and proceeding southerly along E 22nd St to 24 Shore Pkwy westbound, and proceeding westerly along Shore Pkwy westbound 25 26 to E 21st St, and proceeding northerly along E 21st St to Jerome Ave, and proceeding westerly along Jerome Ave to Sheepshead Bay Rd, and 27 proceeding westerly along Sheepshead Bay Rd to E 14th St, and proceeding 28 northerly along E 14th St to Ave Z, and proceeding westerly along Ave Z 29 to Homecrest Ave, and proceeding southerly along Homecrest Ave to 30 31 Williams Ct, and proceeding westerly along Williams Ct to E 11th St, and proceeding northerly along E 11th St to Ave Z, and proceeding westerly 32 along Ave Z to E 7th St, and proceeding northerly along E 7th St to Ave 33 Y, and proceeding westerly along Ave Y to Ocean Pkwy, and proceeding 34 35 northerly along Ocean Pkwy to Ocean Ct, and proceeding westerly along Ocean Ct to E 3rd St, and proceeding northerly along E 3rd St to Ave X, 36 37 and proceeding easterly along Ave X to E 4th St, and proceeding northerly along E 4th St to Avenue W, and proceeding westerly along Avenue W to 38 W 1st St, and proceeding southerly along W 1st St to Ave X, and proceed-39 ing westerly along Ave X to W 3rd St, and proceeding southerly along W 40 41 3rd St to Bouck Ct, and proceeding westerly along Bouck Ct to Shell Rd, and proceeding northerly along Shell Rd to McDonald Ave, and proceeding 42 43 northerly along McDonald Ave to Avenue W, and proceeding westerly along 44 Avenue W to 86th St, and proceeding westerly along 86th St to W 7th St, and proceeding northerly along W 7th St to Ave V, and proceeding wester-45 ly along Ave V to Stillwell Ave, and proceeding southerly along Still-46 well Ave to Bay 49th St, and proceeding southerly along Bay 49th St to 47 48 Cropsey Ave, and proceeding northerly along Cropsey Ave to 26th Ave, and proceeding northerly along 26th Ave to Bath Ave, and proceeding westerly 49 50 along Bath Ave to Bay 32nd St, and proceeding northerly along Bay 32nd 51 St to Benson Ave, and proceeding easterly along Benson Ave to 24th Ave, 52 and proceeding northerly along 24th Ave to 82nd St, and proceeding east-53 erly along 82nd St to Stillwell Ave, and proceeding northerly along 54 Stillwell Ave to 24th Ave, and proceeding southerly along 24th Ave to 55 81st St, and proceeding westerly along 81st St to 21st Ave, and proceed-56 ing southerly along 21st Ave to 84th St, and proceeding westerly along



17

18

20

21

22

23

24

25

26

27

28

29

30

31

32

33

34

35

36

37

39

40

41

42

43

44

45

46

47

48

49

50

51

53

55

84th St to 20th Ave, and proceeding northerly along 20th Ave to 81st St, and proceeding westerly along 81st St to 19th Ave, and proceeding north-2 erly along 19th Ave to 79th St, and proceeding westerly along 79th St to 3 17th Ave, and proceeding southerly along 17th Ave to New Utrecht Ave, and proceeding southerly along New Utrecht Ave to Bay 16th St, and 5 proceeding southerly along Bay 16th St to 84th St, and proceeding east-6 erly along 84th St to 18th Ave, and proceeding southerly along 18th Ave 7 to 84th St, and proceeding easterly along 84th St to 19th Ave, and 8 proceeding southerly along 19th Ave to 86th St, and proceeding easterly 9 along 86th St to Bay 22nd St, and proceeding southerly along Bay 22nd St 10 to Benson Ave, and proceeding westerly along Benson Ave to 19th Ave, and 11 proceeding southerly along 19th Ave to Cropsey Ave, and proceeding 12 westerly along Cropsey Ave to Bay 20th St, and proceeding southerly 13 along Bay 20th St to Shore Pkwy N, and proceeding westerly along Shore 14 Pkwy N to Bay 19th St extended, and proceeding southerly along Bay 19th 15 St extended to the point of beginning. 16

23. Twenty-third district. In the county of Kings that portion bounded by a line described as follows: Beginning at the point of intersection of the Richmond/Kings county line and the Queens/Kings county line, and proceeding northerly along the Richmond/Kings county line to the Kings county line, and proceeding northerly along the Kings county line to 53rd St extended, and proceeding easterly along 53rd St extended to eastern shoreline of Upper Bay, and proceeding northeasterly along said shoreline to 39th St, and proceeding easterly along 39th St to 2nd Ave, and proceeding southerly along 2nd Ave to 40th St, and proceeding easterly along 40th St to 3rd Ave southbound, and proceeding southerly along 3rd Ave southbound to 41st St, and proceeding westerly along 41st St to 2nd Ave, and proceeding southerly along 2nd Ave to 62nd St, and proceeding easterly along 62nd St to 3rd Ave southbound, and proceeding northerly along 3rd Ave southbound to 61st St extended, and proceeding easterly along 61st St extended to 3rd Ave northbound, and proceeding southerly along 3rd Ave northbound to 63rd St, and proceeding easterly along 63rd St to 5th Ave, and proceeding northerly along 5th Ave to 62nd St, and proceeding easterly along 62nd St to 6th Ave, and proceeding southerly along 6th Ave to Long Island RR, and proceeding easterly along Long Island RR to 8th Ave, and proceeding southerly along 8th Ave to 65th St, and proceeding easterly along 65th St to Fort Hamilton Pkwy, and proceeding westerly along Fort Hamilton Pkwy to 68th St, and proceeding westerly along 68th St to 7th Ave northbound, and proceeding southerly along 7th Ave northbound to Ovington Ave, and proceeding westerly along Ovington Ave to 5th Ave, and proceeding northerly along 5th Ave to 69th St, and proceeding westerly along 69th St to 4th Ave, and proceeding northerly along 4th Ave to 67th St, and proceeding westerly along 67th St to 3rd Ave, and proceeding northerly along 3rd Ave to Wakeman Pl, and proceeding westerly along Wakeman Pl to Shore Rd, and proceeding westerly along Shore Rd to 69th St, and proceeding westerly along 69th St to Belt Pkwy, and proceeding southerly along Belt Pkwy to Bay 19 St extended, and proceeding northerly along Bay 19 St extended to Shore Pkwy N, and proceeding easterly along Shore Pkwy N to Bay 20th St, and proceeding northerly along Bay 20th St to Cropsey Ave, and proceeding easterly along Cropsey Ave to 19th Ave, and proceeding northerly along 19th Ave to Benson Ave, and proceeding easterly along Benson Ave to Bay 22nd St, and proceeding northerly along Bay 22nd St to 86th St, and proceeding westerly along 86th St to 19th Ave, and proceeding northerly along 19th Ave to 84th St, and proceeding westerly along 84th St to 18th Ave, and proceeding northerly along 18th Ave to 84th St,



and proceeding westerly along 84th St to Bay 16th St, and proceeding 1 northerly along Bay 16th St to New Utrecht Ave, and proceeding northerly 2 along New Utrecht Ave to 17th Ave, and proceeding northerly along 17th Ave to 79th St, and proceeding easterly along 79th St to 19th Ave, and proceeding southerly along 19th Ave to 81st St, and proceeding easterly 5 along 81st St to 20th Ave, and proceeding southerly along 20th Ave to 6 84th St, and proceeding easterly along 84th St to 21st Ave, and proceed-7 ing northerly along 21st Ave to 81st St, and proceeding easterly along 8 81st St to 24th Ave, and proceeding northerly along 24th Ave to Still-9 well Ave, and proceeding southerly along Stillwell Ave to 82nd St, and 10 proceeding westerly along 82nd St to 24th Ave, and proceeding southerly 11 along 24th Ave to Benson Ave, and proceeding westerly along Benson Ave 12 to Bay 32nd St, and proceeding southerly along Bay 32nd St to Bath Ave, 13 and proceeding easterly along Bath Ave to 26th Ave, and proceeding 14 southerly along 26th Ave to Cropsey Ave, and proceeding southerly along 15 Cropsey Ave to Bay 49th St, and proceeding northerly along Bay 49th St 16 to Stillwell Ave, and proceeding northerly along Stillwell Ave to Ave V, 17 and proceeding easterly along Ave V to W 7th St, and proceeding souther-18 ly along W 7th St to 86th St, and proceeding easterly along 86th St to 19 Avenue W, and proceeding easterly along Avenue W to McDonald Ave, and 20 proceeding southerly along McDonald Ave to Shell Rd, and proceeding 21 southerly along Shell Rd to Bouck Ct, and proceeding easterly along 22 Bouck Ct to W 3rd St, and proceeding northerly along W 3rd St to Ave X, 23 and proceeding easterly along Ave X to W 1st St, and proceeding norther-24 ly along W 1st St to Avenue W, and proceeding easterly along Avenue W to 25 E 4th St, and proceeding southerly along E 4th St to Ave X, and proceed-26 ing westerly along Ave X to E 3rd St, and proceeding southerly along E 27 3rd St to Ocean Ct, and proceeding easterly along Ocean Ct to Ocean 28 Pkwy, and proceeding southerly along Ocean Pkwy to Ave Y, and proceeding 29 easterly along Ave Y to E 7th St, and proceeding southerly along E 7th 30 St to Ave Z, and proceeding easterly along Ave Z to E llth St, and 31 proceeding southerly along E 11th St to Williams Ct, and proceeding 32 easterly along Williams Ct to Homecrest Ave, and proceeding northerly 33 along Homecrest Ave to Ave Z, and proceeding easterly along Ave Z to E 34 14th St, and proceeding southerly along E 14th St to Sheepshead Bay Rd, 35 and proceeding easterly along Sheepshead Bay Rd to Jerome Ave, and 36 proceeding northerly along Jerome Ave to E 21st St, and proceeding 37 southerly along E 21st St to Shore Pkwy westbound, and proceeding east-38 erly along Shore Pkwy westbound to E 22nd St, and proceeding northerly 39 along E 22nd St to Voorhies Ave, and proceeding easterly along Voorhies 40 Ave to Nostrand Ave, and proceeding southerly along Nostrand Ave to 41 Shore Pkwy westbound, and proceeding easterly along Shore Pkwy westbound 42 to Brown St, and proceeding northerly along Brown St to Voorhies Ave, 43 and proceeding easterly along Voorhies Ave to Brigham St and proceeding 44 southerly along Brigham St to Shore Pkwy westbound, and proceeding east-45 erly along Shore Pkwy westbound to Knapp St, and proceeding southerly 46 along Knapp St to Emmons Ave, and proceeding westerly along Emmons Ave 47 to Lincoln Ter, and proceeding northerly along Lincoln Ter to Nostrand 48 Ave, and proceeding southerly along Nostrand Ave to Emmons Ave, and 49 proceeding westerly along Emmons Ave to W End Ave, and proceeding south-50 erly along W End Ave to W End Ave extended, and proceeding southerly 51 along W End Ave extended to the Queens/Kings county line, and proceeding 52 westerly along the Queens/Kings county line to the point of beginning 53 and in the county of Richmond that portion bounded and described as 54 follows: Beginning at the point of intersection of I-278 and the New 55 York state line and proceeding northerly thence easterly along the New



York state line to the Kings/Richmond county line, and proceeding south-1 erly along the Kings/Richmond county line to Lily Pond Ave extended, and proceeding northerly along Lily Pond Ave extended to shoreline, and 3 proceeding westerly along shoreline to Quintard St extended, and 4 proceeding northerly along Quintard St extended to Quintard St, and proceeding westerly along Quintard St to Hurlbert St, and proceeding southerly along Hurlbert St to Reid Ave, and proceeding westerly along 7 Reid Ave to Jerome Rd, and proceeding northerly along Jerome Rd to Quin-8 tard St, and proceeding westerly along Quintard St to Hylan Blvd, and 9 proceeding northerly along Hylan Blvd to Fingerboard Rd, and proceeding 10 northerly along Fingerboard Rd to Narrows Rd S, and proceeding westerly 11 along Narrows Rd S to Felt Ave, and proceeding westerly along Felt Ave 12 to Britton Ave, and proceeding southerly along Britton Ave to Clove Rd, 13 and proceeding westerly along Clove Rd to Narrows Rd N, and proceeding 14 westerly along Narrows Rd N to Little Clove Rd, and proceeding easterly 15 along Little Clove Rd to Oneida Ave, and proceeding northerly along 16 Oneida Ave to Tioga St, and proceeding easterly along Tioga St to Howard 17 Ave, and proceeding northerly along Howard Ave to Highland Ave, and 18 proceeding westerly along Highland Ave to Victory Blvd, and proceeding 19 northerly along Victory Blvd to Forest Ave, and proceeding westerly 20 along Forest Ave to Duer Ln, and proceeding northerly along Duer Ln to 21 Silver Lake Rd, and proceeding westerly along Silver Lake Rd to Haven 22 Esplanade, and proceeding northerly along Haven Esplanade to Harbor View 23 Ct, and proceeding northerly along Harbor View Ct to Harbor View Ct 24 extended, and proceeding northerly along Harbor View Ct extended to 25 Stanley Ave, and proceeding easterly along Stanley Ave to Glen Ave, and 26 proceeding northerly along Glen Ave to Brighton Ave, and proceeding 27 westerly along Brighton Ave to Lafayette Ave, and proceeding northerly 28 along Lafayette Ave to Prospect Ave, and proceeding westerly along Pros-29 pect Ave to Clinton Ave, and proceeding northerly along Clinton Ave to 30 Henderson Ave, and proceeding westerly along Henderson Ave to Davis Ave, 31 and proceeding southerly along Davis Ave to Forest Ave, and proceeding 32 westerly along Forest Ave to Willowbrook Pkwy, and proceeding southerly 33 along Willowbrook Pkwy to I-278, and proceeding westerly along I-278 to 34 South Ave, and proceeding northerly along South Ave to Goethals Rd N, 35 and proceeding westerly along Goethals Rd N to Western Ave, and proceed-36 ing southerly along Western Ave to I-278, and proceeding westerly along 37 I-278 to the New York state line the point of beginning. 38 24. Twenty-fourth district. In the county of Richmond that portion 39 bounded by a line described as follows: Beginning at the point of inter-40 section of the Richmond county line and the state line, and proceeding 41 northerly along the Richmond county line to I-278, and proceeding east-42 erly along I-278 to Western Ave, and proceeding northerly along Western 43 Ave to Goethals Rd N, and proceeding easterly along Goethals Rd N to 44 South Ave, and proceeding southerly along South Ave to I-278, and 45 proceeding easterly along I-278 to Willowbrook Pkwy, and proceeding 46 northerly along Willowbrook Pkwy to Forest Ave, and proceeding easterly 47 along Forest Ave to Davis Ave, and proceeding northerly along Davis Ave 48 to Henderson Ave, and proceeding easterly along Henderson Ave to Clinton 49 Ave, and proceeding southerly along Clinton Ave to Prospect Ave, and 50 proceeding easterly along Prospect Ave to Lafayette Ave, and proceeding 51 southerly along Lafayette Ave to Brighton Ave, and proceeding easterly 52 along Brighton Ave to Glen Ave, and proceeding southerly along Glen Ave 53 to Stanley Ave, and proceeding westerly along Stanley Ave to Harbor View 54 Ct extended, and proceeding southerly along Harbor View Ct extended to Harbor View Ct, and proceeding southerly along Harbor View Ct to Haven



Esplanade, and proceeding southerly along Haven Esplanade to Silver Lake 1 Rd, and proceeding easterly along Silver Lake Rd to Duer Ln, and proceeding southerly along Duer Ln to Forest Ave, and proceeding easter-3 ly along Forest Ave to Victory Blvd, and proceeding southerly along Victory Blvd to Highland Ave, and proceeding easterly along Highland Ave 5 to Howard Ave, and proceeding southerly along Howard Ave to Tioga St, and proceeding westerly along Tioga St to Oneida Ave, and proceeding 7 southerly along Oneida Ave to Little Clove Rd, and proceeding westerly 8 along Little Clove Rd to Narrows Rd N, and proceeding easterly along 9 Narrows Rd N to Clove Rd, and proceeding easterly along Clove Rd to 10 Britton Ave, and proceeding northerly along Britton Ave to Felt Ave, and 11 proceeding easterly along Felt Ave to Narrows Rd S, and proceeding east-12 erly along Narrows Rd S to Fingerboard Rd, and proceeding southerly 13 along Fingerboard Rd to Hylan Blvd, and proceeding southerly along Hylan 14 Blvd to Quintard St, and proceeding easterly along Quintard St to Jerome 15 Rd, and proceeding southerly along Jerome Rd to Reid Ave, and proceeding 16 easterly along Reid Ave to Hurlbert St, and proceeding northerly along 17 Hurlbert St to Quintard St, and proceeding easterly along Quintard St to 18 Quintard St extended to shoreline, and proceeding northerly along shore-19 line to shoreline, and proceeding easterly along shoreline to Lily Pond 20 Ave extended, and proceeding southerly along Lily Pond Ave extended to 21 the Kings/Richmond county line, and proceeding southerly along the 22 Kings/Richmond county line to the Queens/Richmond county line, and 23 proceeding southerly along the Queens/Richmond county line to the New 24 York state line, and proceeding southerly thence northerly along the New 25 York state line to the point of beginning. 26 27

S. 6696

28

29

30

31

32

33

34

35

36

37

38

39

40

41

42

43

44

45

46

47

48

49

50

51

52

54

55

25. Twenty-fifth district. In the county of Kings that portion bounded by a line described as follows: Beginning at the point of intersection of the Kings county line and 53rd St extended and proceeding northerly along the Kings county line to the New York/Kings county line, and proceeding easterly along the New York/Kings county line to Brooklyn Battery Tunl, and proceeding southerly along Brooklyn Battery Tunl to Imlay St, and proceeding westerly along Imlay St to Summit St, and proceeding easterly along Summit St to Hamilton Ave, and proceeding southerly along Hamilton Ave to Coles St, and proceeding easterly along Coles St to 4th Pl, and proceeding easterly along 4th Pl to Smith St, and proceeding northerly along Smith St to Warren St, and proceeding westerly along Warren St to Court St, and proceeding northerly along Court St to Wyckoff St, and proceeding easterly along Wyckoff St to Smith St, and proceeding northerly along Smith St to Dean St, and proceeding westerly along Dean St to Boerum Pl, and proceeding northerly along Boerum Pl to Atlantic Ave, and proceeding westerly along Atlantic Ave to Court St, and proceeding northerly along Court St to State St, and proceeding easterly along State St to Boerum Pl, and proceeding northerly along Boerum Pl to Fulton St, and proceeding westerly along Fulton St to Joralemon St, and proceeding westerly along Joralemon St to Court St, and proceeding northerly along Court St to Montague St, and proceeding westerly along Montague St to Clinton St, and proceeding northerly along Clinton St to Cadman Plz W, and proceeding northerly along Cadman Plz W to Clark St, and proceeding westerly along Clark St to Henry St, and proceeding northerly along Henry St to Pineapple St, and proceeding easterly along Pineapple St to Cadman Plz W, and proceeding northerly along Cadman Plz W to Middagh St, and proceeding westerly along Middagh St to Henry St, and proceeding northerly along Henry St to Cadman Plz W, and proceeding southerly along Cadman Plz W to Prospect St, and proceeding easterly along Prospect St to Bridge St, and proceed-



ing northerly along Bridge St to York St, and proceeding easterly along York St to Navy St, and proceeding southerly along Navy St to Park Ave 2 eastbound, and proceeding easterly along Park Ave eastbound to Saint Edwards St extended, and proceeding northerly along Saint Edwards St extended to Park Ave westbound, and proceeding easterly along Park Ave 5 westbound to N Elliott Pl, and proceeding northerly along N Elliott Pl to Flushing Ave, and proceeding easterly along Flushing Ave to Carlton 7 Ave, and proceeding southerly along Carlton Ave to I-278, and proceeding 8 easterly along I-278 to Clermont Ave, and proceeding northerly along 9 Clermont Ave to Flushing Ave, and proceeding easterly along Flushing Ave 10 to Waverly Ave, and proceeding southerly along Waverly Ave to I-278, and 11 proceeding easterly along I-278 to Washington Ave, and proceeding north-12 erly along Washington Ave to Flushing Ave, and proceeding easterly along 13 Flushing Ave to Steuben St, and proceeding southerly along Steuben St to 14 I-278, and proceeding northerly along I-278 to intersection with Classon 15 Ave ramp, and proceeding southeasterly to intersection with Emerson Pl, 16 and proceeding easterly along Emerson Pl to Classon Ave, and proceeding 17 southerly along Classon Ave to Park Ave, and proceeding easterly along 18 Park Ave to Spencer St, and proceeding southerly along Spencer St to 19 Myrtle Ave, and proceeding easterly along Myrtle Ave to Marcy Ave, and 20 proceeding southerly along Marcy Ave to Vernon Ave, and proceeding east-21 erly along Vernon Ave to Tompkins Ave, and proceeding southerly along 22 Tompkins Ave to Willoughby Ave, and proceeding easterly along Willoughby 23 Ave to Throop Ave, and proceeding southerly along Throop Ave to Koscius-24 ko St, and proceeding easterly along Rosciusko St to Lewis Ave, and 25 proceeding northerly along Lewis Ave to Dekalb Ave, and proceeding east-26 erly along Dekalb Ave to Reid Ave, and proceeding southerly along Reid 27 Ave to Van Buren St, and proceeding easterly along Van Buren St to 28 Broadway, and proceeding easterly along Broadway to Ralph Ave, and 29 proceeding southerly along Ralph Ave to Gates Ave, and proceeding east-30 erly along Gates Ave to Broadway, and proceeding easterly along Broadway 31 to Howard Ave, and proceeding southerly along Howard Ave to Putnam Ave, 32 and proceeding easterly along Putnam Ave to Broadway, and proceeding 33 easterly -along Broadway to Saratoga Ave, and proceeding southerly along 34 Saratoga Ave to Macon St, and proceeding easterly along Macon St to 35 Thomas S Boland St (Hopkinson Ave), and proceeding northerly along Thomas S Boland St (Hopkinson Ave) to Broadway, and proceeding easterly 37 along Broadway to Stone Ave, and proceeding southerly along Stone Ave to 38 Sumpter St, and proceeding westerly along Sumpter St to Rockaway Ave, 39 and proceeding southerly along Rockaway Ave to Macdougal St, and 40 proceeding easterly along Macdougal St to Stone Ave, and proceeding 41 southerly along Stone Ave to Eastern Pkwy, and proceeding southerly 42 along Eastern Pkwy to Dean St, and proceeding westerly along Dean St to 43 Thomas S Boland St (Hopkinson Ave), and proceeding southerly along 44 Thomas S Boland St (Hopkinson Ave) to Eastern Pkwy, and proceeding 45 westerly along Eastern Pkwy to Sterling Pl, and proceeding westerly 46 along Sterling Pl to Troy Ave, and proceeding southerly along Troy Ave 47 to St Johns Pl, and proceeding westerly along St Johns Pl to Brooklyn 48 Ave, and proceeding northerly along Brooklyn Ave to Sterling Pl, and 49 proceeding westerly along Sterling Pl to Bedford Ave, and proceeding 50 northerly along Bedford Ave to Prospect Pl, and proceeding westerly 51 along Prospect Pl to Franklin Ave, and proceeding northerly along Frank-52 lin Ave to Bergen St, and proceeding westerly along Bergen St to New 53 York, City Transit Authority RR, and proceeding southerly along New York 54 City Transit Authority RR to Prospect Pl, and proceeding westerly along 55 Prospect Pl to Classon Ave, and proceeding northerly along Classon Ave 56

208



to Bergen St, and proceeding westerly along Bergen St to Grand Ave, and proceeding southerly along Grand Ave to St Marks Ave, and proceeding westerly along St Marks Ave to 6th Ave, and proceeding southerly along 3 6th Ave to Garfield Pl, and proceeding westerly along Garfield Pl to 4th Ave, and proceeding northerly along 4th Ave to Carroll St, and proceed-5 ing westerly along Carroll St to Whitwell Pl, and proceeding southerly 6 along Whitwell Pl to 1st St, and proceeding westerly along 1st St to 7 eastern shoreline of Gowanus Canal, and proceeding southerly along said shoreline to 2nd Ave extended, and proceeding westerly along 2nd Ave 9 extended to 2nd Ave, and proceeding southerly along 2nd Ave to 8th St, 10 and proceeding easterly along 8th St to 3rd Ave, and proceeding souther-11 ly along 3rd Ave to 3rd Ave northbound, and proceeding southerly along 12 3rd Ave northbound to 18th St, and proceeding easterly along 18th St to 13 4th Ave, and proceeding southerly along 4th Ave to 49th St, and proceed-14 ing westerly along 49th St to 3rd Ave northbound, and proceeding south-15 erly along 3rd Ave northbound to 50th St, and proceeding westerly along 16 50th St to 3rd Ave southbound, and proceeding northerly along 3rd Ave 17 southbound to 49th St, and proceeding westerly along 49th St to 2nd Ave, 18 and proceeding northerly along 2nd Ave to 41st St, and proceeding east-19 erly along 41st St to 3rd Ave southbound, and proceeding northerly along 20 3rd Ave southbound to 40th St, and proceeding westerly along 40th St to 21 2nd Ave, and proceeding northerly along 2nd Ave to 39th St, and proceed-22 ing westerly along 39th St to eastern shoreline of Upper Bay, and 23 proceeding southwesterly along said shoreline to 53rd St extended, and 24 proceeding westerly along 53rd St extended to the point of beginning. 25 26. Twenty-sixth district. In the county of Kings that portion bounded 26

27 28

29

30

31

32

33

34

35

36

37

38 39

40

41

42

43

44

45

46

47 48

49

50

51

52 53

54

55

by a line described as follows: Beginning at the point of intersection of the New York/Kings county line and Brooklyn Battery Tunl, and proceeding northerly along the New York/Kings county line to Huron St, and proceeding easterly along Huron St to Franklin St, and proceeding southerly along Franklin St to Java St, and proceeding easterly along Java St to Manhattan Ave, and proceeding southerly along Manhattan Ave to Kent St, and proceeding westerly along Kent St to Franklin St, and proceeding southerly along Franklin St to Greenpoint Ave, and proceeding easterly along Greenpoint Ave to Mc Guinness Blvd, and proceeding southerly along Mc Guinness Blvd to Meserole Ave, and proceeding easterly along Meserole Ave to Moultrie St, and proceeding southerly along Moultrie St to Norman Ave, and proceeding easterly along Norman Ave to Sutton St, and proceeding southerly along Sutton St to Meeker Ave westbound, and proceeding westerly along Meeker Ave westbound to Leonard St, and proceeding northerly along Leonard St to Richardson St, and proceeding westerly along Richardson St to Union Ave, and proceeding northerly along Union Ave to N 11th St, and proceeding westerly along N 11th St to Roebling St, and proceeding southerly along Roebling St to N 9th St, and proceeding westerly along N 9th St to Driggs Ave, and proceeding southerly along Driggs Ave to N 7th St, and proceeding westerly along N 7th St to Bedford Ave, and proceeding southerly along Bedford Ave to N 5th St, and proceeding westerly along N 5th St to Wythe Ave, and proceeding southerly along Wythe Ave to Ross St, and proceeding easterly along Ross St to Bedford Ave, and proceeding northerly along Bedford Ave to Clymer St, and proceeding westerly along Clymer St to Juliana Pl, and proceeding northerly along Juliana Pl to Morton St, and proceeding easterly along Morton St to Bedford Ave, and proceeding northerly along Bedford Ave to Division Ave, and proceeding easterly along Division Ave to Bedford Ave, and proceeding northerly along Bedford Ave to Broadway, and proceeding easterly along Broadway to Roebling St, and proceeding south-



erly along Roebling St to S 8th St, and proceeding westerly along S 8th St to Driggs Ave, and proceeding southerly along Driggs Ave to Division Ave, and proceeding easterly along Division Ave to Marcy Ave, and proceeding northerly along Marcy Ave to S 9th St, and proceeding easter-4 ly along S 9th St to Broadway, and proceeding easterly along Broadway to 5 Boerum St, and proceeding easterly along Boerum St to Lorimer St, and proceeding southerly along Lorimer St to Broadway, and proceeding east-7 erly along Broadway to Gerry St, and proceeding westerly along Gerry St 8 to Throop Ave, and proceeding northerly along Throop Ave to Wallabout 9 St, and proceeding westerly along Wallabout St to Harrison Ave, and 10 proceeding southerly along Harrison Ave to Flushing Ave, and proceeding 11 westerly along Flushing Ave to Spencer St, and proceeding southerly 12 along Spencer St to Park Ave, and proceeding westerly along Park Ave to 13 Classon Ave, and proceeding northerly along Classon Ave to Emerson Pl, 14 and proceeding westerly along Emerson Pl to intersection with Classon 15 Ave ramp, and proceeding northwesterly to intersection with I-278, and 16 proceeding southerly along I-278 to Steuben St, and proceeding northerly 17 along Steuben St to Flushing Ave, and proceeding westerly along Flushing 18 Ave to Washington Ave, and proceeding southerly along Washington Ave to 19 I-278, and proceeding westerly along I-278 to Waverly Ave, and proceed-20 ing northerly along Waverly Ave to Flushing Ave, and proceeding westerly 21 along Flushing Ave to Clermont Ave, and proceeding southerly along Cler-22 mont Ave to I-278, and proceeding westerly along I-278 to Carlton Ave, 23 and proceeding northerly along Carlton Ave to Flushing Ave, and proceed-24 ing westerly along Flushing Ave to N Elliott Pl, and proceeding souther-25 ly along N Elliott Pl to Park Ave westbound, and proceeding westerly 26 along Park Ave westbound to Saint Edwards St extended, and proceeding 27 southerly along Saint Edwards St extended to Park Ave eastbound, and 28 proceeding westerly along Park Ave eastbound to Navy St, and proceeding 29 northerly along Navy St to York St, and proceeding westerly along York 30 St to Bridge St, and proceeding southerly along Bridge St to Prospect 31 St, and proceeding westerly along Prospect St to Cadman Plz W, and 32 proceeding northerly along Cadman Plz W to Henry St, and proceeding 33 southerly. along Henry St to Middagh St, and proceeding easterly along 34 Middagh St to Cadman Plz W, and proceeding southerly along Cadman Plz W 35 to Pineapple St, and proceeding westerly along Pineapple St to Henry St, 36 and proceeding southerTy along Henry St to Clark St, and proceeding 37 easterly along Clark St to Cadman Plz W, and proceeding southerly along 38 Cadman Plz W to Clinton St, and proceeding southerly along Clinton St to 39 Montague St, and proceeding easterly along Montague St to Court St, and 40 proceeding southerly along Court St to Joralemon St, and proceeding 41 easterly along Joralemon St to Fulton St, and proceeding easterly along 42 Fulton St to Boerum Pl, and proceeding southerly along Boerum Pl to 43 State St, and proceeding westerly along State St to Court St, and 44 proceeding southerly along Court St to Atlantic Ave, and proceeding 45 easterly along Atlantic Ave to Boerum Pl, and proceeding southerly along 46 Boerum Pl to Dean St, and proceeding easterly along Dean St to Smith St, 47 and proceeding southerly along Smith St to Wyckoff St, and proceeding 48 westerly along Wyckoff St to Court St, and proceeding southerly along 49 Court St to Warren St, and proceeding easterly along Warren St to Smith 50 St, and proceeding southerly along Smith St to 4th Pl, and proceeding 51 westerly along 4th Pl to Coles St, and proceeding westerly along Coles 52 St to Hamilton Ave, and proceeding northerly along Hamilton Ave to 53 Summit St, and proceeding westerly along Summit St to Imlay St, and 54 proceeding easterly along Imlay St to Brooklyn Battery Tunl, and 55 proceeding northerly along Brooklyn Battery Tunl to the point of begin-56



55

ning and in the county of New York all that portion bounded and 1 described as follows: Beginning at the point of intersection of the New York county line and the Kings/New York county line, and proceeding 3 northerly along the New York county line to Christopher St extended, and proceeding easterly along Christopher St extended to West St, and 5 proceeding southerly along West St to Morton St, and proceeding easterly 6 along Morton St to Washington St, and proceeding southerly along Wash-7 ington St to Leroy St, and proceeding westerly along Leroy St to West 8 St, and proceeding southerly along West St to W Houston St, and proceed-9 ing easterly along W Houston St to Washington St, and proceeding south-10 erly along Washington St to Spring St, and proceeding easterly along 11 Spring St to Greenwich St, and proceeding southerly along Greenwich St 12 to I-78, and proceeding westerly along I-78 to Washington St, and 13 proceeding southerly along Washington St to Canal St, and proceeding 14 easterly along Canal St to Hudson St, and proceeding northerly along 15 Hudson St to Broome St, and proceeding easterly along Broome St to 16 Varick St, and proceeding northerly along Varick St to Dominick St, and 17 proceeding easterly along Dominick St to 6th Ave, and proceeding north-18 erly along 6th Ave to Bleecker St, and proceeding easterly along Bleeck-19 er St to Greene St, and proceeding northerly along Greene St to W 3rd 20 St, and proceeding easterly along W 3rd St to Broadway, and proceeding 21 northerly along Broadway to E 4th St, and proceeding easterly along E 22 4th St to Bowery, and proceeding southerly along Bowery to E 3rd St, and 23 proceeding easterly along E 3rd St to Ave B, and proceeding northerly 24 along Ave B to E 6th St, and proceeding easterly along E 6th St to E 6th 25 St extended, and proceeding easterly along E 6th St extended to the 26 Kings/New York county line, and proceeding southerly along the Kings/New 27 York county line to the point of beginning, as well as all of Liberty 28 Island and Ellis Island. 29 27. Twenty-seventh district. In the county of New York that portion 30 bounded by a line described as follows: Beginning at the point of inter-31 section of the New York county line and Christopher St extended, and 32 proceeding northerly along the New York county line to I-495 eastbound, 33 and proceeding easterly along I-495 eastbound to 10th Ave, and proceed-34 ing southerly along 10th Ave to W 38th St, and proceeding easterly along 35 W 38th St to 8th Ave, and proceeding southerly along 8th Ave to W 33rd 36 St, and proceeding westerly along W 33rd St to 10th Ave, and proceeding 37 southerly along 10th Ave to W 26th St, and proceeding easterly along W 38 26th St to 9th Ave, and proceeding northerly along 9th Ave to W 30th St, 39 and proceeding westerly along W 30th St to Dyer Ave, and proceeding 40 northerly along Dyer Ave to W 31st St, and proceeding easterly along W 41 31st St to 7th Ave, and proceeding northerly along 7th Ave to W 39th St, 42 and proceeding westerly along W 39th St to 8th Ave, and proceeding 43 northerly along 8th Ave to W 40th St, and proceeding westerly along W 44 40th St to 11th Ave, and proceeding northerly along 11th Ave to W 42nd 45 St, and proceeding easterly along W 42nd St to Amtrak RR, and proceeding 46 northerly along Amtrak RR to W 43rd St, and proceeding westerly along W 47 43rd St to 11th Ave, and proceeding northerly along 11th Ave to W 47th 48 St, and proceeding easterly along W 47th St to Amtrak RR, and proceeding 49 northerly along Amtrak RR to W 48th St, and proceeding westerly along W 50 48th St to 11th Ave, and proceeding northerly along 11th Ave to W 51st 51 St, and proceeding easterly along W 51st St to 10th Ave, and proceeding 52 northerly along 10th Ave to W 52nd St, and proceeding westerly along W 53 52nd &t to llth Ave, and proceeding northerly along 11th Ave to W 54th 54

St, and proceeding easterly along W 54th St to Amtrak RR, and proceeding

northerly along Amtrak RR to W 55th St, and proceeding westerly along W

55th St to 12th Ave, and proceeding northerly along 12th Ave to W 59th 1 St, and proceeding easterly along W 59th St to W End Ave, and proceeding 2 northerly along W End Ave to W 61st St, and proceeding easterly along W 3 61st St to Amsterdam Ave, and proceeding northerly along Amsterdam Ave 4 to W 65th St, and proceeding westerly along W 65th St to W End Ave, and 5 proceeding northerly along W End Ave to W 66th St, and proceeding 6 westerly along W 66th St to W 66th St extended, and proceeding westerly 7 along W 66th St extended to Henry Hudson Pkwy, and proceeding northerly 8 along Henry Hudson Pkwy to W 71st St extended, and proceeding easterly 9 along W 71st St extended to W 71st St, and proceeding easterly along W 10 71st St to Amsterdam Ave, and proceeding northerly along Amsterdam Ave 11 to Broadway, and proceeding northerly along Broadway to W 72nd St, and 12 proceeding easterly along W 72nd St to Central Park W, and proceeding 13 southerly along Central Park W to Columbus Cir, and proceeding easterly 14 along Columbus Cir to Broadway, and proceeding southerly along Broadway 15 to W 57th St, and proceeding easterly along W 57th St to 6th Ave, and 16 proceeding southerly along 6th Ave to W 56th St, and proceeding westerly 17 along W 56th St to 7th Ave, and proceeding southerly along 7th Ave to W 18 53rd St, and proceeding easterly along W 53rd St to 5th Ave, and 19 proceeding northerly along 5th Ave to E 55th St, and proceeding easterly 20 along E 55th St to Madison Ave, and proceeding northerly along Madison 21 Ave to E 56th St, and proceeding easterly along E 56th St to Park Ave, 22 and proceeding southerly along Park Ave to E 54th St, and proceeding 23 easterly along E 54th St to Lexington Ave, and proceeding southerly 24 along Lexington Ave to E 51st St, and proceeding easterly along E 51st 25 St to 3rd Ave, and proceeding southerly along 3rd Ave to E 50th St, and 26 proceeding westerly along E 50th St to Lexington Ave, and proceeding 27 southerly along Lexington Ave to E 47th St, and proceeding easterly 28 along E 47th St to 3rd Ave, and proceeding southerly along 3rd Ave to E 29 46th St, and proceeding easterly along E 46th St to 2nd Ave, and 30 proceeding southerly along 2nd Ave to E 45th St, and proceeding westerly 31 along E 45th St to Lexington Ave, and proceeding southerly along Lexing-32 ton Ave to E 44th St, and proceeding easterly along E 44th St to 3rd 33 Ave, and proceeding southerly along 3rd Ave to E 43rd St, and proceeding 34 easterly along E 43rd St to 2nd Ave, and proceeding southerly along 2nd 35 Ave to E 38th St, and proceeding westerly along E 38th St to Tunnel Exit 36 St, and proceeding northerly along Tunnel Exit St to E 39th St, and 37 proceeding westerly along E 39th St to Lexington Ave, and proceeding 38 northerly along Lexington Ave to E 40th St, and proceeding westerly 39 along E 40th St to Park Ave, and proceeding northerly along Park Ave to 40 E 42nd St, and proceeding westerly along E 42nd St to Vanderbilt Ave, 41 and proceeding northerly along Vanderbilt Ave to E 43rd St, and proceed-42 ing westerly along E 43rd St to Madison Ave, and proceeding southerly 43 along Madison Ave to E 32nd St, and proceeding westerly along E 32nd St 44 to '5th Ave, and proceeding southerly along 5th Ave to W 30th St, and 45 proceeding westerly along W 30th St to 6th Ave, and proceeding southerly 46 along 6th Ave to W 17th St, and proceeding easterly along W 17th St to 47 5th Ave, and proceeding southerly along 5th Ave to E 16th St, and 48 proceeding easterly along E 16th St to Union Sq W, and proceeding south-49 erly along Union Sq W to E 14th St, and proceeding westerly along E 14th 50 St to 5th Ave, and proceeding southerly along 5th Ave to E 13th St, and 51 proceeding easterly along E 13th St to University Pl, and proceeding 52 southerly along University Pl to E 11th St, and proceeding easterly 53 along E 11th St to Broadway, and proceeding southerly along Broadway to 54 E 10th St, and proceeding easterly along E 10th St to 4th Ave, and 55 proceeding northerly along 4th Ave to Union Sq E, and proceeding north-



erly along Union Sq E to E 15th St, and proceeding easterly along E 15th St to Rutherford Pl, and proceeding northerly along Rutherford Pl to E 2 17th St, and proceeding easterly along E 17th St to 2nd Ave, and 3 proceeding northerly along 2nd Ave to E 30th St, and proceeding easterly 4 along E 30th St to 1st Ave, and proceeding northerly along 1st Ave to E 5 37th St, and proceeding easterly along E 37th St to E 37th St extended, 6 and proceeding easterly along E 37th St extended to F D R Dr, and 7 proceeding northerly along F D R Dr to E 42nd St extended and proceeding 8 easterly along E 42nd St extended to the Queens/New York county line, 9 and proceeding southerly along the Queens/New York county line to the 10 Kings/New York county line, and proceeding southerly along the Kings/New 11 York county line to E 6th St extended, and proceeding westerly along E 12 6th St extended to E 6th St, and proceeding westerly along E 6th St to 13 Ave B, and proceeding southerly along Ave B to E 3rd St, and proceeding 14 westerly along E 3rd St to Bowery, and proceeding northerly along Bowery 15 to E 4th St, and proceeding westerly along E 4th St to Broadway, and 16 proceeding southerly along Broadway to W 3rd St, and proceeding westerly 17 along W 3rd St to Greene St, and proceeding southerly along Greene St to 18 Bleecker St, and proceeding westerly along Bleecker St to 6th Ave, and 19 proceeding southerly along 6th Ave to Dominick St, and proceeding 20 westerly along Dominick St to Varick St, and proceeding southerly along 21 Varick St to Broome St, and proceeding westerly along Broome St to 22 Hudson St, and proceeding southerly along Hudson St to Canal St, and 23 proceeding westerly along Canal St to Washington St, and proceeding 24 northerly along Washington St to I-78, and proceeding easterly along 25 I-78 to Greenwich St, and proceeding northerly along Greenwich St to 26 Spring St, and proceeding westerly along Spring St to Washington St, and 27 proceeding northerly along Washington St to W Houston St, and proceeding 28 westerly along W Houston St to West St, and proceeding northerly along 29 West St to Leroy St, and proceeding easterly along Leroy St to Washing-30 ton St, and proceeding northerly along Washington St to Morton St, and 31 proceeding westerly along Morton St to West St, and proceeding northerly 32 along West St to Christopher St extended, and proceeding westerly along 33 Christopher St extended to the point of beginning. 34 35

28. Twenty-eighth district. In the county of New York that portion bounded by a line described as follows: Beginning at the point of intersection of 6th Ave and W 17th St, and proceeding northerly along 6th Ave to W 30th St, and proceeding easterly along W 30th St to 5th Ave, and proceeding northerly along 5th Ave to E 32nd St, and proceeding easterly along E 32nd St to Madison Ave, and proceeding northerly along Madison Ave to E 43rd St, and proceeding easterly along E 43rd St to Vanderbilt Ave, and proceeding southerly along Vanderbilt Ave to E 42nd St, and proceeding easterly along E 42nd St to Park Ave, and proceeding southerly along Park Ave to E 40th St, and proceeding easterly along E 40th St to Lexington Ave, and proceeding southerly along Lexington Ave to E 39th St, and proceeding easterly along E 39th St to Tunnel Exit St, and proceeding southerly along Tunnel Exit St to E 38th St, and proceeding easterly along E 38th St to 2nd Ave, and proceeding northerly along 2nd Ave to E 43rd St, and proceeding westerly along E 43rd St to 3rd Ave, and proceeding northerly along 3rd Ave to E 44th St, and proceeding westerly along E 44th St to Lexington Ave, and proceeding northerly along Lexington Ave to E 45th St, and proceeding easterly along E 45th St to 2nd Ave, and proceeding northerly along 2nd Ave to E 46th St, and proceeding westerly along E 46th St to 3rd Ave, and proceeding northerly along 3rd Ave to E 47th St, and proceeding westerly along E 47th St to Lexington Ave, and proceeding northerly along Lexington Ave to E 50th

36

37

38

39

40

41

42

43

44

45

46

47

48

49

50

51

52

53

54

55

56



55

St, and proceeding easterly along E 50th St to 3rd Ave, and proceeding 1 northerly along 3rd Ave to E 51st St, and proceeding westerly along E 51st St to Lexington Ave, and proceeding northerly along Lexington Ave to E 54th St, and proceeding westerly along E 54th St to Park Ave, and proceeding northerly along Park Ave to E 56th St, and proceeding wester-5 ly along E 56th St to Madison Ave, and proceeding southerly along Madi-6 son Ave to E 55th St, and proceeding westerly along E 55th St to 5th 7 Ave, and proceeding southerly along 5th Ave to W 53rd St, and proceeding 8 westerly along W 53rd St to 7th Ave, and proceeding northerly along 7th 9 Ave to W 56th St, and proceeding easterly along W 56th St to 6th Ave, 10 and proceeding northerly along 6th Ave to W 57th St, and proceeding 11 westerly along W 57th St to Broadway, and proceeding northerly along 12 Broadway to Columbus Cir, and proceeding easterly along Columbus Cir to 13 W 59th St, and proceeding easterly along W 59th St to Grand Army Plz, 14 and proceeding easterly along Grand Army Plz to 5th Ave, and proceeding 15 northerly along 5th Ave to E 94th St, and proceeding easterly along E 16 94th St to Madison Ave, and proceeding northerly along Madison Ave to E 17 95th St, and proceeding easterly along E 95th St to Park Ave, and 18 proceeding northerly along Park Ave to E 96th St, and proceeding easter-19 ly along E 96th St to Lexington Ave, and proceeding northerly along 20 Lexington Ave to an alley midway between E 96th St and E 97th St, and 21 proceeding easterly along said alley to a walkway midway between Lexing-22 ton Ave and 3rd Ave, and proceeding southerly along said walkway to E 23 96th St, and proceeding easterly along E 96th St to 3rd Ave, and 24 proceeding southerly along 3rd Ave to E 94th St, and proceeding westerly 25 along E 94th St to Lexington Ave, and proceeding southerly along Lexing-26 ton Ave to E 93rd St, and proceeding easterly along E 93rd St to 3rd 27 Ave, and proceeding southerly along 3rd Ave to E 92nd St, and proceeding 28 easterly along E 92nd St to 2nd Ave, and proceeding southerly along 2nd 29 Ave to E 91st St, and proceeding easterly along E 91st St to 1st Ave, 30 and proceeding northerly along 1st Ave to E 93rd St, and proceeding 31 easterly along E 93rd St to E River Dr, and proceeding southerly along E 32 River Dr to F D R Dr, and proceeding southerly along F D R Dr to E 90th 33 St extended, and proceeding westerly along E 90th St extended to E End 34 Ave, and proceeding southerly along E End Ave to E 84th St, and proceeding easterly along E 84th St to F D R Dr, and proceeding southerly along 36 F D R Dr to E 37th St extended, and proceeding westerly along E 37th St 37 extended to E 37th St, and proceeding westerly along E 37th St to 1st 38 Ave, and proceeding southerly along 1st Ave to E 30th St, and proceeding 39 westerly along E 30th St to 2nd Ave, and proceeding southerly along 2nd 40 Ave to E 17th St, and proceeding westerly along E 17th St to Rutherford 41 Pl, and proceeding southerly along Rutherford Pl to E 15th St, and 42 proceeding westerly along E 15th St to Union Sq E, and proceeding south-43 erly along Union Sq E to 4th Ave, and proceeding southerly along 4th Ave 44 to E 10th St, and proceeding westerly along E 10th St to Broadway, and 45 proceeding northerly along Broadway to E 11th St, and proceeding wester-46 ly along E 11th St to University Pl, and proceeding northerly along 47 University Pl to E 13th St, and proceeding westerly along E 13th St to 48 5th Ave, and proceeding northerly along 5th Ave to E 14th St, and 49 proceeding easterly along E 14th St to Union Sq W, and proceeding north-50 erly along Union Sq W to E 16th St, and proceeding westerly along E 16th 51 St to 5th Ave, and proceeding northerly along 5th Ave to W 17th St, and 52 proceeding westerly along W 17th St to the point of beginning. 53 29. Twenty-ninth district. In the county of Bronx that portion bounded 54

29. Twenty-ninth district. In the county of Bronx that portion bounded by a line described as follows: Beginning at the point of intersection of the New York/Bronx county line and W Tremont Ave extended, and



proceeding easterly along W Tremont Ave extended to W Tremont Ave, and proceeding easterly along W Tremont Ave to Sedgwick Ave, and proceeding easterly along Sedgwick Ave to W Burnside Ave, and proceeding easterly 3 along W Burnside Ave to University Ave, and proceeding northerly along University Ave to W Burnside Ave, and proceeding easterly along W Burn-5 side Ave to Jerome Ave, and proceeding southerly along Jerome Ave to 6 Cross Bronx Expy, and proceeding easterly along Cross Bronx Expy to E 7 174th St, and proceeding easterly along E 174th St to Townsend Ave, and 8 proceeding southerly along Townsend Ave to Mount Eden Ave, and proceed-9 ing easterly along Mount Eden Ave to Mount Eden Pkwy, and proceeding 10 easterly along Mount Eden Pkwy to Sheridan Ave, and proceeding southerly 11 along Sheridan Ave to E 168th St, and proceeding easterly along E 12 St to Sherman Ave, and proceeding southerly along Sherman Ave to E 166th 13 St, and proceeding westerly along E 166th St to Sheridan Ave, and 14 proceeding northerly along Sheridan Ave to McClellan St, and proceeding 15 westerly along McClellan St to Grand Concourse, and proceeding southerly 16 along Grand Concourse to E 159th St, and proceeding easterly along E 17 159th St to Concourse Village W, and proceeding southerly along Conc-18 ourse Village W to E 156th St, and proceeding easterly along E 156th St 19 to Concourse Village E, and proceeding southerly along Concourse Village 20 E to Morris Ave, and proceeding southerly along Morris Ave to Park Ave, 21 and proceeding westerly along Park Ave to E 153rd St, and proceeding 22 easterly along E 153rd St to Morris Ave, and proceeding southerly along 23 Morris Ave to E 152nd St, and proceeding easterly along E 152nd St to 24 Courtlandt Ave, and proceeding southerly along Courtlandt Ave to 3rd 25 Ave, and proceeding easterly along 3rd Ave to E 147th St, and proceeding 26 easterly along E 147th St to Bergen Ave, and proceeding easterly along 27 Bergen Ave to E 149th St, and proceeding easterly along E 149th St to 28 Eagle Ave, and proceeding northerly along Eagle Ave to Westchester Ave, 29 and proceeding easterly along Westchester Ave to E 156th St, and 30 proceeding easterly along E 156th St to Union Ave, and proceeding south-31 erly along Union Ave to E 155th St, and proceeding easterly along E 32 155th St to Prospect Ave, and proceeding southerly along Prospect Ave to 33 E 149th St. and proceeding easterly along E 149th St to northern shore-34 line of East River, and proceeding westerly along said shoreline to New 35 York/Bronx county line, and proceeding northerly along New York/Bronx 36 county line to the point of beginning, and in the county of New York all 37 that portion bounded and described as follows: Beginning at the point of 38 intersection of Freedom Pl extended and W 71st St, and proceeding north-39 erly along Freedom Pl extended to W 72nd St, and proceeding easterly 40 along W 72nd St to Riverside Dr, and proceeding northerly along River-41 side Dr to W 75th St, and proceeding easterly along W 75th St to W End 42 Ave, and proceeding northerly along W End Ave to W 82nd St, and proceed-43 ing easterly along W 82nd St to Amsterdam Ave, and proceeding northerly 44 along Amsterdam Ave to W 89th St, and proceeding easterly along W 89th 45 St to Columbus Ave, and proceeding southerly along Columbus Ave to W 46 87th St, and proceeding easterly along W 87th St to Central Park W, and 47 proceeding northerly along Central Park W to Fred Douglass Cir, and 48 proceeding easterly along Fred Douglass Cir to Central Park N, and 49 proceeding easterly along Central Park N to Frawley Cir, and proceeding 50 southerly along Frawley Cir to 5th Ave, and proceeding southerly along 51 5th Ave to E 98th St, and proceeding easterly along E 98th St to Park 52 Ave, and proceeding southerly along Park Ave to E 97th St, and proceed-53 ing easterly along E 97th St to Lexington Ave, and proceeding northerly 54 along Lexington Ave to E 98th St, and proceeding easterly along E 98th 55 St to 3rd Ave, and proceeding northerly along 3rd Ave to E 99th St, and



S. 6696 216 A. 9525

proceeding westerly along E 99th St to Lexington Ave, and proceeding northerly along Lexington Ave to E 100th St, and proceeding easterly 2 along E 100th St to 3rd Ave, and proceeding northerly along 3rd Ave to E 3 101st St, and proceeding westerly along E 101st St to Park Ave, and 4 proceeding northerly along Park Ave to E 104th St, and proceeding easterly along E 104th St to Lexington Ave, and proceeding northerly along Lexington Ave to E 106th St, and proceeding westerly along E 106th St to 7 Park Ave, and proceeding northerly along Park Ave to E 108th St, and 8 proceeding easterly along E 108th St to Lexington Ave, and proceeding 9 northerly along Lexington Ave to E 110th St, and proceeding westerly 10 along E 110th St to Park Ave, and proceeding northerly along Park Ave to 11 E 112th St, and proceeding easterly along E 112th St to 1st Ave, and 12 proceeding southerly along 1st Ave to E 102nd St, and proceeding easter-13 ly along E 102nd St to E River Dr, and proceeding northerly along E 14 River Dr to E lllth St, and proceeding easterly along E lllth St to E 15 River Dr, and proceeding easterly along E River Dr to E 114th St extended, and proceeding westerly along E 114th St extended to E 114th 17 St, and proceeding westerly along E 114th St to 1st Ave, and proceeding 18 northerly along 1st Ave to E 115th St, and proceeding westerly along E 19 115th St to Lexington Ave, and proceeding northerly along Lexington Ave 20 to E 119th St, and proceeding easterly along E 119th St to 3rd Ave, and 21 proceeding southerly along 3rd Ave to E 118th St, and proceeding easter-22 ly along E 118th St to Pleasant Ave, and proceeding northerly along 23 Pleasant Ave to E 120th St, and proceeding easterly along E 120th St to 24 Paladino Ave, and proceeding northerly along Paladino Ave to 1st Ave, 25 and proceeding northerly along 1st Ave to E 126th St extended, and 26 proceeding westerly along E 126th St extended to E 126th St, and 27 proceeding westerly along E 126th St to 3rd Ave, and proceeding norther-28 ly along 3rd Ave to E 128th St, and proceeding westerly along E 128th St 29 to Lexington Ave, and proceeding northerly along Lexington Ave to E 30 129th St ramp, and proceeding easterly along said ramp to 3rd Ave, and proceeding easterly along 3rd Ave to the Bronx/New York county line, and 32 proceeding southerly along the Bronx/New York county line to the 33 Queens/New York county line, and proceeding southerly along the 34 Queens/New York county line to E 42nd St extended, and proceeding westerly along E 42nd St extended to F D R Dr, and proceeding northerly 36 along F D R Dr to E 84th St, and proceeding westerly along E 84th St to 37 E End Ave, and proceeding northerly along E End Ave to E 90th St 38 extended, and proceeding easterly along E 90th St extended to F D R Dr, and proceeding northerly along F D R Dr to E River Dr, and proceeding 40 northerly along E River Dr to E 93rd St, and proceeding westerly along E 41 93rd St to 1st Ave, and proceeding southerly along 1st Ave to E 91st St, 42 and proceeding westerly along E 91st St to 2nd Ave, and proceeding 43 northerly along 2nd Ave to E 92nd St, and proceeding westerly along E 92 rd St to 3rd Ave, and proceeding northerly along 3rd Ave to E 93rd St, 45 and proceeding westerly along E 93rd St to Lexington Ave, and proceeding 46 northerly along Lexington Ave to E 94th St, and proceeding easterly 47 along E 94th St to 3rd Ave, and proceeding northerly along 3rd Ave to E 48 96th St, and proceeding westerly along E 96th St to a walkway midway 49 between 3rd Ave and Lexington Ave, and proceeding northerly along said 50 walkway to an alley midway between E 96th St and E 97th St, and proceed-51 ing westerly along said alley to Lexington Ave, and proceeding southerly 52 along Lexington Ave to E 96th St, and proceeding westerly along E 96th St to Park Ave, and proceeding southerly along Park Ave to E 95th St, 54 and proceeding westerly along E 95th St to Madison Ave, and proceeding 55 southerly along Madison Ave to E 94th St, and proceeding westerly along



3

4

5

6

7

E 94th St to 5th Ave, and proceeding southerly along 5th Ave to Grand Army Plz, and proceeding westerly along Grand Army Plz to W 59th St, and proceeding westerly along W 59th St to Columbus Cir, and proceeding northerly along Columbus Cir to Central Park W, and proceeding northerly along Central Park W to W 72nd St, and proceeding westerly along W 72nd St to Broadway, and proceeding southerly along Broadway to Amsterdam Ave, and proceeding southerly along Amsterdam Ave to W 71st St, and proceeding westerly along W 71st St to the point of beginning.

8 30. Thirtieth district. In the county of New York that portion bounded 9 by a line described as follows: Beginning at the point of intersection 10 of Broadway and W 91st St, and proceeding northerly along Broadway to W 11 94th St, and proceeding easterly along W 94th St to Amsterdam Ave, and 12 proceeding northerly along Amsterdam Ave to W 95th St, and proceeding 13 westerly along W 95th St to Broadway, and proceeding northerly along 14 Broadway to W 96th St, and proceeding easterly along W 96th St to Amst-15 erdam Ave, and proceeding northerly along Amsterdam Ave to W 97th St, 16 and proceeding westerly along W 97th St to Broadway, and proceeding 17 northerly along Broadway to W 104th St, and proceeding easterly along W 18 104th St to Amsterdam Ave, and proceeding northerly along Amsterdam Ave 19 to W 105th St, and proceeding westerly along W 105th St to W End Ave, 20 and proceeding northerly along W End Ave to W-106th St, and proceeding 21 easterly along W 106th St to Amsterdam Ave, and proceeding northerly 22 along Amsterdam Ave to W 111th St, and proceeding westerly along W 111th 23 St to alley just after intersection, and proceeding southerly along 24 alley to W 110th St, and proceeding westerly along W 110th St to Broad-25 way, and proceeding northerly along Broadway to W 114th St, and proceed-26 ing westerly along W 114th St to Riverside Dr, and proceeding northerly 27 along Riverside Dr to W 119th St, and proceeding easterly along W 119th 28 St to Claremont Ave, and proceeding northerly along Claremont Ave to W 29 122nd St, and proceeding westerly along W 122nd St to Riverside Dr, and 30 proceeding northerly along Riverside Dr to Tiemann Pl, and proceeding 31 easterly along Tiemann Pl to Broadway, and proceeding northerly along 32 Broadway to W 125th St, and proceeding southerly along W 125th St to 33 Amsterdam Ave, and proceeding northerly along Amsterdam Ave to W 129th 34 St, and proceeding westerly along W 129th St to W 129th St extended, and 35 proceeding westerly along W 129th St extended to W 126th St, and 36 proceeding westerly along W 126th St to Broadway, and proceeding north-37 erly along Broadway to W 131st St, and proceeding easterly along W 131st 38 St to Old Broadway, and proceeding northerly along Old Broadway to 132nd 39 extended walkway, and proceeding easterly along 132nd St extended 40 walkway to Amsterdam Ave, and proceeding southerly along Amsterdam Ave 41 to W 131st St, and proceeding easterly along W 131st St to Convent Ave, 42 and proceeding northerly along Convent Ave to W 140th St, and proceeding 43 44 westerly along W 140th St to Hamilton Pl, and proceeding easterly along Hamilton Pl to W 141st St, and proceeding westerly along W 141st St to 45 Broadway, and proceeding northerly along Broadway to W 142nd St, and 46 proceeding easterly along W 142nd St to Hamilton Pl, and proceeding 47 easterly along Hamilton Pl to W 143rd St, and proceeding easterly along 48 W 143rd St to Convent Ave, and proceeding northerly along Convent Ave to 49 W 144th St, and proceeding westerly along W 144th St to Amsterdam Ave, 50 and proceeding northerly along Amsterdam Ave to W 148th St, and proceed-51 ing westerly along W 148th St to Broadway, and proceeding southerly 52 along Broadway to W 145th St, and proceeding westerly along W 145th St 53 to Riverside Dr, and proceeding northerly along Riverside Dr to W 151st 54 St, and proceeding easterly along W 151st St to Broadway, and proceeding 55 northerly along Broadway to W 152nd St, and proceeding easterly along W



152nd St to Amsterdam Ave, and proceeding northerly along Amsterdam Ave 1 to W 157th St, and proceeding easterly along W 157th St to Saint Nicho-2 las Ave, and proceeding northerly along Saint Nicholas Ave to W 158th 3 St, and proceeding westerly along W 158th St to Amsterdam Ave, and 4 proceeding northerly along Amsterdam Ave to W 159th St, and proceeding 5 easterly along W 159th St to Saint Nicholas Ave, and proceeding norther-6 ly along Saint Nicholas Ave to Amsterdam Ave, and proceeding northerly along Amsterdam Ave to W 163rd St, and proceeding easterly along W 163rd 7 8 St to Edgecombe Ave, and proceeding southerly along Edgecombe Ave to W 155th St, and proceeding easterly along W 155th St to Harlem River Dr 9 ramp, and proceeding northerly along said ramp to intersection with 10 Harlem River Dr northbound, and proceeding easterly to the Bronx/New 11 York county line, and proceeding southerly along the Bronx/New York 12 county line to 3rd Ave, and proceeding westerly along 3rd Ave to E 129th 13 St ramp, and proceeding westerly along said ramp to Lexington Ave, and 15 proceeding southerly along Lexington Ave to E 128th St, and proceeding easterly along E 128th St to 3rd Ave, and proceeding southerly along 3rd 17 Ave to E 126th St, and proceeding easterly along E 126th St to E 126th St extended, and proceeding easterly along E 126th St extended to 1st 19 Ave, and proceeding southerly along 1st Ave to Paladino Ave, and 20 proceeding easterly along Paladino Ave to E 120th St, and proceeding 21 westerly along E 120th St to Pleasant Ave, and proceeding southerly 22 along Pleasant Ave to E 118th St, and proceeding westerly along E 118th 23 St to 3rd Ave, and proceeding northerly along 3rd Ave to E 119th St, and 24 proceeding westerly along E 119th St to Lexington Ave, and proceeding 25 southerly along Lexington Ave to E 115th St, and proceeding easterly 26 along E 115th St to 1st Ave, and proceeding southerly along 1st Ave to E 27 114th St, and proceeding easterly along E 114th St to E 114th St 28 extended, and proceeding easterly along E 114th St extended to E River 29 Dr, and proceeding westerly along E River Dr to E 111th St, and proceed-30 ing westerly along E lllth St to E River Dr, and proceeding southerly 31 along E River Dr to E 102nd St, and proceeding westerly along E 102nd St 32 to 1st Ave, and proceeding northerly along 1st Ave to E 112th St, and 33 proceeding westerly along E 112th St to Park Ave, and proceeding south-34 erly along Park Ave to E 110th St, and proceeding easterly along E 110th 35 St to Lexington Ave, and proceeding southerly along Lexington Ave to E 36 108th St, and proceeding westerly along E 108th St to Park Ave, and 37 proceeding southerly along Park Ave to E 106th St, and proceeding east-38 erly along E 106th St to Lexington Ave, and proceeding southerly along 39 Lexington Ave to E 104th St, and proceeding westerly along E 104th St to 40 Park Ave, and proceeding southerly along Park Ave to E 101st St, and 41 proceeding easterly along E 101st St to 3rd Ave, and proceeding souther-42 ly along 3rd Ave to E 100th St, and proceeding westerly along E 100th St 43 to Lexington Ave, and proceeding southerly along Lexington Ave to E 99th St, and proceeding easterly along E 99th St to 3rd Ave, and proceeding 45 southerly along 3rd Ave to E 98th St, and proceeding westerly along E 98th St to Lexington Ave, and proceeding southerly along Lexington Ave 47 to E 97th St, and proceeding westerly along E 97th St to Park Ave, and proceeding northerly along Park Ave to E 98th St, and proceeding wester-49 ly along E 98th St to 5th Ave, and proceeding northerly along 5th Ave to 50 Frawley Cir, and proceeding westerly along Frawley Cir to Central Park 51 N, and proceeding westerly along Central Park N to Fred Douglass Cir, 52 and proceeding westerly along Fred Douglass Cir to Central Park W, and 53 proceeding southerly along Central Park W to W 87th St, and proceeding 54 westerly along W 87th St to Columbus Ave, and proceeding northerly along Columbus Ave to W 89th St, and proceeding westerly along W 89th St to



S. 6696 219 A. 9525

Amsterdam Ave, and proceeding northerly along Amsterdam Ave to W 91st 1 St, and proceeding westerly along W 91st St to the point of beginning. 2 31. Thirty-first district. In the county of New York that portion 3 bounded by a line described as follows: Beginning at the point of inter-4 section of the New York county line and I-495, and proceeding northerly 5 along the New York county line to the Bronx/New York county line, and 6 proceeding easterly along the Bronx/New York county line to Harlem River 7 Dr northbound ramp extended, and proceeding southerly along said ramp 8 extended to Harlem River Dr northbound ramp, and proceeding southerly 9 along Harlem River Dr northbound ramp to Harlem River Dr, and proceeding 10 southerly along Harlem River Dr to Harlem River Dr ramp, and proceeding 11 southerly along said ramp to W 155th St, and proceeding westerly along W 12 155th St to Edgecombe Ave, and proceeding northerly along Edgecombe Ave 13 to W 163rd St, and proceeding westerly along W 163rd St to Amsterdam 14 Ave, and proceeding southerly along Amsterdam Ave to St Nicholas Ave, 15 and proceeding southerly along St Nicholas Ave to W 159th St, and 16 proceeding westerly along W 159th St to Amsterdam Ave, and proceeding 17 southerly along Amsterdam Ave to W 158th St, and proceeding easterly 18 along W 158th St to Saint Nicholas Ave, and proceeding southerly along 19 Saint Nicholas Ave to W 157th St, and proceeding westerly along W 157th 20 St to Amsterdam Ave, and proceeding southerly along Amsterdam Ave to W 21 152nd St, and proceeding westerly along W 152nd St to Broadway, and 22 proceeding southerly along Broadway to W 151st St, and proceeding 23 westerly along W 151st St to Riverside Dr, and proceeding southerly 24 along Riverside Dr to W 145th St, and proceeding easterly along W 145th 25 St to Broadway, and proceeding northerly along Broadway to W 148th St, 26 and proceeding easterly along W 148th St to Amsterdam Ave, and proceed-27 ing southerly along Amsterdam Ave to W 144th St, and proceeding easterly 28 along W 144th St to Convent Ave, and proceeding southerly along Convent 29 Ave to W 143rd St, and proceeding westerly along W 143rd St to Hamilton 30 Pl, and proceeding westerly along Hamilton Pl to W 142nd St, and 31 proceeding westerly along W 142nd St to Broadway, and proceeding south-32 erly along Broadway to W 141st St, and proceeding easterly along W 141st 33 St to Hamilton Pl, and proceeding westerly along Hamilton Pl to W 140th 34 St, and proceeding easterly along W 140th St to Convent Ave, and 35 proceeding southerly along Convent Ave to W 131st St, and proceeding 36 westerly along W 131st St to Amsterdam Ave, and proceeding northerly 37 along Amsterdam Ave to W 132nd St extended walkway, and proceeding 38 westerly along W 132nd St extended walkway to Old Broadway to W 131st 39 St, and proceeding westerly along W 131st St to Broadway, and proceeding 40 southerly along Broadway to W 126th St, and proceeding easterly along W 41 126th St to W 129th St extended, and proceeding easterly along W 129th 42 St extended to W 129th St, and proceeding easterly along W 129th St to 43 Amsterdam Ave, and proceeding southerly along Amsterdam Ave to W 125th 44 St, and proceeding northerly along W 125th St to Broadway, and proceed-45 ing southerly along Broadway to Tiemann Pl, and proceeding westerly 46 along Tiemann Pl to Riverside Dr, and proceeding southerly along River-47 side Dr to W 122nd St, and proceeding easterly along W 122nd St to Clar-48 emont Ave, and proceeding southerly along Claremont Ave to W 119th St, 49 and proceeding westerly along W 119th St to Riverside Dr, and proceeding 50 southerly along Riverside Dr to W 114th St, and proceeding easterly 51 along W 114th St to Broadway, and proceeding southerly along Broadway to 52 W 110th St, and proceeding easterly along W 110th St to alley just after 53 intersection, and proceeding northerly along alley to W 111th St, and 54 proceeding easterly along W lllth St to Amsterdam Ave, and proceeding 55 southerly along Amsterdam Ave to W 106th St, and proceeding westerly 56



55

along W 106th St to W End Ave, and proceeding southerly along W End Ave 1 to W 105th St, and proceeding easterly along W 105th St to Amsterdam 2 Ave, and proceeding southerly along Amsterdam Ave to W 104th St, and 3 proceeding westerly along W 104th St to Broadway, and proceeding southerly along Broadway to W 97th St, and proceeding easterly along W 97th 5 St to Amsterdam Ave, and proceeding southerly along Amsterdam Ave to W 6 96th St, and proceeding westerly along W 96th St to Broadway, and 7 proceeding southerly along Broadway to W 95th St, and proceeding easter-8 ly along W 95th St to Amsterdam Ave, and proceeding southerly along 9 Amsterdam Ave to W 94th St, and proceeding westerly along W 94th St to 10 Broadway, and proceeding southerly along Broadway to W 91st St, and 11 proceeding easterly along W 91st St to Amsterdam Ave, and proceeding 12 southerly along Amsterdam Ave to W 82nd St, and proceeding westerly along W 82nd St to W End Ave, and proceeding southerly along W End Ave 14 W 75th St, and proceeding westerly along W 75th St to Riverside Dr, and proceeding southerly along Riverside Dr to W 72nd St, and proceeding 16 westerly along W 72nd St to Freedom Pl extended, and proceeding souther-17 ly along Freedom Pl extended to W 71st St, and proceeding westerly along 18 W 71st St to W 71st St extended, and proceeding westerly along W 71st St 19 extended to Henry Hudson Pkwy, and proceeding southerly along Henry 20 Hudson Pkwy to W 66th St extended, and proceeding easterly along W 66th 21 St extended to W 66th St, and proceeding easterly along W 66th St to W End Ave, and proceeding southerly along W End Ave to W 65th St, and 23 proceeding easterly along W 65th St to Amsterdam Ave, and proceeding southerly along Amsterdam Ave to W 61st St, and proceeding westerly 25 along W 61st St to W End Ave, and proceeding southerly along W End Ave 26 to W 59th St, and proceeding westerly along W 59th St to 12th Ave, and 27 proceeding southerly along 12th Ave to W 55th St, and proceeding easterly along W 55th St to Amtrak RR, and proceeding southerly along Amtrak 29 RR to W 54th St, and proceeding westerly along W 54th St to 11th Ave, 30 and proceeding southerly along 11th Ave to W 52nd St, and proceeding 31 easterly along W 52nd St to 10th Ave, and proceeding southerly along 10th Ave to W 51st St, and proceeding westerly along W 51st St to 11th 33 Ave, and proceeding southerly along 11th Ave to W 48th St, and proceed-34 ing easterly along W 48th St to Amtrak RR, and proceeding southerly 35 along Amtrak RR to W 47th St, and proceeding westerly along W 47th St to 36 11th Ave, and proceeding southerly along 11th Ave to W 43rd St, and 37 proceeding easterly along W 43rd St to Amtrak RR, and proceeding south-38 erly along Amtrak RR to W 42nd St, and proceeding westerly along W 42nd 39 St to 11th Ave, and proceeding southerly along 11th Ave to W 40th St, 40 and proceeding easterly along W 40th St to 8th Ave, and proceeding 41 southerly along 8th Ave to W 39th St, and proceeding easterly along W 42 39th St to 7th Ave, and proceeding southerly along 7th Ave to W 31st St, 43 and proceeding westerly along W 31st St to Dyer Ave, and proceeding 44 southerly along Dyer Ave to W 30th St, and proceeding easterly along W 45 30th St to 9th Ave, and proceeding southerly along 9th Ave to W 26th St, 46 and proceeding westerly along W 26th St to 10th Ave, and proceeding 47 northerly along 10th Ave to W 33rd St, and proceeding easterly along W 48 33rd St to 8th Ave, and proceeding northerly along 8th Ave to W 38th St, 49 and proceeding westerly along W 38th St to 10th Ave, and proceeding 50 northerly along 10th Ave to I-495, and proceeding westerly along I-495 51 to the point of beginning. 52 32. Thirty-second district. In the county of Bronx that portion bound-53 54

32. Thirty-second district. In the county of Bronx that portion bounded by a line described as follows: Beginning at the point of intersection of Concourse Village W and E 156th St, and proceeding northerly along Concourse Village W to E 159th St, and proceeding westerly along E



159th St to Grand Concourse, and proceeding northerly along Grand Conc-1 ourse to Mc Clellan St, and proceeding easterly along Mc Clellan St to Sheridan Ave, and proceeding southerly along Sheridan Ave to E 166th St, 3 and proceeding easterly along E 166th St to Sherman Ave, and proceeding 4 northerly along Sherman Ave to Mc Clellan St, and proceeding easterly 5 along Mc Clellan St to Morris Ave, and proceeding northerly along Morris 6 Ave to E 167th St, and proceeding westerly along E 167th St to Grant 7 Ave, and proceeding northerly along Grant Ave to E 169th St, and 8 proceeding easterly along E 169th St to Boston Rd, and proceeding east-9 erly along Boston Rd to Crotona Ave, and proceeding northerly along 10 Crotona Ave to E 170th St, and proceeding easterly along E 170th St to 11 Boston Rd, and proceeding easterly along Boston Rd to Southern Blvd, and 12 proceeding northerly along Southern Blvd to Crotona Park E, and proceed-13 ing westerly along Crotona Park E to Crotona Park N, and proceeding 14 westerly along Crotona Park N to Marmion Ave, and proceeding northerly 15 along Marmion Ave to Southern Blvd, and proceeding northerly along 16 Southern Blvd to E 180th St, and proceeding easterly along E 180th St to 17 Mohegan Ave, and proceeding northerly along Mohegan Ave to E 181st St, 18 and proceeding easterly along E 181st St to Daly Ave, and proceeding 19 northerly along Daly Ave to Bronx Park S, and proceeding easterly along 20 Bronx Park S to Boston Rd, and proceeding southerly along Boston Rd to E 21 179th St, and proceeding easterly along E 179th St to Bronx St, and 22 proceeding southerly along Bronx St to E Tremont Ave, and proceeding 23 easterly along E Tremont Ave to Devoe Ave, and proceeding southerly 24 along Devoe Ave to Wyatt St, and proceeding easterly along Wyatt St to 25 Bronx Park Ave, and proceeding northerly along Bronx Park Ave to Lebanon 26 St, and proceeding easterly along Lebanon St to Morris Park Ave, and 27 proceeding southerly along Morris Park Ave to E Tremont Ave, and 28 proceeding easterly along E Tremont Ave to Bronx River Pkwy, and 29 proceeding southerly along Bronx River Pkwy to Bronx River Ave, and 30 proceeding easterly along Bronx River Ave to Noble Ave, and proceeding 31 southerly along Noble Ave to Mansion St, and proceeding easterly along 32 Mansion St to Rosedale Ave, and proceeding southerly along Rosedale Ave 33 to E 174th St, and proceeding easterly along E 174th St to Beach Ave, 34 and proceeding southerly along Beach Ave to Westchester Ave, and 35 proceeding easterly along Westchester Ave to Virginia Ave, and proceed-36 ing northerly along Virginia Ave to Cross Bronx Expy westbound, and 37 proceeding easterly along Cross Bronx Expy westbound to Hugh J Grant 38 Cir, and proceeding easterly along Hugh J Grant Cir to Metropolitan Ave, 39 and proceeding northerly along Metropolitan Ave to McGraw Ave, and 40 proceeding westerly along McGraw Ave to Virginia Ave, and proceeding 41 northerly along Virginia Ave to Wood Ave, and proceeding westerly along 42 Wood Ave to Cross Bronx Svc Rd N, and proceeding westerly along Cross 43 Bronx Svc Rd N to Beach Ave, and proceeding northerly along Beach Ave to 44 Guerfain St, and proceeding easterly along Guerlain St to Taylor Ave, 45 and proceeding northerly along Taylor Ave to E Tremont Ave, and proceed-46 ing easterly along E Tremont Ave to Frisby Ave, and proceeding southerly 47 along Frisby Ave to Zerega Ave, and proceeding westerly along Zerega Ave 48 to Castle Hill Ave, and proceeding southerly along Castle Hill Ave to 49 Metropolitan Ave, and proceeding westerly along Metropolitan Ave to 50 Purdy St, and proceeding southerly along Purdy St to Starling Ave, and 51 proceeding westerly along Starling Ave to Unionport Rd, and proceeding 52 southerly along Unionport Rd to McGraw Ave, and proceeding westerly 53 along McGraw Ave to Pugsley Ave, and proceeding southerly along Pugsley 54 Ave to Cross Bronx Expy westbound, and proceeding easterly along Cross 55 Bronx Expy westbound to Gleason Ave extended, and proceeding westerly



along Gleason Ave extended to Gleason Ave, and proceeding westerly along Gleason Ave to Pugsley Ave, and proceeding southerly along Pugsley Ave 2 to Powell Ave, and proceeding easterly along Powell Ave to Olmstead Ave, 3 and proceeding southerly along Olmstead Ave to Blackrock Ave, and 4 proceeding easterly along Blackrock Ave to Castle Hill Ave, and proceeding southerly along Castle Hill Ave to Bruckner Blvd, and proceeding 6 westerly along Bruckner Blvd to Olmstead Ave, and proceeding southerly 7 along Olmstead Ave to Story Ave, and proceeding westerly along Story Ave to Pugsley Ave, and proceeding northerly along Pugsley Ave to Chatterton 9 Ave, and proceeding westerly along Chatterton Ave to Virginia Ave, and 10 proceeding northerly along Virginia Ave to Blackrock Ave, and proceeding 11 easterly along Blackrock Ave to Pugsley Ave, and proceeding northerly 12 along Pugsley Ave to Watson Ave, and proceeding westerly along Watson 13 Ave to White Plains Rd, and proceeding northerly along White Plains Rd 14 to Gleason Ave, and proceeding westerly along Gleason Ave to Leland Ave, 15 and proceeding southerly along Leland Ave to Bruckner Blvd, to Bruckner 16 Blvd westbound, and proceeding easterly along Bruckner Blvd westbound to 17 I-278 westbound entrance ramp to its intersection with I-278 eastbound 18 exit ramp, and proceeding easterly along said ramp to Bruckner Blvd westbound, and proceeding easterly along Bruckner Blvd westbound to 20 Bolton Ave, and proceeding southerly along Bolton Ave to Story Ave, and 21 proceeding westerly along Story Ave to Underhill Ave, and proceeding 22 southerly along Underhill Ave to Lafayette Ave, and proceeding easterly 23 along Lafayette Ave to White Plains Rd, and proceeding northerly along 24 White Plains Rd to Turnbull Ave, and proceeding easterly along Turnbull 25 Ave to Pugsley Ave, and proceeding southerly along Pugsley Ave to Homer 26 Ave, and proceeding easterly along Homer Ave to Olmstead Ave, and proceeding southerly along Olmstead Ave to Seward Ave, and proceeding 28 easterly along Seward Ave to Castle Hill Ave, and proceeding southerly 29 along Castle Hill Ave to Cincinnatus Ave, and proceeding easterly along 30 Cincinnatus Ave to Havemeyer Ave, and proceeding southerly along Havem-31 eyer Ave to Lacombe Ave, and proceeding westerly along Lacombe Ave to 32 Olmstead Ave, and proceeding northerly along Olmstead Ave to Randall 33 Ave, and proceeding westerly along Randall Ave to Stickball Blvd, and 34 proceeding northerly along Stickball Blvd to Seward Ave, and proceeding 35 westerly along Seward Ave to Thieriot Ave, and proceeding northerly 36 along Thieriot Ave to Lafayette Ave, and proceeding westerly along 37 Lafayette Ave to Sound View Ave, and proceeding northerly along Sound 38 View Ave to Rosedale Ave, and proceeding northerly along Rosedale Ave to 39 the westbound Bruckner Blvd, and proceeding westerly along the westbound 40 Bruckner Blvd to Metcalf Ave, and proceeding southerly along Metcalf Ave 41 to Seward Ave, and proceeding easterly along Seward Ave to Rosedale Ave, 42 and proceeding southerly along Rosedale Ave to Randall Ave, and proceed-43 ing easterly along Randall Ave to Commonwealth Ave, and proceeding 44 southerly along Commonwealth Ave to Lacombe Ave, and proceeding westerly 45 along Lacombe Ave to Obrien Ave extended, and proceeding southerly along 46 Obrien Ave extended to northeastern Bronx River shoreline, and proceed-47 ing northerly along northeastern Bronx River shoreline to Lafayette Ave, 48 and proceeding northerly along Lafayette Ave to Colgate Ave, and 49 proceeding northerly along Colgate Ave to Story Ave, and proceeding 50 easterly along Story Ave to Elder Ave, and proceeding northerly along 51 Elder Ave to the westbound Bruckner Blvd, and proceeding westerly along 52 the westbound Bruckner Blvd to Hunts Point Ave, and proceeding southerly 53 along Hunts Point Ave to Seneca Ave, and proceeding easterly along Sene-54 ca Ave to Longfellow Ave, and proceeding southerly along Longfellow Ave 55 to Lafayette Ave, and proceeding easterly along Lafayette Ave to Drake



St, and proceeding southerly along Drake St to Spofford Ave, and proceeding westerly along Spofford Ave to Longfellow Ave, and proceeding southerly along Longfellow Ave to Hunts Point Ave, and proceeding north-3 erly along Hunts Point Ave to Faile St, and proceeding southerly along Faile St to Spofford Ave, and proceeding westerly along Spofford Ave to 5 Barretto St, and proceeding southerly along Barretto St to Randall Ave, 6 7 and proceeding westerly along Randall Ave to Casanova St, and proceeding northerly along Casanova St to Spofford Ave, and proceeding westerly along Spofford Ave to Tiffany St, and proceeding northerly along Tiffany 9 St to Lafayette Ave, and proceeding westerly along Lafayette Ave to the 10 eastbound Bruckner Blvd, and proceeding southerly along the eastbound 11 Bruckner Blvd to Leggett Ave, and proceeding easterly along Leggett Ave 12 to Dupont St, and proceeding southerly along Dupont St to Oakpoint Ave, 13 and proceeding easterly along Oakpoint Ave to Tiffany St, and proceeding 14 southerly along Tiffany St to E Bay Ave, and proceeding easterly along E 15 Bay Ave to Casanova St, and proceeding southerly along Casanova St to 16 Viele Ave, and proceeding easterly along Viele Ave to Barretto St, and 17 proceeding southerly along Barretto St to Ryawa Ave, and proceeding 18 easterly along Ryawa Ave to Halleck St, and proceeding southerly along 19 Halleck St to to the northern East River shoreline, and proceeding 20 21 westerly along the northern East River shoreline to E 149th St, and proceeding northerly along E 149th St to Prospect Ave, and proceeding 22 northerly along Prospect Ave to E 155th St, and proceeding westerly 23 along E 155th St to Union Ave, and proceeding northerly along Union Ave 24 25 to E 156th St, and proceeding westerly along E 156th St to Westchester 26 Ave, and proceeding westerly along Westchester Ave to Eagle Ave, and 27 proceeding southerly along Eagle Ave to E 149th St, and proceeding westerly along E 149th St to Bergen Ave, and proceeding westerly along 28 Bergen Ave to E 147th St, and proceeding westerly along E 147th St to 29 30 3rd Ave, and proceeding westerly along 3rd Ave to Courtlandt Ave, and 31 proceeding northerly along Courtlandt Ave to E 152nd St, and proceeding 32 westerly along E 152nd St to Morris Ave, and proceeding northerly along Morris Ave to E 153rd St, and proceeding westerly along E 153rd St to 33 34 Park Ave, and proceeding northerly along Park Ave to Morris Ave, and proceeding northerly along Morris Ave to Concourse Village E, and 35 proceeding northerly along Concourse Village E to E 156th St, and 36 37 proceeding westerly along E 156th St to the point of beginning. 38

33. Thirty-third district. In the county of Bronx that portion bounded by a line described as follows: Beginning at the point of intersection of the New York/Bronx county line and W Tremont Ave extended, and proceeding northerly along the New York/Bronx county line to Marble Hill Ave, and proceeding northerly along Marble Hill Ave to Kingsbridge Ave, and proceeding northerly along Kingsbridge Ave to W 231st St, and proceeding easterly along W 231st St to Godwin Ter, and proceeding northerly along Godwin Ter to W 232nd St, and proceeding westerly along W 232nd St to Corlear Ave, and proceeding northerly along Corlear Ave to W 234th St, and proceeding easterly along W 234th St to Kingsbridge Ave, and proceeding northerly along Kingsbridge Ave to W 238th St, and proceeding easterly along W 238th St to Broadway, and proceeding southerly along Broadway to W 237th St, and proceeding easterly along W 237th St to Putnam Ave W Exd, and proceeding northerly along Putnam Ave W Exd to W 238th St, and proceeding easterly along W 238th St to Bailey Ave, and proceeding southerly along Bailey Ave to Bailey Pl, and proceeding easterly along Bailey Pl to Fort Independence St, and proceeding southerly along Fort Independence St to Heath Ave, and proceeding easterly along Heath Ave to Sedgwick Ave, and proceeding southerly along Sedgwick

39 40

41

42

43

44

45

46 47

48

49 50

51

52

53 54

55

56

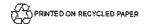


Ave to Reservoir Ave, and proceeding southerly along Reservoir Ave to W 1 195th St, and proceeding easterly along W 195th St to Jerome Ave, and proceeding northerly along Jerome Ave to E 199th St, and proceeding 3 southerly along E 199th St to Bainbridge Ave, and proceeding westerly along Bainbridge Ave to E 198th St, and proceeding southerly along E 5 198th St to Marion Ave, and proceeding easterly along Marion Ave to E 6 199th St, and proceeding southerly along E 199th St to Webster Ave, and 7 proceeding westerly along Webster Ave to E 188th St, and proceeding 8 easterly along E 188th St to 3rd Ave, and proceeding southerly along 3rd 9 Ave to E 188th St, and proceeding easterly along E 188th St to Washing-10 ton Ave, and proceeding northerly along Washington Ave to E 189th St, 11 and proceeding easterly along E 189th St to Lorillard Pl, and proceeding 12 northerly along Lorillard Pl to E Fordham Rd, and proceeding easterly along E Fordham Rd to Hoffman St, and proceeding southerly along Hoffman 14 St to E 188th St, and proceeding easterly along E 188th St to Arthur 15 Ave, and proceeding northerly along Arthur Ave to E 189th St, and 16 proceeding easterly along E 189th St to Crotona Ave, and proceeding 17 northerly along Crotona Ave to E Fordham Rd eastbound ramp, and proceed-18 ing easterly along said ramp to E Fordham Rd, and proceeding easterly 19 along E Fordham Rd to Bronx River Pkwy southbound ramp, and proceeding 20 southerly along said ramp to Boston Rd, and proceeding easterly along 21 Boston Rd to Lydig Ave, and proceeding easterly along Lydig Ave to Bronx 22 Park E, and proceeding southerly along Bronx Park E to Bronxdale Ave, 23 and proceeding easterly along Bronxdale Ave to Van Nest Ave, and 24 proceeding westerly along Van Nest Ave to Barnes Ave, and proceeding 25 southerly along Barnes Ave to Baker Ave, and proceeding westerly along 26 Baker Ave to Unionport Rd, and proceeding easterly along Unionport Rd to 27 Amtrak RR, and proceeding easterly along Amtrak RR to Bronxdale Ave, and 28 proceeding easterly along Bronxdale Ave to E Tremont Ave, and proceeding 29 westerly along E Tremont Ave to Taylor Ave, and proceeding southerly along Taylor Ave to Guerlain St, and proceeding westerly along Guerlain 31 St to Beach Ave, and proceeding southerly along Beach Ave to Cross Bronx 32 Service Rd N, and proceeding easterly along Cross Bronx Service Rd N to 33 Wood Ave, and proceeding easterly along Wood Ave to Virginia Ave, and 34 proceeding southerly along Virginia Ave to McGraw Ave, and proceeding 35 easterly along McGraw Ave to Metropolitan Ave, and proceeding southerly 36 along Metropolitan Ave to Hugh J Grant Cir, and proceeding westerly 37 along Hugh J Grant Cir to Cross Bronx Expy westbound, and proceeding 38 westerly along Cross Bronx Expy westbound to Virginia Ave, and proceed-39 ing southerly along Virginia Ave to Westchester Ave, and proceeding 40 westerly along Westchester Ave to Beach Ave, and proceeding northerly along Beach Ave to E 174th St, and proceeding westerly along E 174th St 42 to Rosedale Ave, and proceeding northerly along Rosedale Ave to Mansion 43 St, and proceeding westerly along Mansion St to Noble Ave, and proceed-44 ing northerly along Noble Ave to Bronx River Ave, and proceeding wester-45 ly along Bronx River Ave to Bronx River Pkwy, and proceeding northerly 46 along Bronx River Pkwy to E Tremont Ave, and proceeding westerly along E 47 Tremont Ave to Morris Park Ave, and proceeding northerly along Morris 48 Park Ave to Lebanon St, and proceeding westerly along Lebanon St to 49 Bronx Park Ave, and proceeding southerly along Bronx Park Ave to Wyatt 50 St, and proceeding westerly along Wyatt St to Devoe Ave, and proceeding 51 northerly along Devoe Ave to E Tremont Ave, and proceeding westerly along E Tremont Ave to Bronx St, and proceeding northerly along Bronx St 53 to E 179th St, and proceeding westerly along E 179th St to Boston Rd, 54 and proceeding northerly along Boston Rd to Bronx Park S, and proceeding 55 westerly along Bronx Park S to Daly Ave, and proceeding southerly along



Daly Ave to E 181st St, and proceeding westerly along E 181st St to Mohegan Ave, and proceeding southerly along Mohegan Ave to E 180th St, and proceeding westerly along E 180th St to Southern Blvd, and proceed-3 ing southerly along Southern Blvd to Marmion Ave, and proceeding southerly along Marmion Ave to Crotona Park N, and proceeding easterly along 5 6 Crotona Park N to Crotona Park E, and proceeding southerly along Crotona 7 Park E to Southern Blvd, and proceeding southerly along Southern Blvd to Boston Rd, and proceeding southerly along Boston Rd to E 170th St, and proceeding westerly along E 170th St to Crotona Ave, and proceeding 9 10 southerly along Crotona Ave to Boston Rd, and proceeding westerly along 11 Boston Rd to E 169th St, and proceeding westerly along E 169th St to Grant Ave, and proceeding southerly along Grant Ave to E 167th St, and 12 proceeding easterly along E 167th St to Morris Ave, and proceeding 13 southerly along Morris Ave to Mc Clellan St, and proceeding westerly 14 along Mc Clellan St to Sherman Ave, and proceeding northerly along Sherman Ave to E 168th St, and proceeding westerly along E 168th St to Sher-16 17 idan Ave, and proceeding northerly along Sheridan Ave to Mount Eden Pkwy, and proceeding westerly along Mount Eden Pkwy to Mount Eden Ave, 18 and proceeding westerly along Mount Eden Ave to Townsend Ave, and proceeding northerly along Townsend Ave to E 174th St, and proceeding 20 21 westerly along E 174th St to Cross Bronx Expy, and proceeding westerly 22 along Cross Bronx Expy to Jerome Ave, and proceeding northerly along 23 Jerome Ave to W Burnside Ave, and proceeding westerly along W Burnside Ave to University Ave, and proceeding southerly along University Ave to 24 25 W Burnside Ave, and proceeding westerly along W Burnside Ave to Sedqwick Ave, and proceeding westerly along Sedgwick Ave to W Tremont Ave, and 26 27 proceeding westerly along W Tremont Ave to W Tremont Ave extended, and 28 proceeding northerly along W Tremont Ave extended to the point of begin-29 ning.

30 34. Thirty-fourth district. In the county of the Bronx that portion 31 bounded by a line described as follows: Beginning at the point of inter-32 section of the New York/New Jersey state line and the New York/Bronx 33 county line, and proceeding northerly along the New York/New Jersey 34 state line to the Westchester/Bronx county line, and proceeding easterly 35 along the Westchester/Bronx county line to Nereid Ave, and proceeding 36 easterly along Nereid Ave to Bullard Ave, and proceeding southerly along 37 Bullard Ave to E 236th St, and proceeding easterly along E 236th St to 38 Bronx Blvd, and proceeding southerly along Bronx Blvd to E Gun Hill Rd, 39 and proceeding westerly along E Gun Hill Rd to Amtrak RR, and proceeding northerly along Amtrak RR to E 211th St extended, and proceeding wester-40 41 ly along E 211th St extended to E 211th St, and proceeding westerly along E 211th St to Bainbridge Ave, and proceeding northerly along Bain-42 bridge Ave to Jerome Ave, and proceeding southerly along Jerome Ave to W 43 44 Gun Hill Rd, and proceeding westerly along W Gun Hill Rd to W Mosholu 45 Pkwy N, and proceeding southerly along W Mosholu Pkwy N to Jerome Ave, 46 and proceeding southerly along Jerome Ave to W Mosholu Pkwy S, and 47 proceeding northerly along W Mosholu Pkwy S to Paul Ave, and proceeding 48 southerly along Paul Ave to W 205th St, and proceeding easterly along W 205th St to Jerome Ave, and proceeding southerly along Jerome Ave to E 49 50 204th St, and proceeding easterly along E 204th St to Grand Concourse, 51 and proceeding southerly along Grand Concourse to E 201st St, and 52 proceeding easterly along E 201st St to Webster Ave, and proceeding easterly along Webster Ave to Mosholu Pkwy, and proceeding southerly 53 along Mosholu Pkwy to Dr Theodore Kazimiroff Blvd, and proceeding east-54 55 erly along Dr Theodore Kazimiroff Blvd to S Southern Blvd, and proceeding easterly along S Southern Blvd to Allerton Ave, and proceeding east-



s. 6696

erly along Allerton Ave to Eastchester Rd, and proceeding northerly 1 along Eastchester Rd to Schorr Pl, and proceeding easterly along Schorr 2 Pl to Woodhull Ave, and proceeding northerly along Woodhull Ave to Arnow 3 Ave, and proceeding easterly along Arnow Ave to E Gun Hill Rd, and proceeding easterly along E Gun Hill Rd to I-95, and proceeding souther-5 ly along I-95 to Bronx and Pelham Pkwy, and proceeding easterly along 6 Bronx and Pelham Pkwy to Shore Rd, and proceeding northerly along Shore 7 Rd to the Hutchinson River center line, and westerly along the Hutchin-8 son River center line to Amtrak RR, and proceeding southerly along 9 Amtrak RR to western Hutchinson River shoreline, and proceeding norther-10 ly along western Hutchinson River shoreline to Hutchinson River Pkwy, 11 and proceeding southerly along Hutchinson River Pkwy to Bartow Ave, and 12 proceeding westerly along Bartow Ave to Co Op City Blvd, and proceeding 13 northerly along Co Op City Blvd to Rombouts Ave, and proceeding norther-14 ly along Rombouts Ave to Givan Ave, and proceeding easterly along Givan 15 Ave to Merritt Ave, and proceeding northerly along Merritt Ave to 16 Tillotson Ave, and proceeding westerly along Tillotson Ave to Baychester 17 Ave, and proceeding westerly along Baychester Ave to Co Op City Blvd, 18 and proceeding westerly along Co Op City Blvd to I-95 southbound, and 19 proceeding easterly along I-95 southbound to Rombouts Ave, and proceed-20 ing northerly along Rombouts Ave to Hollers Ave, and proceeding easterly 21 along Hollers Ave to Conner St, and proceeding northerly along Conner St 22 to Provost Ave, and proceeding northerly along Provost Ave to the 23 Westchester/Bronx county line, and proceeding easterly along 24 Westchester/Bronx county line to the Nassau/Bronx county line, and 25 proceeding southerly along the Nassau/Bronx county line to 26 Queens/Bronx county line, and proceeding westerly along the Queens/Bronx 27 county line to the New York/Bronx county line, and proceeding westerly 28 along the New York/Bronx county line to the northern East River shore-29 line, and proceeding northerly along said shoreline to Halleck St, and 30 proceeding northerly along Halleck St to Ryawa Ave, and proceeding 31 westerly along Ryawa Ave to Barretto St, and proceeding northerly along 32 Barretto St to Viele Ave, and proceeding westerly along Viele Ave to 33 Casanova St, and proceeding northerly along Casanova St to E Bay Ave, and proceeding westerly along E Bay Ave to Tiffany St, and proceeding 35 northerly along Tiffany St to Oakpoint Ave, and proceeding westerly 36 along Oakpoint Ave to Dupont St, and proceeding northerly along Dupont 37 St to Leggett Ave, and proceeding westerly along Leggett Ave to Bruckner 38 Blvd, and proceeding northerly along Bruckner Blvd to Lafayette Ave, and 39 proceeding easterly along Lafayette Ave to Tiffany St, and proceeding 40 southerly along Tiffany St to Spofford Ave, and proceeding easterly 41 along Spofford Ave to Casanova St, and proceeding southerly along Casa-42 nova St to Randall Ave, and proceeding easterly along Randall Ave to Barretto St, and proceeding northerly along Barretto St to Spofford Ave, 44 and proceeding easterly along Spofford Ave to Faile St, and proceeding northerly along Faile St to Hunts Point Ave, and proceeding southerly 46 along Hunts Point Ave to Longfellow Ave, and proceeding northerly along 47 Longfellow Ave to Spofford Ave, and proceeding easterly along Spofford 48 Ave to Drake St, and proceeding northerly along Drake St to Lafayette 49 Ave, and proceeding westerly along Lafayette Ave to Longfellow Ave, and 50 proceeding northerly along Longfellow Ave to Seneca Ave, and proceeding 51 westerly along Seneca Ave to Hunts Point Ave, and proceeding northerly 52 along Hunts Point Ave to Bruckner Blvd, and proceeding northeasterly 53 along Bruckner Blvd to Elder Ave, and proceeding southerly along Elder 54 Ave to Story Ave, and proceeding westerly along Story Ave to Colgate 55 Ave, and proceeding southerly along Colgate Ave to Lafayette Ave, and

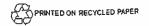
226



proceeding southerly along Lafayette Ave to northeastern Bronx River 1 shoreline, and proceeding easterly along northeastern Bronx River shoreline to Obrien Ave extended, and proceeding northwesterly along Obrien 3 Ave extended to Lacombe Ave, and proceeding easterly along Lacombe Ave 4 to Commonwealth Ave, and proceeding northerly along Commonwealth Ave to 5 Randall Ave, and proceeding westerly along Randall Ave to Rosedale Ave, and proceeding northerly along Rosedale Ave to Seward Ave, and proceed-7 ing westerly along Seward Ave to Metcalf Ave, and proceeding northerly 8 along Metcalf Ave to Bruckner Blvd westbound, and proceeding easterly 9 along Bruckner Blvd westbound to Rosedale Ave, and proceeding southerly 10 along Rosedale Ave to Sound View Ave, and proceeding southerly along 11 Sound View Ave to Lafayette Ave, and proceeding easterly along Lafayette 12 Ave to Thieriot Ave, and proceeding southerly along Thieriot Ave to 13 Seward Ave, and proceeding easterly along Seward Ave to Stickball Blvd, 14 and proceeding southerly along Stickball Blvd to Randall Ave, and 15 proceeding easterly along Randall Ave to Olmstead Ave, and proceeding 16 southerly along Olmstead Ave to Lacombe Ave, and proceeding easterly 17 along Lacombe Ave to Havemeyer Ave, and proceeding northerly along 18 Havemeyer Ave to Cincinnatus Ave, and proceeding westerly along Cincin-19 natus Ave to Castle Hill Ave, and proceeding northerly along Castle Hill 20 Ave to Seward Ave, and proceeding westerly along Seward Ave to Olmstead 21 Ave, and proceeding northerly along Olmstead Ave to Homer Ave, and 22 proceeding westerly along Homer Ave to Pugsley Ave, and proceeding 23 northerly along Pugsley Ave to Turnbull Ave, and proceeding westerly 24 along Turnbull Ave to White Plains Rd, and proceeding southerly along 25 White Plains Rd to Lafayette Ave, and proceeding westerly along Lafay-26 ette Ave to Underhill Ave, and proceeding northerly along Underhill Ave 27 to Story Ave, and proceeding easterly along Story Ave to Bolton Ave, and 28 proceeding northerly along Bolton Ave to Bruckner Blvd eastbound, and 29 proceeding westerly along Bruckner Blvd eastbound to I-278 eastbound 30 exit ramp to its intersection with I-278 westbound entrance ramp, and 31 proceeding easterly along said ramp to Bruckner Blvd westbound, and 32 proceeding westerly along Bruckner Blvd westbound to Leland Ave, and 33 proceeding northerly along Leland Ave to Gleason Ave, and proceeding easterly along Gleason Ave to White Plains Rd, and proceeding southerly 35 along White Plains Rd to Watson Ave, and proceeding easterly along Watson Ave to Pugsley Ave, and proceeding southerly along Pugsley Ave to 37 Blackrock Ave, and proceeding westerly along Blackrock Ave to Virginia Ave, and proceeding southerly along Virginia Ave to Chatterton Ave, and 39 proceeding easterly along Chatterton Ave to Pugsley Ave, and proceeding 40 southerly along Pugsley Ave to Story Ave, and proceeding easterly along 41 Story Ave to Olmstead Ave, and proceeding northerly along Olmstead Ave 42 to Bruckner Blvd eastbound, and proceeding easterly along Bruckner Blvd 43 eastbound to Castle Hill Ave, and proceeding northerly along Castle Hill 44 Ave 'to Blackrock Ave, and proceeding westerly along Blackrock Ave to 45 Olmstead Ave, and proceeding northerly along Olmstead Ave to Powell Ave, 46 47 and proceeding westerly along Powell Ave to Pugsley Ave, and proceeding northerly along Pugsley Ave to Gleason Ave, and proceeding easterly 48 49 along Gleason Ave to Cross Bronx Expy westbound, and proceeding westerly along Cross Bronx Expy westbound to Pugsley Ave, and proceeding norther-50 ly along Pugsley Ave to McGraw Ave, and proceeding easterly along McGraw 51 Ave to Unionport Rd, and proceeding northerly along Unionport Rd to 52 Starling Ave, and proceeding easterly along Starling Ave to Purdy St, 53 54 and proceeding northerly along Purdy St to Metropolitan Ave, and proceeding easterly along Metropolitan Ave to Castle Hill Ave, and 55 proceeding northerly along Castle Hill Ave to Zerega Ave, and proceeding 56



easterly along Zerega Ave to Frisby Ave, and proceeding northerly along 1 Frisby Ave to E Tremont Ave, and proceeding westerly along E Tremont Ave to Bronxdale Ave, and proceeding northerly along Bronxdale Ave to Amtrak 3 RR, and proceeding westerly along Amtrak RR to Unionport Rd, and 4 proceeding westerly along Unionport Rd to Baker Ave, and proceeding easterly along Baker Ave to Barnes Ave, and proceeding northerly along 6 Barnes Ave to Van Nest Ave, and proceeding easterly along Van Nest Ave 7 to Bronxdale Ave, and proceeding northerly along Bronxdale Ave to Bronx 8 Park E, and proceeding northerly along Bronx Park E to Lydig Ave, and 9 proceeding westerly along Lydig Ave to Boston Rd, and proceeding wester-10 ly along Boston Rd to Bronx River Pkwy southbound ramp, and proceeding 11 westerly along Bronx River Pkwy southbound ramp to E Fordham Rd, and 12 proceeding westerly along E Fordham Rd to Crotona Ave, and proceeding southerly along Crotona Ave to E 189th St, and proceeding westerly along 14 E 189th St to Arthur Ave, and proceeding southerly along Arthur Ave to E 15 188th St, and proceeding westerly along E 188th St to Hoffman St, and 16 proceeding northerly along Hoffman St to E Fordham Rd, and proceeding 17 westerly along E Fordham Rd to Lorillard Pl, and proceeding southerly 18 along Lorillard Pl to E 189th St, and proceeding westerly along E 189th 19 St to Washington Ave, and proceeding southerly along Washington Ave to E 20 188th St, and proceeding westerly along E 188th St to 3rd Ave, and 21 proceeding northerly along 3rd Ave to E 188th St, and proceeding westerly along E 188th St to Webster Ave, and proceeding northerly along 23 Webster Ave to E 199th St, and proceeding northerly along E 199th St to Marion Ave, and proceeding westerly along Marion Ave to E 198th St, and 25 proceeding northerly along E 198th St to Bainbridge Ave, and proceeding easterly along Bainbridge Ave to E 199th St, and proceeding northerly 27 along E 199th St to Jerome Ave, and proceeding westerly along Jerome Ave to W 195th St, and proceeding westerly along W 195th St to Reservoir 29 Ave, and proceeding northerly along Reservoir Ave to Sedgwick Ave, and 30 proceeding northerly along Sedgwick Ave to Heath Ave, and proceeding 31 westerly along Heath Ave to Fort Independence St, and proceeding northerly along Fort Independence St to Bailey Pl, and proceeding westerly 33 along Bailey Pl to W 234th St, and proceeding westerly along W 234th St 34 to Bailey Ave, and proceeding northerly along Bailey Ave to W 238th St, 35 and proceeding westerly along W 238th St to Putnam Ave W Extended, and 36 proceeding southerly along Putnam Ave W Extended to W 237th St, and 37 proceeding westerly along W 237th St to Broadway, and proceeding north-38 erly along Broadway to W 238th St, and proceeding westerly along W 238th 39 St to Kingsbridge Ave, and proceeding southerly along Kingsbridge Ave to 40 W 234th St, and proceeding westerly along W 234th St to Corlear Ave, and 41 proceeding southerly along Corlear Ave to W 232nd St, and proceeding 42 easterly along W 232nd St to Godwin Ter, and proceeding southerly along 43 Godwin Ter to W 231st St, and proceeding westerly along W 231st St to 44 Kingsbridge Ave, and proceeding southerly along Kingsbridge Ave to 45 Marble Hill Ave, and proceeding southerly along Marble Hill Ave to the 46 New York/Bronx county line, and proceeding westerly along the New 47 York/Bronx county line to the point of beginning; and in the county of 48 Westchester the town of Pelham and that portion of the city of Mount 49 Vernon bounded by a line described as follows: Beginning at the point of 50 intersection of the Yonkers/Mount Vernon city line and Cross County Pkwy 51 northbound, and proceeding northerly along the Yonkers/Mount Vernon city 52 line to the Eastchester town/Mount Vernon city line, and proceeding 53 easterly along the Eastchester town/Mount Vernon city line to the New 54 Rochelle/Mount Vernon city line, and proceeding southerly along the New 55 Rochelle/Mount Vernon city line to the Mount Vernon city/Pelham town



line, and proceeding southerly along the Mount Vernon city/Pelham town line to Cross County Pkwy southbound ramp, and proceeding westerly along said ramp to Cross County Pkwy northbound, and proceeding westerly along Cross County Pkwy northbound to the point of beginning.

1

2

4

5 Thirty-fifth district. In the county of Westchester, the towns of Greenburgh, Scarsdale; and in the city of New Rochelle that portion 6 bounded by a line described as follows: Beginning at the point of inter-7 section of the Scarsdale town/New Rochelle city line and Quaker Ridge 8 Rd, and proceeding westerly along Quaker Ridge Rd to Pinebrook Blvd, and 9 proceeding northerly along Pinebrook Blvd to Brookwood Rd, and proceed-10 ing northerly along Brookwood Rd to Hutchinson River Pkwy southbound, 11 and proceeding westerly along Hutchinson River Pkwy southbound to Hanson 12 Ln, and proceeding southerly along Hanson Ln to Victory Blvd, and 13 proceeding southerly along Victory Blvd to Broadfield Rd, and proceeding 14 easterly along Broadfield Rd to Victory Blvd northbound, and proceeding 15 southerly along Victory Blvd northbound to Mildred Pkwy, and proceeding 16 westerly along Mildred Pkwy to Van Meter Fenway, and proceeding souther-17 18 ly along Van Meter Fenway to Van Meter Fens, and proceeding southerly along Van Meter Fens to Quaker Ridge Rd, and proceeding westerly along 19 20 Quaker Ridge Rd to North Ave, and proceeding northerly along North Ave to North Ave southbound, and proceeding northerly along North Ave south-21 22 bound to Mill Rd eastbound, and proceeding westerly along Mill Rd east-23 bound to the Eastchester town/New Rochelle city line, and proceeding southerly along the Eastchester town/New Rochelle city line to Butchin-24 son River Pkwy southbound, and proceeding easterly along Hutchinson 25 River Pkwy southbound to Webster Ave, and proceeding easterly along 26 27 Webster Ave to Upland Rd extended, and proceeding easterly along Upland 28 Rd extended to Hutchinson River Pkwy northbound ramp, and proceeding southerly along said ramp to Webster Ave, and proceeding southerly along 29 Webster Ave to Bon Air Ave, and proceeding easterly along Bon Air Ave to 30 North Ave, and proceeding southerly along North Ave to Barberry Ln, and 31 proceeding easterly along Barberry Ln to Barberry Ln extended, and 32 33 proceeding easterly along Barberry Ln extended to intersection of Croft Ter and Overlook Rd, and proceeding southerly along Croft Ter to 34 35 Lyncroft Rd, and proceeding southerly along Lyncroft Rd to Hillside Cres 36 extended, and proceeding easterly along Hillside Cres extended to Hillside Cres, and proceeding northerly along Hillside Cres to Pinebrook 37 38 Blvd southbound, and proceeding southerly along Pinebrook Blvd south-39 bound to Pinebrook Rd, and proceeding southerly along Pinebrook Rd to 40 5th Ave, and proceeding westerly along 5th Ave to North Ave, and 41 proceeding northerly along North Ave to Mayflower Ave, and proceeding westerly along Mayflower Ave to Webster Ave, and proceeding southerly 42 along Webster Ave to Coligni Ave, and proceeding westerly along Coligni 43 44 Ave to Bergholz Dr, and proceeding southerly along Bergholz Dr to Lake-45 side Dr, and proceeding westerly along Lakeside Dr to Glenwood Ave, and proceeding southerly along Glenwood Ave to Lincoln Ave, and proceeding 46 47 easterly along Lincoln Ave to Wood Pl, and proceeding southerly along 48 Wood Pl to French Ridge, and proceeding easterly along French Ridge to Webster Ave, and proceeding southerly along Webster Ave to Lockwood Ave, 49 and proceeding westerly along Lockwood Ave to 4th St, and proceeding 50 51 southerly along 4th St to Washington Ave, and proceeding easterly along 52 Washington Ave to 3rd St, and proceeding southerly along 3rd St to 3rd 53 St extended, and proceeding southerly along 3rd St extended to Penn 54 Central RR, and proceeding easterly along Penn Central RR to 2nd St, and 55 proceeding southerly along 2nd St to Rockdale Ave, and proceeding southerly along Rockdale Ave to Kings Hwy, and proceeding easterly along



Kings Hwy to Penn Central RR, and proceeding southerly along Penn Central RR to Main St, and proceeding easterly along Main St to Maple 2 Ave, and proceeding southerly along Maple Ave to Shea Pl, and proceeding easterly along Shea Pl to a point 50 feet west of intersection with Centre Ave, and proceeding southeasterly to intersection with Centre Ave 5 100 feet south of intersection of Centre Ave and Prospect St, and 6 proceeding northerly along Centre Ave to Prospect St, and proceeding 7 easterly along Prospect St to Church St, and proceeding northerly along Church St to Main St, and proceeding easterly along Main St to North Ave 9 southbound, and proceeding southerly along North Ave southbound to 10 Pelham Rd, and proceeding southerly along Pelham Rd to Church St, and 11 proceeding southerly along Church St to Titus Millpond stream, and proceeding northerly along said stream to Potters Ln extended, and 13 proceeding easterly along Potters Ln extended to Davenport Ave, and 14 proceeding northerly along Davenport Ave to Hudson Park Rd, and proceed-15 ing westerly along Hudson Park Rd to Pelham Rd, and proceeding northerly 16 along Pelham Rd to Echo Ave, and proceeding northerly along Echo Ave to 17 River St, and proceeding northerly along River St to Palmer Ave south-18 bound, and proceeding northerly along Palmer Ave southbound to Stephen-19 son Blvd, and proceeding northerly along Stephenson Blvd to Oak St, and 20 proceeding westerly along Oak St to Oak St extended, and proceeding 21 westerly along Oak St extended to Penn Central RR, and proceeding north-22 erly along Penn Central RR to Potter Ave, and proceeding northerly along 23 Potter Ave to I-95 southbound, and proceeding northerly along I-95 24 southbound to Portman Ave extended, and proceeding northerly along Port-25 man Ave extended to Portman Ave, and proceeding westerly along Portman 26 Ave to Portman Rd, and proceeding northerly along Portman Rd to 5th Ave, 27 and proceeding easterly along 5th Ave to the New Rochelle 28 city/Mamaroneck town line, and proceeding northerly along the New 29 Rochelle city/Mamaroneck town line to the Scarsdale town/New Rochelle 30 city line, and proceeding northerly along the Scarsdale town/New 31 Rochelle city line to the point of beginning; and in the city of White 32 Plains that portion bounded by a line described as follows: Beginning at 33 the point of intersection of the White Plains city/Greenburgh town line 34 and the eastbound I-287, and proceeding easterly along eastbound I-287 35 to Ferris Ave, and proceeding southerly along Ferris Ave to Westview 36 Ave, and proceeding easterly along Westview Ave to Rte. 22, and proceed-37 ing southerly along Rte. 22 to Crane Ave, and proceeding northerly along Crane Ave to Lenox Ave, and proceeding easterly along Lenox Ave to Lenox 39 Ave extended, and proceeding easterly along Lenox Ave extended to east-40 bound I-287, and proceeding northerly along eastbound I-287 to Grant 41 Ave, and proceeding easterly along Grant Ave to Central Westchester 42 Pkwy, and proceeding southerly along Central Westchester Pkwy to the 43 exit ramp from the westbound I-287, and proceeding southerly along said 44 ramp extended to the westbound I-287, and proceeding southeasterly along 45 I-287 to Bloomingdale Rd Ramp half way between I-287 exits 8W and 8E, 46 and proceeding westerly along said ramp to Bloomingdale Rd, and proceed-47 ing southerly along Bloomingdale Rd to Mamaroneck Ave, and proceeding 48 southerly along Mamaroneck Ave to Bryant Ave, and proceeding westerly 49 along Bryant Ave to S Lexington Ave, and proceeding northerly along S 50 Lexington Ave to Charlotte St, and proceeding westerly along Charlotte 51 St to Howard Ave, and proceeding southerly along Howard Ave to Byron 52 Ave, and proceeding easterly along Byron Ave to Ralph Ave, and proceed-53 ing southerly along Ralph Ave to Stratford Ave, and proceeding easterly 54 along Stratford Ave to Smith Ave, and proceeding southerly along Smith 55 Ave to Bolton Ave, and proceeding easterly along Bolton Ave to Old



A. 9525 S. 6696 231

Mamaroneck Rd, and proceeding southerly along Old Mamaroneck Rd to Gedney Way, and proceeding easterly along Gedney Way to southbound 2 Mamaroneck Ave, and proceeding southerly along southbound Mamaroneck Ave to westbound Meadow Way, and proceeding easterly along westbound Meadow 4 Way to Meadow Way, and proceeding southerly along Meadow Way to Sammis 5 Ln, and proceeding easterly along Sammis Ln to Maplemoor Ln, and 6 proceeding easterly along Maplemoor Ln to North St, and proceeding 7 southerly along North St to the Harrison town/White Plains city line, 8 and proceeding southerly along the Harrison town/White Plains city line 9 to the Scarsdale town/White Plains city line, and proceeding northerly 10 along the Scarsdale town/White Plains city line to the Greenburgh 11 town/White plains city line, and proceeding northerly along the Green-12 burgh town/White plains city line to the point of beginning; and in the 13 city of Yonkers that portion bounded by a line described as follows: Beginning at the point of intersection of Saw Mill River Rd and Ashbur-15 ton Ave, and proceeding northerly along Saw Mill River Rd to Homesite 16 Pkwy, and proceeding easterly along Homesite Pkwy to Homesite Pkwy 17 extended, and proceeding easterly along Homesite Pkwy extended to Woody~ 18 crest Ave, and proceeding northerly along Woodycrest Ave to Sutton Oval, 19 and proceeding easterly along Sutton Oval to Troy Ln, and proceeding 20 northerly along Troy Ln to Yorkshire Pl, and proceeding easterly along 21 Yorkshire Pl to Stratton St S, and proceeding easterly along Stratton St 22 S to Stratton St S ramp, and proceeding southerly along said ramp to Saw 23 Mill River Pkwy southbound, and proceeding northerly along Saw Mill 24 River Pkwy southbound to Palmer Rd, and proceeding easterly along Palmer 25 Rd to Halliday Ave, and proceeding northerly along Halliday Ave to 26 Ramsey Ave, and proceeding westerly along Ramsey Ave to Briggs Ave, and 27 proceeding northerly along Briggs Ave to Lockwood Ave, and proceeding 28 easterly along Lockwood Ave to Mile Square Rd, and proceeding northerly 29 along Mile Square Rd to Shelley Ave, and proceeding westerly along Shel-30 ley Ave to Rockne Rd, and proceeding northerly along Rockne Rd to Tucka-31 hoe Rd, and proceeding easterly along Tuckahoe Rd to I-87 southbound, 32 and proceeding northerly along I-87 southbound to the Greenburgh 33 town/Yonkers city line, and proceeding westerly along the Greenburgh 34 town/Yonkers city line to the New York State line, and proceeding southerly along the New York State line to the Westchester/Bronx county line, 36 and proceeding easterly along the Westchester/Bronx county line to I-87 37 southbound, and proceeding northerly along I-87 southbound to Highview 38 Ter, and proceeding westerly along Highview Ter to Central Park Ave 3.9 southbound, and proceeding northerly along Central Park Ave southbound 40 to Holly St, and proceeding westerly along Holly St to Orient St, and 41 proceeding northerly along Orient St to Teresa Ave, and proceeding 42 westerly along Teresa Ave to Kneeland Ave, and proceeding northerly 43 along Kneeland Ave to Frum Ave, and proceeding westerly along Frum Ave 44 to Teresa Ave, and proceeding westerly along Teresa Ave to County Park 45 Rd, and proceeding northerly, thence southerly along County Park Rd to 46 tennis courts walkway, and proceeding westerly along said walkway to Saw 47 Mill River Pkwy northbound, and proceeding northerly along Saw Mill 48 River Pkwy northbound to Yonkers Ave, and proceeding northerly along 49 Yonkers Ave to Ashburton Ave, and proceeding northerly along Ashburton 50 Ave to the point of beginning. 51 36. Thirty-sixth district. In the county of Bronx that portion bounded 52 by a line described as follows: Beginning at the point of intersection 53 54

of Paul Ave and W 205th St, and proceeding northerly along Paul Ave to W Mosholu Pkwy S, and proceeding southerly along W Mosholu Pkwy S to Jerome Ave, and proceeding northerly along Jerome Ave to W Mosholu Pkwy

55

56



A. 9525 232 S. 6696

N, and proceeding northerly along W Mosholu Pkwy N to W Gun Hill Rd, and proceeding easterly along W Gun Hill Rd to Jerome Ave, and proceeding northerly along Jerome Ave to Bainbridge Ave, and proceeding southerly 3 along Bainbridge Ave to E 211th St, and proceeding easterly along E 211th St to E 211th St extended, and proceeding easterly along E 211th 5 extended to Amtrak RR, and proceeding southerly along Amtrak RR to E 6 Gun Hill Rd, and proceeding easterly along E Gun Hill Rd to Bronx Blvd, 7 and proceeding northerly along Bronx Blvd to E 236th St, and proceeding 8 westerly along E 236th St to Bullard Ave, and proceeding northerly along 9 Bullard Ave to Nereid Ave, and proceeding westerly along Nereid Ave to 10 the Westchester/Bronx county line, and proceeding northerly, thence 11 easterly, thence southerly along the Westchester/Bronx county line to 12 Provost Ave, and proceeding southerly along Provost Ave to Conner St, 13 and proceeding southerly along Conner St to Hollers Ave, and proceeding 14 westerly along Hollers Ave to Rombouts Ave, and proceeding southerly 15 along Rombouts Ave to I-95 southbound, and proceeding westerly along 16 I-95 southbound to Co Op City Blvd, and proceeding easterly along Co Op 17 City Blvd to Baychester Ave, and proceeding easterly along Baychester 18 Ave to Tillotson Ave, and proceeding easterly along Tillotson Ave to Merritt Ave, and proceeding southerly along Merritt Ave to Givan Ave, 20 and proceeding westerly along Givan Ave to Rombouts Ave, and proceeding 21 southerly along Rombouts Ave to Co Op City Blvd, and proceeding easterly 22 along Co Op City Blvd to Bartow Ave, and proceeding easterly along 23 Bartow Ave to Hutchinson River Pkwy southbound, and proceeding northerly 24 along Hutchison River Pkwy southbound to western Hutchison River shore-25 line, and proceeding easterly along said shoreline to Amtrak RR, and 26 proceeding northerly along Amtrak RR to Hutchison River centerline, and 27 proceeding easterly along Hutchison River centerline to Shore Rd, and 28 proceeding southerly along Shore Rd to Bronx and Pelham Pkwy, and 29 proceeding westerly along Bronx and Pelham Pkwy to I-95, and proceeding 30 northerly along I-95 to E Gun Hill Rd, and proceeding westerly along E 31 Gun Hill Rd to Arnow Ave, and proceeding westerly along Arnow Ave to 32 Woodhull Ave, and proceeding southerly along Woodhull Ave to Schorr Pl, 33 and proceeding westerly along Schorr Pl to Eastchester Rd, and proceed-34 ing southerly along Eastchester Rd to Allerton Ave, and proceeding 35 westerly along Allerton Ave to S Southern Blvd, and proceeding westerly 36 along S Southern Blvd to Dr Theodore Kazimiroff Blvd, and proceeding 37 westerly along Dr Theodore Kazimiroff Blvd to Mosholu Pkwy, and proceeding westerly along Mosholu Pkwy to Webster Ave, and proceeding westerly 39 along Webster Ave to E 201st St, and proceeding northerly along E 201st 40 St to Grand Concourse, and proceeding northerly along Grand Concourse to 41 E 204th St, and proceeding westerly along E 204th St to Jerome Ave, and 42 proceeding northerly along Jerome Ave to W 205th St, and proceeding 43 westerly along W 205th St to the point of beginning; and in the county 44 of Westchester that portion of the city of Mount Vernon bounded and 45 described as follows: Beginning at the point of intersection of the 46 Bronx/Westchester county line and the Pelham town/Mount Vernon city 47 line, and proceeding northerly along the Pelham town/Mount Vernon city 48 line to Cross County Pkwy southbound ramp, and proceeding westerly along 49 said ramp to Cross County Pkwy northbound, and proceeding westerly along 50 Cross County Pkwy northbound to the Yonkers/Mount Vernon city line, and 51 proceeding southerly along the Yonkers/Mount Vernon city line to 52 Bronx/Westchester county line, and proceeding easterly along 53 Bronx/Westchester county line to the point of beginning. 54 37. Thirty-seventh district. In the county of Westchester the city of 55 Rye, the towns of Bedford, Eastchester, Harrison, Mamaroneck, North



56

Castle, Rye; and in the city of New Rochelle that portion bounded by a 1 line described as follows: Beginning at the point of intersection of the 2 Scarsdale town/New Rochelle city line and Quaker Ridge Rd, and proceed-3 ing westerly along Quaker Ridge Rd to Pinebrook Blvd, and proceeding northerly along Pinebrook Blvd to Brookwood Rd, and proceeding northerly along Brookwood Rd to Hutchinson River Pkwy southbound, and proceeding westerly along Hutchinson River Pkwy southbound to Hanson Ln, and 7 proceeding southerly along Hanson Ln to Victory Blvd, and proceeding southerly along Victory Blvd to Broadfield Rd, and proceeding easterly 9 along Broadfield Rd to Victory Blvd northbound, and proceeding southerly 10 along Victory Blvd northbound to Mildred Pkwy, and proceeding westerly 11 along Mildred Pkwy to Van Meter Fenway, and proceeding southerly along 12 Van Meter Fenway to Van Meter Fens, and proceeding southerly along Van 13 Meter Fens to Quaker Ridge Rd, and proceeding westerly along Quaker 14 Ridge Rd to North Ave, and proceeding northerly along North Ave to North 15 Ave southbound, and proceeding northerly along North Ave southbound to 16 Rd eastbound, and proceeding westerly along Mill Rd eastbound to 17 the Eastchester town/New Rochelle city line, and proceeding northerly 18 along the Eastchester town/New Rochelle city line, to the Scarsdale 19 town/New Rochelle city line, and proceeding northerly, thence southerly 20 along the Scarsdale town/New Rochelle city line to the point of begin-21 22 ning; as well as that portion of the city of New Rochelle bounded by a line described as follows: Beginning at the point of intersection of the 23 Eastchester town/New Rochelle city line to Hutchinson River Pkwy south-24 bound, and proceeding easterly along Hutchinson River Pkwy southbound to 25 Webster Ave, and proceeding easterly along Webster Ave to Upland Rd 26 extended, and proceeding easterly along Upland Rd extended to Hutchinson 27 River Pkwy northbound ramp, and proceeding southerly along said ramp to 28 Webster Ave, and proceeding southerly along Webster Ave to Bon Air Ave, 29 and proceeding easterly along Bon Air Ave to North Ave, and proceeding 30 31 southerly along North Ave to Barberry Ln, and proceeding easterly along Barberry Ln to Barberry Ln extended, and proceeding easterly along 32 Barberry Ln extended to intersection of Croft Ter and Overlook Rd, and 33 proceeding · southerly along Croft Ter to Lyncroft Rd, and proceeding southerly along Lyncroft Rd to Hillside Cres extended, and proceeding 35 easterly along Hillside Cres extended to Hillside Cres, and proceeding 36 northerly along Hillside Cres to Pinebrook Blvd southbound, and proceed-37 38 ing southerly along Pinebrook Blvd southbound to Pinebrook Rd, and proceeding southerly along Pinebrook Rd to 5th Ave, and proceeding 39 westerly along 5th Ave to North Ave, and proceeding northerly along 40 41 North Ave to Mayflower Ave, and proceeding westerly along Mayflower Ave 42 to Webster Ave, and proceeding southerly along Webster Ave to Coligni Ave, and proceeding westerly along Coligni Ave to Bergholz Dr, and 43 44 proceeding southerly along Bergholz Dr to Lakeside Dr, and proceeding westerly along Lakeside Dr to Glenwood Ave, and proceeding southerly 45 46 along Glenwood Ave to Lincoln Ave, and proceeding easterly along Lincoln Ave to Wood Pl, and proceeding southerly along Wood Pl to French Ridge, 47 and proceeding easterly along French Ridge to Webster Ave, and proceed-48 ing southerly along Webster Ave to Lockwood Ave, and proceeding westerly 49 along Lockwood Ave to 4th St, and proceeding southerly along 4th St to 50 51 Washington Ave, and proceeding easterly along Washington Ave to 3rd St, and proceeding southerly along 3rd St to 3rd St extended, and proceeding 52 53 southerly along 3rd St extended to Penn Central RR, and proceeding east-54 erly along Penn Central RR to 2nd St, and proceeding southerly along 2nd 55 St to Rockdale Ave, and proceeding southerly along Rockdale Ave to Kings Hwy, and proceeding easterly along Kings Hwy to Penn Central RR, and



A. 9525

proceeding southerly along Penn Central RR to Main St, and proceeding 1 easterly along Main St to Maple Ave, and proceeding southerly along 2 Maple Ave to Shea Pl, and proceeding easterly along Shea Pl to a point 3 50 feet west of intersection with Centre Ave, and proceeding southeast-4 erly to intersection with Centre Ave 100 feet south of intersection of Centre Ave and Prospect St, and proceeding northerly along Centre Ave to Prospect St, and proceeding easterly along Prospect St to Church St, and 7 proceeding northerly along Church St to Main St, and proceeding easterly 8 along Main St to North Ave southbound, and proceeding southerly along 9 North Ave southbound to Pelham Rd, and proceeding southerly along Pelham 10 Rd to Church St, and proceeding southerly along Church St to Titus Mill-11 pond stream, and proceeding northerly along said stream to Potters Ln 12 extended, and proceeding easterly along Potters Ln'extended to Davenport 13 Ave, and proceeding northerly along Davenport Ave to Hudson Park Rd, and 14 proceeding westerly along Hudson Park Rd to Pelham Rd, and proceeding 15 northerly along Pelham Rd to Echo Ave, and proceeding northerly along 16 Echo Ave to River St, and proceeding northerly along River St to Palmer 17 Ave southbound, and proceeding northerly along Palmer Ave southbound to 18 Stephenson Blvd, and proceeding northerly along Stephenson Blvd to Oak 19 St, and proceeding westerly along Oak St to Oak St extended, and 20 proceeding westerly along Oak St extended to Penn Central RR, and 21 proceeding northerly along Penn Central RR to Potter Ave, and proceeding 22 northerly along Potter Ave to I-95 southbound, and proceeding northerly 23 along I-95 southbound to Portman Ave extended, and proceeding northerly 24 along Portman Ave extended to Portman Ave, and proceeding westerly along 25 Portman Ave to Portman Rd, and proceeding northerly along Portman Rd to 26 5th Ave, and proceeding easterly along 5th Ave to the New Rochelle 27 city/Mamaroneck town line, and proceeding southerly along the New 28 Rochelle city/Mamaroneck town line to the Nassau/Westchester county 29 line, and proceeding southwesterly along the Nassau/Westchester county 30 line to the Bronx/Westchester county line, and proceeding westerly along 31 the Bronx/Westchester county line to the Pelham town/New Rochelle city 32 line, and proceeding northerly along the Pelham town/New Rochelle city 33 line to -Mount Vernon/New Rochelle city line, and proceeding northerly 34 along Mount Vernon/New Rochelle city line to Eastchester town/New 35 Rochelle city line, and proceeding northerly along Eastchester town/New 36 Rochelle city line to the point of beginning; and in the city of White 37 Plains that portion bounded by a line described as follows: Beginning at 38 the point of intersection of the White Plains city/Greenburgh town line and the eastbound I-287, and proceeding easterly along eastbound I-287 40 to Ferris Ave, and proceeding southerly along Ferris Ave to Westview 41 Ave, and proceeding easterly along Westview Ave to Rte. 22, and proceed-42 ing southerly along Rte. 22 to Crane Ave, and proceeding northerly along 43 Crane Ave to Lenox Ave, and proceeding easterly along Lenox Ave to Lenox 44 Ave extended, and proceeding easterly along Lenox Ave extended to east-45 bound I-287, and proceeding northerly along eastbound I-287 to Grant 46 Ave, and proceeding easterly along Grant Ave to Central Westchester 47 Pkwy, and proceeding southerly along Central Westchester Pkwy to the 48 exit ramp from the westbound I-287, and proceeding southerly along said 49 ramp extended to the westbound I-287, and proceeding southeasterly along I-287 to Bloomingdale Rd Ramp half way between I-287 exits 8W and 8E, 51 and proceeding westerly along said ramp to Bloomingdale Rd, and proceed-52 ing southerly along Bloomingdale Rd to Mamaroneck Ave, and proceeding 53 southerly along Mamaroneck Ave to Bryant Ave, and proceeding westerly 54 along Bryant Ave to S Lexington Ave, and proceeding northerly along S Lexington Ave to Charlotte St, and proceeding westerly along Charlotte



St to Howard Ave, and proceeding southerly along Howard Ave to Byron 1 2 Ave, and proceeding easterly along Byron Ave to Ralph Ave, and proceeding southerly along Ralph Ave to Stratford Ave, and proceeding easterly 3 along Stratford Ave to Smith Ave, and proceeding southerly along Smith 4 Ave to Bolton Ave, and proceeding easterly along Bolton Ave to Old 5 6 Mamaroneck Rd, and proceeding southerly along Old Mamaroneck Rd to Gedney Way, and proceeding easterly along Gedney Way to southbound 7 8 Mamaroneck Ave, and proceeding southerly along southbound Mamaroneck Ave to westbound Meadow Way, and proceeding easterly along westbound Meadow 9 Way to Meadow Way, and proceeding southerly along Meadow Way to Sammis 10 Ln, and proceeding easterly along Sammis Ln to Maplemoor Ln, and 11 12 proceeding easterly along Maplemoor Ln to North St, and proceeding southerly along North St to the Harrison town /White Plains city line, 13 and proceeding northerly along the Harrison town /White Plains city line 14 to the North Castle town/White Plains city line, and proceeding wester-15 16 ly, thence northerly, thence westerly, thence southerly, thence westerly 17 along the North Castle town/White Plains city line to the Greenburgh town/White Plains city line, and proceeding southerly along the Green-18 burgh town/White Plains city line to the point of beginning; and in the 19 city of Yonkers that portion bounded by a line described as follows: 20 21 Beginning at the point of intersection of Saw Mill River Rd and Ashbur-22 ton Ave, and proceeding northerly along Saw Mill River Rd to Homesite Pkwy, and proceeding easterly along Homesite Pkwy to Homesite Pkwy 23 extended, and proceeding easterly along Homesite Pkwy extended to Woody-24 crest Ave, and proceeding northerly along Woodycrest Ave to Sutton Oval, 25 and proceeding easterly along Sutton Oval to Troy Ln, and proceeding 26 northerly along Troy Ln to Yorkshire Pl, and proceeding easterly along 27 28 Yorkshire Pl to Stratton St S, and proceeding easterly along Stratton St 29 S to Stratton St S ramp, and proceeding southerly along said ramp to Saw 30 Mill River Pkwy southbound, and proceeding northerly along Saw Mill River Pkwy southbound to Palmer Rd, and proceeding easterly along Palmer 31 32 Rd to Halliday Ave, and proceeding northerly along Halliday Ave to 33 Ramsey Ave, and proceeding westerly along Ramsey Ave to Briggs Ave, and proceeding - northerly along Briggs Ave to Lockwood Ave, and proceeding 34 easterly along Lockwood Ave to Mile Square Rd, and proceeding northerly along Mile Square Rd to Shelley Ave, and proceeding westerly along Shel-36 37 ley Ave to Rockne Rd, and proceeding northerly along Rockne Rd to Tuckahoe Rd, and proceeding easterly along Tuckahoe Rd to I-87 southbound, 38 and proceeding northerly along I-87 southbound to the Greenburgh 39 40 town/Yonkers city line, and proceeding easterly along the Greenburgh 41 town/Yonkers city line to the Yonkers city/Eastchester town line, and 42 proceeding southerly along the Yonkers city/Eastchester town line to the 43 Yonkers/Mount Vernon city line, and proceeding southerly along the 44 Yonkers/Mount Vernon city line to the Westchester/Bronx county line, and 45 proceeding southerly, thence westerly along the Westchester/Bronx county 46 line to I-87 southbound, and proceeding northerly along I-87 southbound to Highview Ter, and proceeding westerly along Highview Ter to Central 47 48 Park Ave southbound, and proceeding northerly along Central Park Ave 49 southbound to Holly St, and proceeding westerly along Holly St to Orient 50 St, and proceeding northerly along Orient St to Teresa Ave, and proceed-51 ing westerly along Teresa Ave to Kneeland Ave, and proceeding northerly 52 along Kneeland Ave to Frum Ave, and proceeding westerly along Frum Ave 53 to Teresa Ave, and proceeding westerly along Teresa Ave to County Park 54 Rd, and proceeding northerly, thence southerly along County Park Rd to tennis courts walkway, and proceeding westerly along said walkway to Saw 55 Mill River Pkwy northbound, and proceeding northerly along Saw Mill 56



River Pkwy northbound to Yonkers Ave, and proceeding northerly along Yonkers Ave to Ashburton Ave, and proceeding northerly along Ashburton 2 Ave to the point of beginning. 3

38. Thirty-eighth district. In the county of Rockland the towns of Clarkstown, Orangetown, Ramapo; and in the county of Westchester the

236

town of Ossining. 6

4

5

7

8

9

10

11

12

13

14

15

16

17

18

19

20

22

23

24

25

26

27

28

29

30

31

32

33

34

35

37

38

39

40

41

42

43

44

45

46

47

48

49

50

51

52

53

54

55

39. Thirty-ninth district. In the county of Orange the city of Newburgh, the towns of Blooming Grove, Chester, Cornwall, Crawford, Highlands, Monroe, Montgomery, New Windsor, Newburgh, Woodbury; and in the county of Rockland the towns of Haverstraw, Stony Point; and in the county of Ulster the towns of Marlborough, Plattekill.

40. Fortieth district. In the county of Dutchess the towns of Beekman, Pawling; and in the county of Putnam the towns of Carmel, Patterson, Southeast; and in the county of Westchester the city of Peekskill, the towns of Cortlandt, Lewisboro, Mount Kisco, Mount Pleasant, New Castle,

North Salem, Pound Ridge, Somers, Yorktown.

41. Forty-first district. In the county of Dutchess the cities of Beacon, Poughkeepsie, the towns of Amenia, Clinton, Dover, East Fishkill, Fishkill, Hyde Park, La Grange, Milan, North East, Pine Plains, Pleasant Valley, Poughkeepsie, Red Hook, Rhinebeck, Stanford, Union Vale, Wappinger, Washington; and in the county of Putnam the towns of Kent, Philipstown, Putnam Valley.

42. Forty-second district. The county of Sullivan; and in the county of Delaware the towns of Colchester, Deposit, Hamden, Hancock, Masonville, Tompkins, Walton; and in the county of Orange the cities of Middletown, Port Jervis, the towns of Deerpark, Goshen, Greenville, Hamptonburgh, Minisink, Mount Hope, Tuxedo, Wallkill, Warwick, Wawayanda; and in the county of Ulster the towns of Denning, Gardiner, New Paltz, Rosendale, Shawangunk, Wawarsing.

43. Forty-third district. The county of Columbia, in the county of Rensselaer the towns of Berlin, Brunswick, East Greenbush, Grafton, Hoosick, Nassau, North Greenbush, Petersburgh, Pittstown, Poestenkill, Sand Lake, Schaghticoke, Schodack, Stephentown, that part of the city of Troy bounded by a line described as follows: Beginning at the point of intersection of Hudson River shoreline and 102nd St extended, and proceeding northerly along Hudson River shoreline to 112th St extended, and proceeding westerly along 112th St extended to the Albany/Rensselaer county line, and proceeding northerly along the Albany/Rensselaer county line to the Saratoga/Rensselaer county line, and proceeding northerly along the Saratoga/Rensselaer county line to the Schaghticoke town/Troy city line, and proceeding easterly along the Schaghticoke town/Troy city line to the Brunswick town/Troy city line, and proceeding southerly along the Brunswick town/Troy city line to Frear Park Rd, and proceeding westerly along Frear Park Rd to Oakwood Ave, and proceeding northerly along Oakwood Ave to unnamed fence, and proceeding westerly along unnamed fence to unnamed Vehicular trail, and proceeding northerly along unnamed Vehicular trail to 103rd St, and proceeding westerly along 103rd St to Pat's Aly, and proceeding northerly along Pat's Aly to 104th St, and proceeding westerly along 104th St to Knickerbacker Ln, and proceeding northerly along Knickerbacker Ln to 105th St, and proceeding westerly along 105th St to 6th Ave, and proceeding northerly along 6th Ave to 106th St, and proceeding westerly along 106th St to 6th Ave, and proceeding northerly along 6th Ave to 107th St, and proceeding westerly along 107th St to 4th Ave, and proceeding southerly along 4th Ave to 106th St, and proceeding westerly along 106th St to 3rd Ave, and



proceeding southerly along 3rd Ave to 2nd Ave, and proceeding southerly

A. 9525

along 2nd Ave to 102nd St extended, and proceeding westerly along 102nd St extended to the point of beginning; and in the county of Saratoga the city of Mechanicville, the towns of Greenfield, Halfmoon, Moreau, 3 Northumberland, Saratoga, Stillwater, Waterford, Wilton, that part of 4 the city of Saratoga Springs bounded by a line described as follows: 5 Beginning at the point of intersection of Trottingham Rd and the Milton 6 town/Saratoga Springs city line, and proceeding easterly along Trotting-7 ham Rd to Wagon Wheel Trl, and proceeding southerly along Wagon Wheel 8 Trl to Wampum Dr, and proceeding easterly along Wampum Dr to Karista 9 Spring Dr, and proceeding southerly along Karista Spring Dr to Fern Dr, 10 and proceeding easterly along Fern Dr to Hathorn Blvd, and proceeding 11 northerly along Hathorn Blvd to Geyser Rd, and proceeding easterly along 12 Geyser Rd to Delaware and Hudson Rlwy, and proceeding northerly along 13 Delaware and Hudson Rlwy to Washington St, and proceeding easterly along 14 Washington St to Outlook Ave, and proceeding northerly along Outlook Ave 15 to Church St, and proceeding westerly along Church St to State Hwy 9n, 16 and proceeding westerly along State Hwy 9n to Church St, and proceeding 17 westerly along Church St to Putnam Brk/Slade Crk, and proceeding south-1.8 erly along Putnam Brk/Slade Crk to Slade Crk, and proceeding westerly 19 along Slade Crk to Brook Rd, and proceeding northerly along Brook Rd to 20 Church St, and proceeding westerly along Church St to the Greenfield 21 town/Saratoga Springs city line, and proceeding easterly along the 22 Greenfield town/Saratoga Springs city line to the Wilton town/Saratoga 23 Springs city line, and proceeding easterly along the Wilton 24 town/Saratoga Springs city line to the Saratoga town/Saratoga Springs 25 city line, and proceeding southerly along the Saratoga town/Saratoga 26 Springs city line to the Malta town/Saratoga Springs city line, and 27 proceeding westerly along the Malta town/Saratoga Springs city line to 28 the Milton town/Saratoga Springs city line, and proceeding northerly 29 along the Milton town/Saratoga Springs city line to the point of begin-30 ning; and in the county of Washington the towns of Cambridge, Easton. 31 44. Forty-fourth district. In the county of Albany the cities of Alba-32 ny, Cohoes, Watervliet, the towns of Bethlehem, Colonie, Green Island. 33 In the county of Rensselaer the city of Rensselaer, that part of the 34 city of Troy bounded by a line described as follows: Beginning at the point of intersection of the Albany/Rensselaer county line and the North 36 Greenbush/Troy town/city line, and proceeding northerly along the 37 38 Albany/Rensselaer county line to 112th St extended, and proceeding easterly along 112th St extended to Hudson River shoreline, and proceeding 39 southerly along Hudson River shoreline to 102nd St extended, and 40 proceeding easterly along 102nd St extended to 2nd Ave, and proceeding 41 northerly along 2nd Ave to 3rd Ave, and proceeding northerly along 3rd 42 Ave to 106th St, and proceeding easterly along 106th St to 4th Ave, and 43 proceeding northerly along 4th Ave to 107th St, and proceeding easterly 44 along 107th St to 6th Ave, and proceeding southerly along 6th Ave to 45 106th St, and proceeding easterly along 106th St to 6th Ave, and 46 proceeding southerly along 6th Ave to 105th St, and proceeding easterly 47 along 105th St to Knickerbacker Ln, and proceeding southerly along 48 Knickerbacker Ln to 104th St, and proceeding easterly along 104th St to 49 Pat's Aly, and proceeding southerly along Pat's Aly to 103rd St, and 50 proceeding easterly along 103rd St to unnamed Vehicular trail, and 51 proceeding southerly along unnamed Vehicular trail to unnamed fence, and 52 proceeding easterly along unnamed fence to Oakwood Ave, and proceeding 53 southerly along Oakwood Ave to Frear Park Rd, and proceeding easterly 54 along Frear Park Rd to the Brunswick/Troy town/city line, and proceeding 55 southerly along the Brunswick/Troy town/city line to the North 56



Greenbush/Troy town/city line, and proceeding westerly along the North Greenbush/Troy town/city line to the point of beginning.

- 45. Forty-fifth district. The counties of Clinton, Essex, Franklin, Warren; and in the county of St. Lawrence the towns of Clare, Colton, Hopkinton, Lawrence, Parishville, Piercefield; and in the county of Washington the towns of Argyle, Dresden, Fort Ann, Fort Edward, Granville, Greenwich, Hampton, Hartford, Hebron, Jackson, Kingsbury, Putnam, Salem, White Creek, Whitehall.
- 46. Forty-sixth district. The counties of Greene, Montgomery; and in the county of Albany the towns of Berne, Coeymans, Guilderland, Knox, New Scotland, Rensselaerville, Westerlo; and in the county of Schenectady the towns of Duanesburg, Princetown, Rotterdam, that part of the city of Schenectady bounded by a line described as follows: Beginning at the point of intersection of the Rotterdam town/Schenectady city line and Thew St, and proceeding northerly along the Rotterdam town/Schenectady city line to I-890, and proceeding easterly along I-890 to Edison Ave, and proceeding westerly along Edison Ave to Penn Central RR, and proceeding southerly along Penn Central RR to Delaware and Hudson Rlwy, and proceeding westerly along Delaware and Hudson Rlwy to 4th St extended, and proceeding southerly along 4th St extended to 4th St, and proceeding southerly along 4th St to Campbell Ave, and proceeding westerly along Campbell Ave to Cherry St, and proceeding southerly along Cherry St to Turner Ave, and proceeding westerly along Turner Ave to Perry St, and proceeding southerly along Perry St to Broadway, and proceeding easterly along Broadway to Harrison Ave, and proceeding southerly along Harrison Ave to Morton St, and proceeding westerly along Morton St to Cleveland Ave, and proceeding southerly along Cleveland Ave to Hendricks St, and proceeding easterly along Hendricks St to Harrison Ave, and proceeding southerly along Harrison Ave to Neil St, and proceeding easterly along Neil St to Thew St, and proceeding southerly along Thew St to the point of beginning; and in the county of Ulster the city of Kingston, the towns of Esopus, Hurley, Kingston, Lloyd, Marbletown, Saugerties, Ulster, Woodstock.
  - 47. Forty-seventh district. The county of Lewis; and in the county of Oneida the cities of Rome, Sherrill, Utica, the towns of Annsville, Ava, Boonville, Bridgewater, Camden, Deerfield, Florence, Floyd, Forestport, Lee, Marcy, Marshall, New Hartford, Paris, Remsen, Sangerfield, Steuben, Trenton, Vernon, Verona, Vienna, Western, Westmoreland, Whitestown; and in the county of St. Lawrence the towns of Brasher, Clifton, Fine, Massena, Norfolk, Pierrepont, Pitcairn, Potsdam, Russell, Stockholm.
- 48. Forty-eighth district. The counties of Jefferson, Oswego; and in the county of St. Lawrence the city of Ogdensburg, the towns of Canton, De Kalb, De Peyster, Edwards, Fowler, Gouverneur, Hammond, Hermon, Lisbon, Louisville, Macomb, Madrid, Morristown, Oswegatchie, Rossie, Waddington.
- 49. Forty-ninth district. The counties of Fulton, Hamilton; and in the county of Herkimer the towns of Fairfield, Manheim, Ohio, Russia, Salisbury, Webb; and in the county of Saratoga the towns of Ballston, Charlton, Clifton Park, Corinth, Day, Edinburg, Galway, Hadley, Malta, Milton, Providence, that part of the city of Saratoga Springs bounded by a line described as follows: Beginning at the point of intersection of the Greenfield town/Saratoga Springs city line and the Milton town/Saratoga Springs city line, and proceeding easterly along the Greenfield town/Saratoga Springs city line to Church St, and proceeding easterly along Church St to Brook Rd, and proceeding southerly along Brook Rd to Slade Crk, and proceeding southerly along Slade Crk to



Putnam Brk/Slade Crk, and proceeding easterly along Putnam Brk/Slade Crk to Church St, and proceeding easterly along Church St to State Hwy 9n, and proceeding easterly along State Hwy 9n to Church St, and proceeding 3 easterly along Church St to Outlook Ave, and proceeding southerly along Outlook Ave to Washington St, and proceeding westerly along Washington 5 6 to Delaware and Hudson Rlwy, and proceeding southerly along Delaware and Hudson Rlwy to Geyser Rd, and proceeding westerly along Geyser Rd to 7 Hathorn Blvd, and proceeding southerly along Hathorn Blvd to Fern Dr, 8 and proceeding westerly along Fern Dr to Karista Spring Dr, and proceed-9 10 ing northerly along Karista Spring Dr to Wampum Dr, and proceeding westerly along Wampum Dr to Wagon Wheel Trl, and proceeding northerly 11 along Wagon Wheel Trl to Trottingham Rd, and proceeding westerly along 12 Trottingham Rd to the Milton town/Saratoga Springs city line, and 13 proceeding northerly along the Milton town/Saratoga Springs city line to 14 15 the point of beginning; and in the county of Schenectady the towns of Glenville, Niskayuna, that part of the city of Schenectady bounded by a 16 line described as follows: Beginning at the point of intersection of 17 Turner Ave and Perry St, and proceeding easterly along Turner Ave to 18 Cherry St, and proceeding northerly along Cherry St to Campbell Ave, and 19 proceeding easterly along Campbell Ave to 4th St, and proceeding north-20 21 erly along 4th St to 4th St extended, and proceeding northerly along 4th St extended to Delaware and Hudson Rlwy, and proceeding easterly along 22 Delaware and Hudson Rlwy to Penn Central RR, and proceeding northerly 23 along Penn Central RR to Edison Ave, and proceeding easterly along 24 Edison Ave to I-890, and proceeding northerly along I-890 to the Rotter-25 dam town/Schenectady city line, and proceeding easterly along the 26 Rotterdam town/Schenectady city line to the Glenville town/Schenectady 27 city line, and proceeding easterly along the Glenville town/Schenectady 28 city line to the Niskayuna town/Schenectady city line, and proceeding 29 southerly along the Niskayuna town/Schenectady city line to the 30 Albany/Schenectady county line, and proceeding westerly along the 31 32 Albany/Schenectady county line to the Rotterdam town/Schenectady city line, and proceeding northerly along the Rotterdam town/Schenectady city 33 34 line to Thew St, and proceeding northerly along Thew St to Neil St, and proceeding westerly along Neil St to Harrison Ave, and proceeding 35 36 westerly along Harrison Ave to Hendricks St, and proceeding westerly along Hendricks St to Cleveland Ave, and proceeding northerly along 37 Cleveland Ave to Morton St, and proceeding easterly along Morton St to 38 Harrison Ave, and proceeding northerly along Harrison Ave to Broadway, 39 and proceeding westerly along Broadway to Perry St, and proceeding 40 41 northerly along Perry St to the point of beginning. 42

50. Fiftieth district. In the county of Cayuga the towns of Brutus, Cato, Ira, Sennett, that part of the city of Auburn bounded by a line described as follows: Beginning at the point of intersection of the Aurelius town/Auburn city line and W Genesee Street Rd, and proceeding northerly along the Aurelius town/Auburn city line to Canoga St, and proceeding easterly along Canoga St to the eastern shoreline of Owasco Outlet, and proceeding southerly along said shoreline to Wadsworth St extended, and proceeding easterly along Wadsworth St extended to Wadsworth St, and proceeding easterly along Wadsworth St to Canoga St, and proceeding northerly along Canoga St to Frazee St, and proceeding easterly along Frazee St to N Division Street Rd, and proceeding northerly along Cottage St to State St, and proceeding northerly along Cottage St to State St, and proceeding northerly along Olympia Ave to Olympia Ave, and proceeding westerly, thence northerly along Olympia Ave to

43

44 45

46

47 48

49

50

51 52

53

54 55

56



A. 9525

S. 6696

extended to the intersection with the Throop town/Auburn city line, and proceeding generally easterly along the Throop town/Auburn city line to the Sennett town/Auburn city line, and proceeding easterly, thence 3 southerly along the Sennett town/Auburn city line to the Owasco town/Auburn city line, and proceeding westerly along the Owasco 5 town/Auburn city line to S Seward Ave, and proceeding northerly along S 6 Seward Ave to Walnut St, and proceeding easterly along Walnut St to S 7 Hoopes Ave, and proceeding northerly along S Hoopes Ave to N Hoopes Ave, 8 and proceeding northerly along N Hoopes Ave to E Genesee St westbound, 9 and proceeding westerly along E Genesee St westbound to Gaylord St, and 10 proceeding southerly along Gaylord St to Walnut St, and proceeding 11 westerly along Walnut St to Owasco St, and proceeding northerly along 12 Owasco St to Miller St, and proceeding southerly along Miller St to 13 intersection with Lizette St, and proceeding southwesterly across Owasco 14 Outlet to intersection with Osborne St, and proceeding westerly along 15 Osborne St to Logan St, and proceeding westerly along Logan St to Steel 16 St, and proceeding southerly along Steel St to Elizabeth St, and 17 proceeding easterly along Elizabeth St to Mary St, and proceeding south-18 erly along Mary St to Hamilton Ave, and proceeding easterly along Hamil-19 ton Ave to Mattie St, and proceeding southerly along Mattie St to Kear-20 ney Ave, and proceeding southerly along Kearney Ave to Metcalf Dr, and 21 proceeding westerly along Metcalf Dr to South St, and proceeding north-22 erly along South St to Chapman Ave, and proceeding westerly along Chap-23 man Ave to Bailey St extended, and proceeding northerly along Bailey St 24 extended to Bailey St, and proceeding northerly along Bailey St to Fitch 25 Ave, and proceeding westerly along Fitch Ave to Parker St, and proceed-26 ing northerly along Parker St to Genesee St, and proceeding westerly 27 along Genesee St to W Genesee Street Rd, and proceeding westerly along W 28 Genesee Street Rd to the point of beginning; and in the county of Onon-29 daga the towns of Camillus, Clay, De Witt, Elbridge, Geddes, Lysander, 30 Manlius, Marcellus, Onondaga, Otisco, Skaneateles, Spafford, Van Buren, 31 Onondaga Nation Reservation, that part of the city of Syracuse bounded 32 by a line described as follows: Beginning at the point of intersection 33 of the Geddes town/Syracuse city line and Conrail RR, and proceeding 34 easterly along the Geddes town/Syracuse city line to the Salina 35 town/Syracuse city line, and proceeding easterly along the Salina 36 town/Syracuse city line to Conrail RR, and proceeding southerly along 37 Conrail RR to Tex Simone Dr, and proceeding easterly along Tex Simone Dr 38 to Hiawatha Blvd E, and proceeding southerly along Hiawatha Blvd E to 39 Carbon St, and proceeding easterly along Carbon St to Turtle St, and 40 proceeding southerly along Turtle St to Park St, and proceeding easterly 41 along Park St to Court St, and proceeding northerly along Court St to 42 Carbon St, and proceeding easterly along Carbon St to Danforth St, and 43 proceeding northerly along Danforth St to 1st North St, and proceeding 44 easterly along 1st North St to Pond St, and proceeding northerly along 45 Pond St to Warham St, and proceeding easterly along Warham St to Butter-46 nut St, and proceeding northerly along Butternut St to Grant Blvd, and 47 proceeding easterly along Grant Blvd to Butternut St, and proceeding 48 northerly along Butternut St to Hillside St, and proceeding northerly 49 along Hillside St to Huntley St, and proceeding easterly along Huntley 50 St to Wadsworth St, and proceeding northerly along Wadsworth St to Hill-51 side St, and proceeding northerly along Hillside St to Harding St, and proceeding easterly along Harding St to Huntley St, and proceeding east-53 erly, along Huntley St to Darlington Rd, and proceeding southerly along Darlington Rd to Bender St, and proceeding easterly along Bender St to 55 Kenwick Dr, and proceeding northerly along Kenwick Dr to Rivoli Ave, and



proceeding easterly along Rivoli Ave to Wainright Ave, and proceeding 1 southerly along Wainright Ave to Bronx Ave, and proceeding westerly along Bronx Ave to Pleasantview Ave, and proceeding southerly along 3 Pleasantview Ave to Grant Blvd, and proceeding easterly along Grant Blvd 4 to Wheaton Rd, and proceeding southerly along Wheaton Rd to Gray Ave, 5 and proceeding easterly along Gray Ave to Teall Ave, and proceeding southerly along Teall Ave to James St, and proceeding westerly along 7 James St to N State St northbound, and proceeding southerly along N 8 9 State St northbound to I-690 eastbound, and proceeding westerly along I-690 eastbound to N State St southbound, and proceeding southerly along 10 N State St southbound to N State St, and proceeding southerly along N 11 State St to Erie Blvd E, and proceeding westerly along Erie Blvd E to 12 13 Montgomery St, and proceeding southerly along Montgomery St to E Genesee St, and proceeding westerly along E Genesee St to S Warren St, and 14 proceeding southerly along S Warren St to E Fayette St, and proceeding 15 westerly along E Fayette St to W Fayette St, and proceeding westerly 16 along W Fayette St to S West St southbound, and proceeding northerly 17 along S West St southbound to N West St southbound, and proceeding 18. northerly along N West St southbound to W Genesee St, and proceeding 19 easterly along W Genesee St to intersection of N West St northbound and 20 I-690 westbound ramp, and proceeding northerly along said ramp to I-690 21 eastbound, and proceeding westerly along I-690 eastbound to Van Rensse-22 laer St, and proceeding southerly along Van Rensselaer St to W Belden 23 Ave, and proceeding westerly along W Belden Ave to Sand St, and proceed-24 ing northerly along Sand St to Edison St, and proceeding westerly along 25 Edison St to N Geddes St, and proceeding northerly along N Geddes St to 26 Edison St, and proceeding westerly along Edison St to Liberty St, and 27 28 proceeding northerly along Liberty St to I-690 eastbound, and proceeding westerly along I-690 to Bear St W ramp, and proceeding westerly along 29 said ramp to I-690 eastbound, and proceeding westerly along I-690 east-30 bound to Hiawatha Blvd W ramp, and proceeding easterly along said ramp 31 32 to Hiawatha Blvd W, and proceeding southerly along Hiawatha Blvd W to Conrail RR, and proceeding northerly along Conrail RR to the point of 33 34 beginning. .

51. Fifty-first district. The county of Cortland, county of Schoharie; and in the county of Cayuga, towns of Locke, Moravia, Niles, Owasco, Sempronius, Summerhill; and in the county of Chenango, towns of Columbus, Lincklaen, New Berlin, North Norwich, Otselic, Pharsalia, Pitcher, Plymouth, Sherburne, Smyrna; and in the county of Delaware, towns of Andes, Bovina, Davenport, Franklin, Harpersfield, Kortright, Meredith, Middletown, Roxbury, Sidney, Stamford; and in the county of Herkimer, city of Little Falls, towns of Columbia, Danube, Frankfort, German Flatts, Herkimer, Litchfield, Little Falls, Newport, Norway, Schuyler, Stark, Warren, Winfield, county of Otsego; and in the county of Tompkins; towns of Caroline, Danby, Dryden, Groton; and in the county of Ulster, towns of Hardenburgh, Olive, Rochester, Shandaken.

35

36

37 38

39

40

42 43

44

45 46

47

48

49 50

51 52

53

54

55

52. Fifty-second district. The county of Broome; and in the county of Chenango, city of Norwich, towns of Afton, Bainbridge, Coventry, German, Greene, Guilford, McDonough, Norwich, Oxford, Preston, Smithville; and in the county of Delaware, towns of Deposit, Hancock, county of Tioga.

53. Fifty-third district. The county of Madison; and in the county of Oneida the towns of Augusta, Kirkland; and in the county of Onondaga the towns of Cicero, Fabius, LaFayette, Pompey, Salina, Tully that part of the city of Syracuse bounded by a line described as follows: Beginning at the point of intersection of the De Witt/Salina town line and the De Witt town/Syracuse city line, and proceeding easterly, thence southerly



along the De Witt town/Syracuse city line to the Onondaga town/Syracuse 1 city line, and proceeding westerly along the Onondaga town/Syracuse city 2 line to the Geddes town/Syracuse city line, and proceeding northerly 3 along the Geddes town/Syracuse city line to Conrail RR, and proceeding 4 easterly along Conrail RR to Hiawatha Blvd W, and proceeding northerly 5 along Hiawatha Blvd W to Hiawatha Blvd W ramp, and proceeding westerly 6 along said ramp to I-690 eastbound, and proceeding easterly along I-690 7 eastbound to Bear St W ramp, and proceeding easterly along said ramp to 8 I-690 eastbound, and proceeding easterly along I-690 eastbound to Liber-9 ty St, and proceeding southerly along Liberty St to Edison St, and 10 proceeding easterly along Edison St to N Geddes St, and proceeding 11 southerly along N Geddes St to Edison St, and proceeding easterly along 12 Edison St to Sand St, and proceeding southerly along Sand St to W Belden 13 Ave, and proceeding easterly along W Belden Ave to Van Rensselaer St, 14 and proceeding northerly along Van Rensselaer St to I-690 eastbound, and 15 proceeding easterly along I-690 eastbound to I-690 westbound ramp and 16 proceeding southerly along said ramp to intersection of N West St northbound with W Genesee St, and proceeding westerly along W Genesee St to N 18 West St southbound, and proceeding southerly along N West St southbound 19 to S West St southbound, and proceeding southerly along S West St south-20 bound to W Fayette St, and proceeding easterly along W Fayette St to E 21 Fayette St, and proceeding easterly along E Fayette St to S Warren St, 22 and proceeding northerly along S Warren St to E Genesee St, and proceed-23 ing easterly along E Genesee St to Montgomery St, and proceeding north-24 erly along Montgomery St to Erie Blvd E, and proceeding easterly along 25 Erie Blvd E to N State St, and proceeding northerly along N State St to 26 N State St southbound, and proceeding northerly along N State St south-27 bound to I-690 eastbound, and proceeding easterly along I-690 eastbound 28 to N State St northbound, and proceeding northerly along N State St 29 northbound to James St. and proceeding easterly along James St to Teall 30 Ave, and proceeding northerly along Teall Ave to Gray Ave, and proceed-31 ing westerly along Gray Ave to Wheaton Rd, and proceeding northerly along Wheaton Rd to Grant Blvd, and proceeding westerly along Grant Blvd 33 to Pleasantview Ave, and proceeding northerly along Pleasantview Ave to 34 Bronx Ave, and proceeding easterly along Bronx Ave to Wainright Ave, and 35 proceeding northerly along Wainright Ave to Rivoli Ave, and proceeding 36 westerly along Rivoli Ave to Kenwick Dr, and proceeding southerly along 37 Kenwick Dr to Bender St, and proceeding westerly along Bender St to 38 Darlington Rd, and proceeding northerly along Darlington Rd to Huntley 39 St, and proceeding westerly along Huntley St to Harding St, and proceed-40 ing westerly along Harding St to Hillside St, and proceeding southerly along Hillside St to Wadsworth St, and proceeding easterly along Wads-42 worth St to Huntley St, and proceeding westerly along Huntley St to 43 Hillside St, and proceeding southerly along Hillside St to Butternut St, 44 and proceeding southerly along Butternut St to Grant Blvd, and proceed-45 ing westerly along Grant Blvd to Butternut St, and proceeding southerly 46 along Butternut St to Warham St, and proceeding westerly along Warham St 47 to Pond St, and proceeding southerly along Pond St to 1st North St, and 48 proceeding westerly along 1st North St to Danforth St, and proceeding 49 southerly along Danforth St to Carbon St, and proceeding westerly along Carbon St to Court St, and proceeding southerly along Court St to Park 51 St, and proceeding westerly along Park St to Turtle St, and proceeding 52 northerly along Turtle St to Carbon St, and proceeding westerly along 53 Carbon St to Hiawatha Blvd E, and proceeding northerly along Hiawatha 54 Blvd E to Tex Simone Dr, and proceeding westerly along Tex Simone Dr to 55 Conrail RR, and proceeding northerly along Conrail RR to the Salina



town/Syracuse city line, and proceeding easterly along the Salina town/Syracuse city line to the point of beginning.

1

2

54. Fifty-fourth district. The counties of Seneca, Wayne; and in the 3 4 county of Cayuga the towns of Aurelius, Conquest, Fleming, Genoa, Ledyard, Mentz, Montezuma, Scipio, Springport, Sterling, Throop, Venice, 5 Victory, that part of the city of Auburn bounded by a line described as 6 follows: Beginning at the point of intersection of W Genesee Street Rd 7 and the Aurelius town/Auburn city line, and proceeding easterly along W 8 Genesee Street Rd to Genesee St, and proceeding easterly along Genesee 9 St to Parker St, and proceeding southerly along Parker St to Fitch Ave, 10 and proceeding easterly along Fitch Ave to Bailey St, and proceeding 11 southerly along Bailey St to Bailey St extended, and proceeding souther-12 ly along Bailey St extended to Chapman Ave, and proceeding easterly 13 along Chapman Ave to South St, and proceeding southerly along South St 14 15 to Metcalf Dr, and proceeding easterly along Metcalf Dr to Kearney Ave, and proceeding northerly along Kearney Ave to Mattie St, and proceeding 16 northerly along Mattie St to Hamilton Ave, and proceeding westerly along 17 Hamilton Ave to Mary St, and proceeding northerly along Mary St to 18 Elizabeth St, and proceeding westerly along Elizabeth St to Steel St, 19 and proceeding northerly along Steel St to Logan St, and proceeding 20 easterly along Logan St to Osborne St, and proceeding southerly along 21 Osborne St to a point just west of its intersection with Elizabeth St, 22 and proceeding northeasterly across Owasco Outlet to the intersection of 23 Lizette St and Miller St, and proceeding northerly along Miller St to 24 Owasco St, and proceeding southerly along Owasco St to Walnut St, and 25 26 proceeding easterly along Walnut St to Gaylord St, and proceeding northerly along Gaylord St to E Genesee St westbound, and proceeding easterly 27 along E Genesee St westbound to N Hoopes Ave, and proceeding southerly 28 29 along N Hoopes Ave to S Hoopes Ave, and proceeding southerly along S Hoopes Ave to Walnut St, and proceeding westerly along Walnut St to S 30 31 Seward Ave, and proceeding southerly along S Seward Ave to the Owasco 32 town/Auburn city line, and proceeding generally southerly along the 33 Owasco town/Auburn city line to the Fleming town/Auburn city line, and proceeding generally westerly along the Fleming town/Auburn city line to 34 35 the Aurelius town/Auburn city line, and proceeding northerly along the Aurelius town/Auburn city line to the point of beginning; as well as 36 that part of the city of Auburn bounded by a line described as follows: 37 Beginning at the point of intersection of the Aurelius town/Auburn city 38 39 line and Canoga St, and proceeding easterly along Canoga St to the east-40 ern shoreline of Owasco Outlet, and proceeding southerly along said 41 shoreline to Wadsworth St extended, and proceeding easterly along Wads-42 worth St extended to Wadsworth St, and proceeding easterly along Wads-43 worth St to Canoga St, and proceeding northerly along Canoga St to Frazee St, and proceeding easterly along Frazee St to N Division Street Rd, and proceeding northerly along N Division Street Rd to Cottage St, 45 46 and proceeding easterly along Cottage St to State St, and proceeding northerly along State St to Olympia Ave, and proceeding westerly, thence 47 48 northerly along Olympia Ave to Olympia Ave extended, and proceeding northerly along Olympia Ave extended to the intersection with the Throop 49 50 town/Auburn city line, and proceeding generally westerly along the 51 Throop town/Auburn city line to the Aurelius town/Auburn city line, and 52 proceeding southerly along the Aurelius town/Auburn city line to the 53 point of beginning; and in the county of Monroe the town of Webster; and 54 in the county of Ontario the cities of Canandaigua, Geneva, the towns of 55 Canandaigua, Farmington, Geneva, Gorham, Hopewell, Manchester, Phelps, Seneca; and in the county of Tompkins the town of Lansing. 56



246 A. 9525 S. 6696

along Elmwood Ave to its intersection with the Genesee River centerline, 1 and proceeding northerly along said centerline to Ford St, and proceeding westerly along Ford St to Dr Samuel McCree Way, and proceeding 3 westerly along Dr Samuel McCree Way to Olean St, and proceeding southerly along Olean St to Frost Ave, and proceeding westerly along Frost Ave 5 to Seward St, and proceeding southerly along Seward St to Whittlesey St, 6 and proceeding westerly along Whittlesey St to Iceland Park, and 7 proceeding westerly along Iceland Park to Epworth St, and proceeding 8 northerly along Epworth St to Frost Ave, and proceeding westerly along 9 Frost Ave to Kenwood Ave, and proceeding northerly along Kenwood Ave to 10 Kirkland Rd, and proceeding westerly along Kirkland Rd to Wellington 11 Ave, and proceeding southerly along Wellington Ave to Frost Ave, and 12 proceeding westerly along Frost Ave to Warwick Ave, and proceeding northerly along Warwick Ave to Chili Ave, and proceeding westerly along 14 Chili Ave to Gardiner Ave, and proceeding northerly along Gardiner Ave 15 to Forbes St, and proceeding westerly along Forbes St to Depew St, and 16 proceeding northerly along Depew St to West Ave, and proceeding easterly 17 along West Ave to Buffalo Rd, and proceeding northerly along Buffalo Rd 18 to Conrail RR, and proceeding westerly along Conrail RR to eastern 19 shoreline of Erie Canal, and proceeding northerly along said shoreline 20 to Buffalo Rd, and proceeding westerly along Buffalo Rd to the Rochester 21 city/Gates town line, and proceeding northerly along the Rochester 22 city/Gates town line to the Rochester city/Greece town line, and 23 proceeding easterly, thence northerly along the Rochester city/Greece town line to the Rochester city line, and proceeding easterly along the 25 Rochester city line to the Irondequoit town/Rochester city line, and 26 proceeding southerly along the Irondequoit town/Rochester city line to 27 the point of beginning. 28

57. Fifty-seventh district. The counties of Allegany, Cattaraugus, Chautauqua; and in the county of Livingston the towns of Conesus, Livonia, Mount Morris, North Dansville, Nunda, Ossian, Sparta, Springwater.

29

30

31

32

33

34

35

36

37

38

40

42

44

45

46

47

48

49

50

51

52

53

55

58. Fifty-eighth district. The counties of Chemung, Schuyler, Steuben, Yates; and in the county of Tompkins the city of Ithaca, the towns of Enfield, Ithaca, Newfield, Ulysses.

59. Fifty-ninth district. The county of Wyoming; and in the county of Erie the towns of Alden, Aurora, Boston, Colden, Collins, Concord, Eden, Elma, Holland, Lancaster, Marilla, North Collins, Sardinia, Wales, West Seneca, and that portion of the Cattaraugus Reservation bounded by a line described as follows: Beginning at the point of intersection of Creek Rd and Four Mile Level Rd, and proceeding southerly along Four Mile Level Rd to the Cattaraugus reservation/Collins town line, and proceeding southerly along the Cattaraugus reservation/Collins town line to the Cattaraugus/Erie county line, and proceeding westerly along the Cattaraugus/Erie county line to the Cattaraugus reservation/Collins town line, and proceeding easterly along the Cattaraugus reservation/Collins town line to Bush Rd, and proceeding northerly along Bush Rd to Creek Rd, and proceeding northerly along Creek Rd to the point of beginning; and in the county of Livingston the towns of Avon, Caledonia, Geneseo, Groveland, Leicester, Lima, Portage, West Sparta, York; and in the county of Monroe the towns of Henrietta, Wheatland.

60. Sixtieth district. In the county of Erie the city of Tonawanda, the towns of Brant, Evans, Grand Island, Hamburg, Orchard Park, Tonawanda, that part of the city of Buffalo bounded by a line described as follows: Beginning at the point of intersection of the New York State line and the Buffalo city line, and proceeding northerly along the New York State line to the Tonawanda town/Buffalo city line, and proceeding



easterly along the Tonawanda town/Buffalo\_city\_line\_to NFTA, and 1 proceeding southerly along NFTA to the northern spur of Erie-Lackawanna RR, and proceeding westerly along said railroad to Starin Ave, and proceeding southerly along Starin Ave to Hertel Ave, and proceeding 4 easterly along Hertel Ave to Main St, and proceeding southerly along Main St to W Ferry St, and proceeding westerly along W Ferry St to Main 6 St, and proceeding southerly along Main St to Bryant St, and proceeding 7 westerly along Bryant St to Delaware Ave, and proceeding northerly along 8 9 Delaware Ave to Highland Ave, and proceeding westerly along Highland Ave to Richmond Ave, and proceeding northerly along Richmond Ave to Ferry 10 Cir, and proceeding northerly along Ferry Cir to W Ferry St, and 11 proceeding easterly along W Ferry St to Richmond Ave, and proceeding 12 13 northerly along Richmond Ave to Colonial Cir, and proceeding northwesterly, thence northeasterly along Colonial Cir to Richmond Ave, and 14 proceeding northerly along Richmond Ave to Bird Ave, and proceeding 15 westerly along Bird Ave to Baynes St, and proceeding northerly along 16 Baynes St to Forest Ave, and proceeding westerly along Forest Ave to 17 Grant St, and proceeding southerly along Grant St to Pooley Pl, and 18 proceeding westerly along Pooley Pl to Cordage Aly, and proceeding 19 southerly along Cordage Aly to Bird Ave, and proceeding easterly along 20 Bird Ave to Grant St, and proceeding southerly along Grant St to Garner 21 Ave, and proceeding westerly along Garner Ave to Herkimer St, and 22 proceeding southerly along Herkimer St to Lafayette Ave, and proceeding 23 24 easterly along Lafayette Ave to Congress St, and proceeding southerly along Congress St to Auburn Ave, and proceeding westerly along Auburn 25 Ave to Herkimer St, and proceeding southerly along Herkimer St to Albany 26 St, and proceeding easterly along Albany St to Hampshire St, and 27 proceeding easterly along Hampshire St to 14th St, and proceeding south-28 erly along 14th St to Connecticut St, and proceeding westerly along 29 30 Connecticut St to Plymouth Ave, and proceeding southerly along Plymouth Ave to York St, and proceeding westerly along York St to Porter Ave, and 31 32 proceeding westerly along Porter Ave to Penn Central RR, and proceeding southerly along Penn Central RR to Erie St, and proceeding easterly 33 34 along Erie St to I-190, and proceeding southerly along I-190 to Washing-35 ton St, and proceeding southerly along Washington St to Perry St extended and proceeding westerly along Perry St extended to Main St, and 36 37 proceeding southerly along Main St to S Park Ave, and proceeding south-38 erly along S Park Ave to Michigan Ave, and proceeding southerly along 39 Michigan Ave to Ohio St, and proceeding easterly along Ohio St to Moore 40 St, and proceeding southerly along Moore St to Ohio St, and proceeding 41 southerly along Ohio St to South St, and proceeding easterly along South 42 St to St Clair St, and proceeding westerly along St Clair St to Ohio St, 43 and proceeding southerly along Ohio St to CSX RR, and proceeding south-44 erly along CSX RR to western branch of CSX RR, and proceeding westerly 45 along said railroad to Father Baker Mem Hwy, and proceeding southerly 46 along Father Baker Mem Hwy to the Lackawanna/Buffalo city line, and proceeding westerly along the Lackawanna/Buffalo city line to the 47 Buffalo city line, and proceeding westerly along Buffalo city line to 48 49 the point of beginning; and in the county of Erie that part of the city 50 of Lackawanna bounded by a line described as follows: Beginning at the point of intersection of the Lackawanna city line and the Hamburg 51 52 town/Lackawanna city\_line, and proceeding northerly along the Lackawanna 53 city line to the Buffalo/Lackawanna city line, and proceeding easterly 54 along the Buffalo/Lackawanna city line to Hamburg Tpke, and proceeding 55 southerly along Hamburg Tpke to the easternmost branch of South Buffalo Rlwy extended, and proceeding southerly along said extension to the 56



28

29

30

31

32

33

34

35

36

37

38

39

40

41

42

45

46

47

48

49

easternmost branch of South Buffalo Rlwy, and proceeding southerly along said railroad to Kane St extended, and proceeding easterly along Kane St 2 extended to Hamburg Tpke, and proceeding southerly along Hamburg Tpke to Smokes Crk, and proceeding westerly along Smokes Crk to the easternmost branch of South Buffalo Rlwy, and proceeding southerly along said rail-5 road to junction with the second branch of South Buffalo Rlwy west of 6 Hamburg Tpke, and proceeding southerly along said railroad to the 7 Hamburg town/Lackawanna city line, and proceeding westerly along the Hamburg town/Lackawanna city line to the point of beginning; and in the 9 county of Erie that part of the Cattaraugus Reservation bounded by a 10 line described as follows: Beginning at the point of intersection of the 11 Chautauqua/Erie county line and New York State line, and proceeding 12 northerly along New York State line to Brant towh/Cattaraugus reserva-13 tion line, and proceeding easterly along Brant town/Cattaraugus reserva-14 tion line to the North Collins town/Cattaraugus reservation line, and 15 proceeding southerly along the North Collins town/Cattaraugus reservation line to the Collins town/Cattaraugus reservation line, and proceed-17 ing southerly along the Collins town/Cattaraugus reservation line to 18 Four Mile Level Rd, and proceeding northerly along Four Mile Level Rd to 19 Creek Rd, and proceeding southerly along Creek Rd to Bush Rd, and 20 proceeding southerly along Bush Rd to the Collins town/Cattaraugus 21 reservation line, and proceeding westerly along the Collins 22 town/Cattaraugus reservation line to the Cattaraugus/Erie county line, 23 and proceeding northerly along the Cattaraugus/Erie county line to the 24 Chautauqua/Erie county line, and proceeding westerly along the 25 Chautauqua/Erie county line to the point of beginning. 26 27

61. Sixty-first district. The county of Genesee; and in the county of Erie the towns of Amherst, Clarence, Newstead; and in the county of Monroe the towns of Chili, Riga, that part of the city of Rochester bounded by a line described as follows: Beginning at the point of intersection of Buffalo Rd and the Gates town/Rochester city line, and proceeding easterly along Buffalo Rd to eastern shoreline of Erie Canal, and proceeding southerly along said shoreline to Conrail RR, and proceeding easterly along Conrail RR to Buffalo Rd, and proceeding southerly along Buffalo Rd to West Ave, and proceeding westerly along West Ave to Depew St, and proceeding southerly along Depew St to Forbes St, and proceeding easterly along Forbes St to Gardiner Ave, and proceeding southerly along Gardiner Ave to Chili Ave, and proceeding easterly along Chili Ave to Warwick Ave, and proceeding southerly along Warwick Ave to Frost Ave, and proceeding easterly along Frost Ave to Wellington Ave, and proceeding northerly along Wellington Ave to Kirkland Rd, and proceeding easterly along Kirkland Rd to Kenwood Ave, and proceeding southerly along Kenwood Ave to Frost Ave, and proceeding 43 easterly along Frost Ave to Epworth St, and proceeding southerly along 44 Epworth St to Iceland Park, and proceeding easterly along Iceland Park to Whittlesey St, and proceeding easterly along Whittlesey St to Seward St, and proceeding northerly along Seward St to Frost Ave, and proceeding easterly along Frost Ave to Olean St, and proceeding northerly along Olean St to Dr Samuel McCree Way, and proceeding easterly along Dr Samuel McCree Way to Ford St, and proceeding southerly along Ford St to its 50 intersection with the Genesee River centerline, and proceeding southerly 51 along said centerline to Elmwood Ave, and proceeding easterly along 52 Elmwood Ave to Intercampus Rd, and proceeding northerly along Intercam-53 pus . Rd to Wilson Blvd, and proceeding easterly, thence northerly along 54 Wilson Blvd to Genesee Rivertrail, and proceeding northerly along Gene-55 see Rivertrail to I-490, and proceeding easterly along I-490 to Q ramp,



and proceeding southerly along Q ramp to South Ave, and proceeding southerly along South Ave to Byron St, and proceeding easterly along Byron St to Clinton Ave S, and proceeding southerly along Clinton Ave S 3 to Comfort St, and proceeding westerly along Comfort St to South Ave, and proceeding southerly along South Ave to Hamilton St, and proceeding 5 westerly along Hamilton St to Ashland St extended, and proceeding south-6 erly along Ashland St extended to Ashland St, and proceeding southerly 7 along Ashland St to Gregory St, and proceeding easterly along Gregory St to a point midway between Ashland St and Marjorie Ct, and proceeding 9 southeasterly to intersection with Marjorie Ct, and proceeding southerly 10 along Marjorie Ct to Sanford St, and proceeding easterly along Sanford 11 St to Rhona Pl, and proceeding southerly along Rhona Pl to Rhona Pl 12 extended, and proceeding southerly along Rhona Pl extended to Cypress 13 St, and proceeding westerly along Cypress St to Poplar St, and proceed-14 ing southerly along Poplar St to Manor Pkwy, and proceeding easterly 15 along Manor Pkwy to South Ave, and proceeding southerly along South Ave 16 to Rockingham St, and proceeding easterly along Rockingham St to Mount 17 18 Vernon Ave, and proceeding northerly along Mount Vernon Ave to Crawford St, and proceeding easterly along Crawford St to Meigs St, and proceed-19 ing southerly along Meigs St to Rockingham St, and proceeding easterly 20 along Rockingham St to Goodman St S, and proceeding southerly along 21 Goodman St S to Highland Ave, and proceeding easterly along Highland Ave 22 to the Brighton town/Rochester city line, and proceeding southerly, 23 thence westerly, thence southerly, thence westerly, thence southerly, 24 thence westerly, thence northerly along the Brighton town/Rochester city 25 line to the Chili town/Rochester city line, and proceeding northerly, 26 thence southerly, thence westerly, thence northerly along the Chili 27 town/Rochester city line to the Gates town/Rochester city line, and 28 proceeding northerly, thence easterly, thence southerly, thence norther-29 ly along the Gates town/Rochester city line to the point of beginning; 30 as well as the property of the Rochester International Airport. 31 32

62. Sixty-second district. The counties of Niagara, Orleans; and in the county of Monroe the towns of Ogden, Sweden.

33

34

35

36

37 38

39

40

41

42

43 44

45

46 47

48 49

50

51 52

53

54

55

56

63. Sixty-third district. In the county of Erie the town of Cheektowaga, that part of the city of Buffalo bounded by a line described as follows: Beginning at the point of intersection of Porter Ave and Penn Central RR, and proceeding easterly along Porter Ave to York St, and proceeding easterly along York St to Plymouth Ave, and proceeding northerly along Plymouth Ave to Connecticut St, and proceeding easterly along Connecticut St to 14th St, and proceeding northerly along 14th St to Hampshire St, and proceeding westerly along Hampshire St to Albany St, and proceeding westerly along Albany St to Herkimer St, and proceeding northerly along Herkimer St to Auburn Ave, and proceeding easterly along Auburn Ave to Congress St, and proceeding northerly along Congress St to Lafayette Ave, and proceeding westerly along Lafayette Ave to Herkimer St, and proceeding northerly along Herkimer St to Garner Ave, and proceeding easterly along Garner Ave to Grant St, and proceeding northerly along Grant St to Bird Ave, and proceeding westerly along Bird Ave to Cordage Aly, and proceeding northerly along Cordage Aly to Pooley Pl, and proceeding easterly along Pooley Pl to Grant St, and proceeding northerly along Grant St to Forest Ave, and proceeding easterly along Forest Ave to Baynes St, and proceeding southerly along Baynes St to Bird Ave, and proceeding easterly along Bird Ave to Richmond Ave, and proceeding southerly along Richmond Ave to Colonial Cir, and proceeding southwesterly, thence southeasterly along Colonial Cir to Richmond Ave, and proceeding southerly along Richmond Ave to W Ferry St, and proceed-

55

ing westerly along W Ferry St to Ferry Cir, and proceeding southerly along Ferry Cir to Richmond Ave, and proceeding southerly along Richmond Ave to Highland Ave, and proceeding easterly along Highland Ave to Delaware Ave, and proceeding southerly along Delaware Ave to Bryant St, and proceeding easterly along Bryant St to Main St, and proceeding northerly 5 along Main St to W Ferry St, and proceeding easterly along W Ferry St to 6 Main St, and proceeding northerly along Main St to Hertel Ave, and 7 proceeding westerly along Hertel Ave to Starin Ave, and proceeding 8 northerly along Starin Ave to the northern spur of Erie-Lackawanna RR, 9 and proceeding easterly along said railroad to NFTA, and proceeding 10 northerly along NFTA to the Tonawanda town/Buffalo city line, and 11 proceeding easterly along the Tonawanda town/Buffalo city line to the 12 Amherst town/Buffalo city line, and proceeding easterly along the 13 Amherst town/Buffalo city line to the Cheektowaga town/Buffalo city 14 line, and proceeding southerly along the Cheektowaga town/Buffalo city 15 line to the West Seneca town/Buffalo city line, and proceeding southerly 16 along the West Seneca town/Buffalo city line to the Buffalo/Lackawanna 17 city line, and proceeding westerly along the Buffalo/Lackawanna city 18 line to Father Baker Mem Hwy, and proceeding northerly along Father 19 Baker Mem Hwy to CSX RR, and proceeding easterly along CSX RR to western 20 branch CSX RR, and proceeding northerly along said railroad to Ohio St, 21 and proceeding northerly along Ohio St to St Clair St, and proceeding 22 easterly along St Clair St to South St, and proceeding westerly along 23 South St to Ohio St, and proceeding northerly along Ohio St to Moore St, 24 and proceeding northerly along Moore St to Ohio St, and proceeding 25 westerly along Ohio St to Michigan Ave, and proceeding northerly along Michigan Ave to S Park Ave, and proceeding westerly along S Park Ave to 27 Main St, and proceeding northerly along Main St to Perry St extended, 28 and proceeding easterly along Perry St extended to Washington St, and 29 proceeding northerly along Washington St to I-190, and proceeding 30 westerly along I-190 to Erie St, and proceeding westerly along Erie St 31 to Penn Central RR, and proceeding northerly along Penn Central RR to 32 the point of beginning; and in the county of Erie that part of the city 33 of Lackawanna bounded by a line described as follows: Beginning at the 34 point of intersection of the Buffalo/Lackawanna city line and the West 35 Seneca town/Lackawanna city line, and proceeding southerly along the 36 West Seneca town/Lackawanna city line to the Orchard Park 37 town/Lackawanna city line, and proceeding westerly along the Orchard 38 Park town/Lackawanna city line to the Hamburg town/Lackawanna city line, 39 and proceeding westerly along the Hamburg town/Lackawanna city line to 40 the second branch of South Buffalo Rlwy west of Hamburg Tpke, and 42 proceeding northerly along said railroad to Smokes Creek, and proceeding easterly along Smokes Creek to Hamburg Tpke, and proceeding northerly 43 along Hamburg Tpke to Kane St extended, and proceeding westerly along 44 Kane St extended to the easternmost branch of South Buffalo Rlwy, and 45 proceeding northerly along said railroad to the easternmost branch of 46 South Buffalo Rlwy extended, and proceeding northerly along said exten-47 sion to Hamburg Tpke, and proceeding northerly along Hamburg Tpke to the 48 Buffalo/Lackawanna city line, and proceeding easterly along the 49 Buffalo/Lackawanna city line to the point of beginning. 50 § 125. Separability of senate districts. Each senate district created 51 by this title shall be deemed a separate district for the purpose of apportionment of the entire state into senate districts. If one or more 53 senate districts created by this title are judicially found to be inval-54 id or unenforceable for any reason, including but not limited to non-



compliance with decisions and mandates of a court of competent jurisdic-

tion, only the defective district or districts and those immediately adjacent or contiguous thereto shall be reapportioned. All other districts shall be deemed to be properly created.

## TITLE III MISCELLANEOUS

Section 126. Application.

.9

 127. Construction.

128. Saving clause.

§ 126. Application. For the purpose of filling vacancies occurring other than by the expiration of term in the offices of members of the senate and assembly elected at the general election in two thousand ten, or at a special election held to fill a vacancy in the office of a member elected at said general election, the senate and assembly districts of this state, as existing immediately before the effective date of this article, shall continue to be respectively, the senate districts and the assembly districts of the state.

§ 127. Construction. a. This article shall be liberally construed to effectuate the purposes thereof and to apportion and district this state in compliance with the requirements of law.

- b. It is intended that this article and the districts described therein completely encompass all the area within the state. It is further intended that the apportionment and districting provided for in this article result in the creation of districts which are substantially equal in population and contain all inhabitants in this state, based on the Federal Census of two thousand ten, as adjusted pursuant to the provisions of part XX of chapter fifty-seven of the laws of two thousand ten. It is also intended that no district shall include any of the area included within the description of any other district.
- c. The apportionment of assembly districts and senate districts shall be deemed to be separate from each other. The invalidity of the districts contained in one title of this article shall not affect or require the redistricting provided by the other title of this article when the provisions of such other title have been found to be valid by a court of competent jurisdiction.
- § 128. Saving clause. a. If the districts described in this article do not carry out the purposes thereof, because of unintentional omission; duplications; overlapping areas; erroneous nomenclature; lack of adequate maps or descriptions of political subdivisions, wards, or other divisions thereof, or of their boundary line; street closings, changes in names of streets, or other changes of public places; alteration of the boundary or courses of waters or waterways, filling in or lands under water, accretion or other changes in shorelines; or alteration of courses, rights of way, or lines of public utilities or other conditions, then the state board of elections, at the request of any person aggrieved thereby, or any candidate affected thereby shall, by order, correct such omissions, overlaps, erroneous nomenclature, or other defects in the description of districts so as to accomplish the purposes and objectives of this article.
- b. In promulgating such orders, the state board of elections, in addition to achieving equality in the population of districts and insuring that all areas of the state are completely and accurately encompassed in such districts, shall be guided by the following standards:
- (1) Gaps in the description of any district shall be completed in a manner, which results in a total description of that district consonant with the description of adjacent districts and in complete contiguity of districts.



4

5

6

7

8

9

10

12

13

14

16

17

18

19

20

21

22

23

24

25

26

27

28

29

30

31

32

33

34

35

36

37

38

39

40

41

42

43

45

47

49

50

53

54

- (2) Areas of the state included within the descriptions of more than 1 one district shall be allocated to the district having the lowest population. 3
  - (3) Areas of the state not included within the descriptions of any district shall be allocated to the adjacent district having the lowest population.
    - (4) In the event that the area subject to corrected description or allocation as provided in paragraph one, two or three of this subdivision is of such size or contains such population that its inclusion as a unit in any district would result in substantial disparity in the size, shape or population of such district, then the state board of elections may allocate portions of such area to two or more districts.
    - (5) In any allocation of area or correction of descriptions made pursuant to this section, the state board of elections shall, consistent with the foregoing standards, preserve the contiguity and compactness of districts and avoid the unnecessary division of political subdivisions.
    - c. Copies of such orders shall be filed by the state board of elections in its own office and in the office of the affected boards of election. A copy of each such order shall also be filed by the state board with the legislative bill drafting commission to facilitate it in performing its functions under section seventy-b of the public officers law. In addition, a copy of such order shall be served upon the person or candidate, if any, who instituted the application for such an order. The state board of elections may adopt reasonable rules regulating the procedure for applications for orders under this section in the manner of serving and filing any notice or copy of orders relating thereto.
    - d. Upon the filing of such an order, the description of any affected district shall be deemed to have been corrected in the manner provided in such order to the full extent as if such correction had been contained in the original description set forth in this article.
    - e. In furtherance of effectuating the provisions of subdivision d of this section, the legislative bill drafting commission, upon receipt from the state board of elections of an order promulgated pursuant to subdivision b of this section, and upon the approval of the temporary president of the senate and the speaker of the assembly, shall cause the description of a senate district or assembly district altered pursuant to any such order to be revised accordingly within its data base of the laws of the state of New York so that such altered district may be contained in a publication of the state law and be certified to as a correct transcript of the text of law relating thereto such district in the manner authorized by section seventy-b of the public officers law.
- 2. In order to provide for an orderly election of members of the legislature and in recognition of the constitutional mandate that legislative districts shall be created by law subject to judicial review under such reasonable regulations as the legislature may prescribe, it is hereby determined and declared that no order of the court invalidating this act or part thereof shall be entered in a manner which will deprive the legislature of an opportunity to discharge its constitutional mandate. In any proceeding for judicial review of the provisions of this act, the determination of the court shall be embodied in a tentative order which shall become final thirty days after service of 52 copies thereof upon the parties unless the court shall, in the interval, on application of any party, resettle its order.
  - § 2-a. (a) The speaker of the assembly is hereby designated as the appropriate official of the submitting authority, who is responsible for obtaining preclearance of the revised assembly districts set forth in



section 121 of the state law, as added by section one of this act, in compliance with the provisions of 42 U.S.C. § 1973c.

3

7

9

10

16

17

18

23

- (b) The temporary president of the senate is hereby designated as the 4 appropriate official of the submitting authority, who is responsible for 5 obtaining preclearance of the revised senate districts set forth in section 124 of the state law, as added by section one of this act, in compliance with the provisions of 42 U.S.C. § 1973c.
  - § 3. If any clause, sentence, paragraph, section or part of this act shall be adjudged by any court of competent jurisdiction to be invalid, such judgment shall not affect, impair or invalidate the remainder thereof, but shall be confined in its operation to the clause, sentence, paragraph, section or part thereof directly involved in the controversy in which such judgment shall have been rendered.
  - § 4. Section 126 of the state law is REPEALED and a new section 126 is added to read as follows:
- § 126. Application. For the purpose of filling vacancies occurring other than by the expiration of term in the offices of members of the senate and assembly elected at the general election in two thousand twelve, the senate and assembly districts of this state, as described and set out in a chapter of the laws of two thousand twelve as added by 21 senate bill number 6696 or assembly bill number 9525, shall continue to 22 be respectively, the senate districts and the assembly districts of the
- § 5. This act shall take effect immediately, provided that the 24 provisions of section four of this act shall take effect January 1, 25

APPROVED

MAR 15 2012

\*: 3

× ...

Assembly Bill No. 9525

## STATE OF NEW YORK

In Assembly.	MAR 14 2012
	ly passed, a majority of all the members elected to the avor thereof, three-fifths being present.
	By order of the Assembly  A Bull  Specier
39	ACTING
A.	2012 CHAPTER NO
18	Senate Bill No.
	STATE OF NEW YORK
In Senate.	MAR 1.4 2012
	lly passed, a majority of all the Senators elected voting in

By order of the Senate

resident

			8		e 35	
	£				5	
				2.		
T3		¥				